HB417 ENROLLED



- 1 HB417
- 2 WKVS555-2
- 3 By Representative Stubbs (N & P)
- 4 RFD: Local Legislation
- 5 First Read: 06-Mar-25



- 1 Enrolled, An Act,
- 2 Relating to Elmore County, to alter, rearrange, and
- 3 extend the boundary lines and corporate limits of the City of
- 4 Eclectic in Elmore County.
- 5 BE IT ENACTED BY THE LEGISLATURE OF ALABAMA:
- 6 Section 1. The boundary lines and corporate limits of
- 7 the City of Eclectic in Elmore County are altered, rearranged,
- 8 and extended to include within the corporate limits of the
- 9 municipality, in addition to the lands now included, all of
- 10 the following territory:
- 11 11-01-11-1-001-006.00 (2020/2989)
- 12 SE 1/4 of the NE 1/4, Sec. 11 T.19, R.20 containing
- forty acres and all that property lying West of the Public
- 14 Road in the SW 1/4 of the NW 1/4 of Sec. 12, T.19, R.20
- 15 containing 6 acres more or less. Also four acres in the SW
- 16 corner of the NW 1/4 of the NW 1/4 Sec. 12, T.19, R.20.
- 17 Beginning at the SW corner of the NW 1/4 of the NW 1/4 running
- 18 North one hundred fifty yards, thence East one hundred yards
- 19 to the Public Road, thence along said road to the South line
- 20 of the said described land (40 A.) thence West to the Starting
- 21 point containing in all 50 acres more or less.
- Being and intended to be the same property as shown as
- 23 Elmore County ad valorem tax parcel 11-01-12-2-001-006.000
- 24 11-05-15-1-001-002.00 (2004/19846)
- Lots Number 5, 6, 7, 8, 9, 10, 11, 12, 13, 14, 15, 16,
- 26 17, 18, 19 and 20 in Block 2. Lots Number 1, 2 and 3 in Block
- 27 3.
- Lot Number 1 in Block 4.



- Lots Number 1, 2, 3, 4, 6, 7, 8, 9, 10, 11, 12, 14, and 29 30 15 in Block 6 31 All of the hereinabove described Lots being according 32 to Pickett's survey of the Town of Eclectic dated July 31, 33 1912 as recorded in the Office of the Judge of Probate of 34 Elmore County, Alabama. 11-01-11-1-001-007.000 & 11-01-11-2-001-005.000 & 35 36 11-01-11-2-001-004.000 & 11-01-11-2-001-005.001 - (2002/67905)37 Parcel #7: The real property situated, lying and being 38 in Elmore County, Alabama, and described as follows: All that portion of the NW 1/4 of the NW 1/4 of Section 11, Township 19 39 40 North, Range 20 East lying west of Thomason Road less and 41 except the following parcel: Beginning in the center of the 42 Thomason Road where the North line which runs East and West of 43 the Northwest Quarter of the Northwest Quarter of Section 11, 44 Township 19 North, Range 20 East intersects said center of 45 said road, thence southerly along the center of said road 70 46 yards, thence West 140 yards, thence North 70 yards to the 47 North line of said forty, thence East to starting point. 48 Containing two acres, more or less (above description taken 49 from Deed Book 193 at Page 385 as recorded in the office of 50 the Judge of Probate, Elmore County, Alabama). 51 AND The SW 1/4 of the NW 1/4 of Section 11, Township 52 19 North, Range 20 East, less and except the following parcel: 53 One lot beginning at the intersection of Thomason Road and the North line of the NW 1/4 of Section 11, Township 19 North, 54 Range 20 East; thence S 18°17' E 379'; thence S 15°47' E 55
 - 409.2'; thence S 23°04' E 312.5'; thence S 35° -54' E 267.2';

56



- thence S 36°-37' W 20' to an iron stake being the point of 57 beginning of said lot; thence S 38°42' E 77.3' to an Iron 58 stake; thence S 64°37' W 313.8' to an iron stake; thence N 59 60 16°46' W 75.00' to an iron stake; thence N 64°37' E 284.6' to the point of beginning. Containing 0.5 acres, more or less 61 62 (above description taken from Deed Book 84 at page 422 as 63 recorded in the Office of the Judge of Probate, Elmore County, 64 Alabama). 65 AND The North 1/2 of the NE 1/4 of the SW 1/4, less and except Rights-of-Ways for county roads, all in Section 11, 66 67 Township 19 North, Range 20 East, Elmore County, Alabama. ALL containing 83 acres, more or less. 68 69 Parcel #8: The real property situated, lying and being 70 in Elmore County, Alabama, and described as follows: That 71 portion of the North 1/2 of the SE 1/4 of the SW 1/4 of 72 Section 11, Township 19 North, Range 20 East, lying East of 73 Central Avenue, less and except the following: A lot or parcel 74 situated in the Southeast Quarter of the Southwest Quarter of 75 Section 11, Township 19, Range 20, in the Town of Eclectic, 76 Alabama, and particularly described as commence at a point 30 77 feet East of the Northeast Corner of a lot and run North along
- 78 the East right-of-way line of a street 160 feet to the point
- of beginning. From said point of beginning continue North
- along said street 100 feet, thence East 168 feet, thence South
- 81 100 feet, thence West 168 feet to the point of beginning
- 82 (above description taken from Deed Book 163 at Page 21 as
- 83 recorded in the office of the Judge of Probate, Elmore,
- 84 Alabama).



85 AND ALSO less and except: Begin on the East 86 Rights-of-Way of Central Avenue, 179' south of the 87 intersection of the South line of the North 1/2 of the SW 1/4 88 of Section 11, Township 19 North, Range 20 East; thence East 168', more or less; thence South 175', more or less; thence 89 90 West 168', more or less, to the East Rights-of-Way of Central 91 Avenue; thence North along said Rights-of-Way 175', more or 92 less, to the point of beginning. Containing 0.67 acres, more 93 or less. AND ALSO less and except: Commence at the intersection 94 95 of the South boundary line of the Northeast Quarter of the Southwest Quarter of Section 11, Township 19 North, Range 20 96 97 East, with the East right-of-way line of Central Avenue in the 98 Town of Eclectic, and run thence South along the East 99 right-of-way line of said Central Avenue a distance of 354 feet to the point of beginning of the parcel of land to be 100 101 described. FROM SAID POINT OF BEGINNING, run thence East a 102 distance of 168 feet; thence South 96 feet; thence West 168 103 feet to the East right-of-way line of said Central Avenue; 104 thence North along the East right-of-way of said Central 105 Avenue a distance of 96 feet to the point of beginning. 106 AND ALSO less and except: Begin at an iron pin located 107 at the Northwest Corner of a Six (6) acre lot being in the 108 Southeast Corner of the Southeast Quarter of the Southwest 109 Quarter of Section 11, Township 19, Range 20 (tie as taken from deed); thence West 414.30 feet to an iron pin located on 110 the East rights-of-way County Highway #69; thence along said 111

rights-of-way North 02°06'10" East 104.40 feet to an iron pin;

112



- thence leaving said rights-of-way South 89°58'40" East 419.16
- feet to an iron pin; thence South 04°46'11" Wet 104.53 feet to
- the point of beginning. Containing 1.00 acre, more or less.
- 116 Lying in and being a part of the Southwest Quarter of Section
- 117 11, Township 19 North, Range 20 East, Elmore County, Alabama
- 118 (above description taken from Roll 58 Frame 898 as recorded in
- 119 the office of the Judge of Probate, Elmore County, Alabama).
- 120 Containing 17.8 acres, more or less.
- 121 Property Tax Identification Numbers for parcels:
- 122 11-6-14-2-02-19; 11-6-14-2-02- 42; 11-6-14-2-1-14;
- 123 11-01-02-0-000-007.000; 11-01-11-1-000-007.000; 11-01-
- 124 11-1-000-007.700; 11-01-2-0-000-009; 11-01-11-2-000-004-000;
- 125 11-01-11-3-000-001; 11-01-11-3-000-026.000;
- 126 11-05-22-4-000-005.000; 11-08-27-0-000- 001.000;
- 127 11-01-11-2-000-005.000; 11-01-11-2-000-005.001;
- 128 11-01-11-2-000- 005.700
- 129 11-02-03-1001-003.000 (2023/59015)
- 130 A PORTION OF PARCEL NO. 3 OF THE PROPERTY PLAT AS
- 131 RECORDED IN THE OFFICE OF THE JUDGE OF PROBATE OF ELMORE
- 132 COUNTY ALABAMA IN PLAT BOOK 14, PAGE 34 AND BEING MORE
- 133 PARTICULARLY DESCRIBED AS FOLLOWS:
- 134 BEGIN AT A 1/2" CAPPED REBAR FOUND AT THE SE CORNER OF
- 135 SAID PARCEL NO. 3; THENCE RUN N38°47'00"W, A DISTANCE OF
- 136 180.49 FEET TO A 1/2" CAPPED REBAR FOUND (BURKE); THENCE RUN
- 137 N43°24'23"E, A DISTANCE OF 206.64 FEET TO A 1/2" OPEN TOP PIPE
- 138 FOUND; THENCE RUN S04°21'42"W, A DISTANCE OF 74.58 FEET TO A
- 139 1/2" OPEN TOP PIPE FOUND; THENCE RUN S11°42'36"W, A DISTANCE
- 140 OF 35.75 FEET TO A 1/2" CAPPED REBAR FOUND (BURKE); THENCE RUN



- 141 S06°13'06"W, A DISTANCE OF 148.25 FEET TO A 1/2" CAPPED REBAR
- 142 FOUND (BURKE); THENCE RUN S00°04'19"E, A DISTANCE OF 34.07
- 143 FEET TO THE POINT OF BEGINNING.
- 144 THE ABOVE DESCRIBED PROPERTY LIES IN THE SW 1/4 OF THE
- 145 NE 1/4 OF SECTION 3, T19N, R20E, ELMORE COUNTY, ALABAMA AND
- 146 CONTAINS 0.41 ACRES, MORE OR LESS.
- 147 ACCORDING TO SURVEY DATED APRIL 1374, 2023.
- 148 11-01-12-3-001-002.000 (R113/F501)
- 149 From the Southwest Corner of the Northwest quarter of
- 150 the Southwest quarter, run East two hundred sixty-eight feet
- 151 (268) to the center line of the Eclectic and Alexander City
- 152 public road; thence run along the outer line of said road to
- the North side of the Northwest quarter of the Southwest
- 154 quarter to a corner in the center of said road; thence run
- 155 East one thousand and thirteen feet (1013) to a corner, then
- 156 run South to the South side of the Northwest quarter of the
- 157 Southwest quarter to a corner, then run West eight hundred and
- 158 forty-three feet to the beginning corner in the center of the
- 159 above named road.
- 160 Containing twenty-four and one-half acres (24-5) more
- or less, in the Northwest quarter of the Southwest quarter of
- 162 Section (12), Township (19) North, Range (20) East.
- 163 **11-05-15-4-001-027.002 (2008/18521)**
- 164 COMMENCE AT A 1/2" REBAR (BURKE) PURPORTED TO BE THE SE
- 165 CORNER OF THE SW 1/4 OF THE SE 1/4 OF SECTION 15, TI9N, R20E,
- 166 ELMORE COUNTY, ALABAMA; THENCE NORTH 03 DEG 03 MIN 26 SEC WEST
- 167 A DISTANCE OF 502.57 FEET TO A POINT; THENCE SOUTH 84 DEG 09
- 168 MIN 27 SEC WEST A DISTANCE OF 445.56 FEET TO A BUMPER JACK AT



169 A FENCE CORNER AND THE POINT OF BEGINNING; THENCE SOUTH 77 DEG 170 30 MIN 00 SEC EAST A DISTANCE OF 124.02 FEET TO A 1/2" REBAR 171 (S.D. MARTIN, 11726); THENCE CONTINUE SOUTH 77 DEG 30 MIN 00 172 SEC EAST A DISTANCE OF 9.20 FEET TO A POINT IN THE CENTER OF A 173 DRAIN; THENCE ALONG THE CENTER OF SAID DRAIN THE FOLLOWING (5) 174 CHORDS: (1) SOUTH 14 DEG 45 MIN 16 SEC EAST, 50.83 FEET; (2) 175 SOUTH 19 DEG 59 MIN 27 SEC WEST, 67.40 FEET; (3) SOUTH 27 DEG 176 39 MIN 56 SEC EAST, 108.43 FEET; (4) SOUTH 19 DEG 22 MIN 09 177 SEC EAST, 87.37 FEET; (5) SOUTH 46 DEG 56 MIN 55 SEC EAST, 111.28 FEET TO THE INTERSECTION OF THE CENTER OF A DRAIN AND 178 179 THE CENTER OF A BRANCH; THENCE ALONG SAID CENTER OF SAID BRANCH THE FOLLOWING (7) CHORDS: (1) SOUTH 06 DEG 41 MIN 00 180 SEC WEST, 65.93 FEET; (2) SOUTH 44 DEG 35 MIN 18 SEC WEST, 181 182 70.00 FEET; (3) SOUTH 49 DEG 10 MIN 06 SEC WEST, 48.43 FEET; 183 (4) NORTH 78 DEG 39 MIN 01 SEC WEST, 30.38 FEET: (5) NORTH 70 184 DEG 47 MIN 28 SEC WEST, 49.36 FEET; (6) SOUTH 11 DEG 38 MIN 22 185 SEC EAST, 44.29 FEET; (7) SOUTH 39 DEG 51 MIN 08 SEC WEST, 186 54.82 FEET; THENCE LEAVING SAID CENTER OF SAID BRANCH NORTH 40 187 DEG 18 MIN 03 SEC WEST A DISTANCE OF 20.00 FEET TO A 1/2" 188 REBAR (MARTIN); THENCE CONTINUE NORTH 40 DEG 18 MIN 03 SEC 189 WEST A DISTANCE OF 683.10 FEET TO A 1/2" REBAR (MARTIN) ON THE 190 EAST RIGHT OF WAY OF OLD SALEM ROAD (60' ROW); THENCE ALONG 191 SAID RIGHT OF WAY OF SAID ROAD ALONG A CURVE TO THE LEFT, SAID 192 CURVE HAVING A RADIUS OF 757.27 FEET AND A CHORD OF NORTH 32 193 DEG 43 MIN 39 SEC EAST, 157.99 FEET TO A 3/4" PIPE; THENCE 194 LEAVING SAID RIGHT OF WAY OF SAID ROAD SOUTH 77 DEG 30 MIN 00 SEC EAST A DISTANCE OF 291.70 FEET TO THE POINT OF BEGINNING. 195 196 SAID PARCEL CONTAINING 5.01 ACRES MORE OR LESS AND LYING IN



- 197 THE SW 1/4 OF THE SE 1/4 OF SECTION 15 AND THE NW 1/4 OF THE
- 198 NE 1/4 OF SECTION 22, T19N, R20E, ELMORE COUNTY, ALABAMA.
- 199 ACCORDING TO SURVEY DATED MARCH 21, 2008, A COPY OF
- 200 WHICH IS ATTACHED HERETO AS EXHIBIT A.
- The above described property is conveyed and is made
- 202 subject to those Restrictions and Protective Covenants of even
- 203 date recorded at Plat Book 2008, Page 18452 in the office of
- the Judge of Probate of Elmore County, Alabama.
- 205 **11-05-15-3-001-001.000 (2020/25536)**
- Begin at an iron pin at the northwest corner of the
- 207 Northeast Quarter of the Southwest Quarter of Section 15,
- 208 Township 19 North, Range 20 East, Elmore County, Alabama;
- thence North 88 deg. 48 min. 36 sec. East, along half section
- line, 1682.09 feet to an iron pin; thence South 40 deg. 05
- 211 min. 18 sec. East, along existing fence, 1395.00 feet to an
- iron pin on the northwest right of way of County Road No. 192,
- Old Salem Road, 60' R.O.W.; thence South 48 deg. 32 min. 54
- sec. West, along said right of way, 314.18 feet to a concrete
- 215 monument at the "PC" of a curve to the left, having a radius
- of 972.63 feet; thence southwesterly, along said right of way
- and curve, 172.79 feet, chord being South 43 deg. 37 min. 42
- 218 sec. West, 172.57 feet to an iron pin; thence leaving said
- 219 right of way, North 87 deg. 08 min. 04 sec. West, 373.96 feet
- 220 to an iron pin; thence South 81 deg. 07 min. 30 sec. West,
- 87.06 feet to a iron pin; thence South 35 deg. 07 min. 24 sec.
- West, 166.70 feet to an iron pin; hence South 69 deg. 29 min.
- 223 00 sec. East, 75.82 feet to an iron pin; thence South 15 deg.
- 224 58 min. 50 sec. West, 209.64 feet to an iron pin; thence South



- 225 69 deg. 29 min. 15 sec. East, 142.11 feet to an iron pin;
- thence South 33 deg. 52 min. 11 sec. West, 120.00 feet to an
- 227 iron pin; thence South 69 deg. 27 min. 35 sec. East, 210.00
- 228 feet to In iron pin on the northwest right of way of the
- afore-mentioned road; thence South 47 deg. 30 min. 19 sec.
- 230 West, along said right of way, 144.64 feet to an iron pin;
- 231 hence leaving said right of way, North 42 deg. 14 min. 30 sec.
- 232 West, 210.00 feet to in iron pin; thence South 47 deg. 46 min.
- 233 00 sec. West, 482.15 feet to an iron pin; hence North 63 deg.
- 234 16 min. 40 sec. West, 199.10 feet to an iron pin; thence South
- 235 9 deg. 28 min. 03 sec. West, 217.44 feet to an iron pin;
- 236 thence South 13 deg. 39 39 min. 45 sec. East, 106.51 feet to
- 237 an iron pin on the south line of Section 15; thence South 86
- deg. 34 min. 51 sec. West, along said section line, 732.25
- 239 feet to a stone at the southwest corner of the Southeast
- 240 Quarter of the Southwest Quarter of Section 15; thence North
- 241 02 deg. 14 min. 57 sec. West, along quarter section line,
- 242 2633.06 feet to the point of beginning.
- The above described property lies in the East Half of
- 244 the Southwest Quarter and the West Half of the Southeast
- 245 Quarter of Section 15, Township 19 North, Range 20 East,
- 246 Elmore County, Alabama, and contains 109.88 acres, more or
- less. According to survey by Ronald Burke, Al. Reg. No. 16670,
- 248 dated April 3, 1998.
- 249 LESS AND EXCEPT THEREFROM THE FOLLOWING DESCRIBED
- 250 PROPERTY: Commence at an iron pin at the northwest corner of
- 251 the Northeast Quarter of the Southwest Quarter of Section 15,
- 252 Township 19 North, Range 20 East, Elmore County, Alabama;



- 253 thence South 02 deg. 14 min. 57 sec. East, along quarter
- section line, 1915.85 feet; thence North 85 deg. 28 min. 18
- sec. East, 1278.99 feet to an iron pin, said point being the
- point of beginning; thence North 41 deg. 46 min. 52 sec. East,
- 257 214.73 feet to an iron pin; thence South 69 deg. 29 min. 15
- sec. East, 345.11 feet to an iron pin; thence South 33 deg. 52
- 259 min. 11 sec. West, 256.95 feet to an iron pin; thence North 61
- 260 deg. 40 min. 28 sec. West, 367.05 feet to the point of
- 261 beginning.
- The above described Less and Except parcel lies in the
- 263 Southeast Quarter of the Southwest Quarter of Section 15,
- 264 Township 19 North, Range 20 East, Elmore County, Alabama, and
- 265 contains 1.87 acres, more or less. (Reference: Roll 222, Frame
- 266 1000)
- This conveyance is made subject to all restrictions,
- 268 reservations, easements, and rights of way of record affecting
- 269 the title to the above-described property.
- This deed is intended to grant and convey any and all
- 271 interest of the Grantor in and to the above described
- 272 property, to include, without limitation, any and all timber
- 273 rights owned by the Grantor in such property.
- 274 Prior to the execution of this deed, the Grantor was
- the owner of an undivided 27.50% interest in the above
- 276 described property and the Grantee was the owner of an
- 277 undivided 72.50% interest in the above described property. The
- 278 intent of the Grantor and the Grantee herein is that the
- 279 Grantee will be the owner of 100% percent interest in the
- above described property after the execution and delivery of



this deed.

282

307

308

11-06-23-2-001-005.000 - (2024/44052)

283 Begin at an iron pin at the SE corner of the SW 1/4 of the SW 1/4 of Section 14, T19N, R20E, Elmore County, Alabama; 284 285 thence North 89 degrees 34 minutes 10 seconds West, along the 286 south line of Section 14, 209.42 feet to an iron pin; thence 287 South 00 degrees 20 minutes 22 seconds West, 104.92 feet to an 288 iron pin; thence North 89 degrees 47 minutes 48 seconds West, 289 1007.60 feet to an iron pin on the east right of way of 290 Alabama Highway No. 63. Claud Road, 60' R.O.W.; thence 291 northeasterly along said right of way and curve to the right 292 having a radius of 2521.95 feet, 218.46 feet, chord being 293 North 08 degrees 23 minutes 35 seconds East, 218.39 feet to an 294 iron pin; thence leaving said right of way, North 89 degrees 295 16 minutes 02 seconds East, 210.08 feet to an iron pin; thence 296 North 11 degrees 51 minutes 55 seconds East, 175.40 feet to an 297 iron pin; thence North 89 degrees 17 minutes 20 seconds East, 298 944.14 feet to an iron pin on the east line of the SW 1/4 of the SW 1/4 of Section 14; thence South 00 degrees 50 minutes 299 300 29 seconds West, along 1/4 section line, 302.38 feet to the 301 point of beginning.

The above-described property lies in the S 1/2 of the SW 1/4 of the SW 1/4 of Section 14, and the N 1/2 of the NW 1/4 of the NW 1/4 of Section 23, all in T19N, R20E, Elmore County, Alabama, and contains 9.51 acres, more or less, and is within the city limits of Eclectic Alabama.

11-06-23-2-001-004.714 - (2024/6272)

LOT 13 BELLWOOD PLACE PLAT #1, AS THE SAME IS RECORDED



- 309 IN THE OFFICE OF THE JUDGE OF PROBATE OF ELMORE COUNTY,
- 310 ALABAMA IN PLAT BOOK 32 AT PAGE 53.
- 311 **11-01-11-3-001-006.000 (R24F/958)**
- 312 PARCEL 1: Commence at an iron pin located at the NW
- 313 corner of Sec. 11, T. 19 N., R. 20 E., Elmore County, Alabama;
- 314 thence S. 01 $^{\circ}$ 08' 44" E. 2665.26 feet to an iron pin and the
- 315 point of beginning for the herein described parcel of land;
- 316 thence S. 89° 28' 25" E. 639.81 feet to an iron pin; thence s.
- 317 01° 36' 20" E. 906.86 feet to an iron pin; thence N. 85° 12'
- 318 33" W. 313.81 feet to an iron pin; thence s. 01° 36' 20" W.
- 319 435.59 feet to an iron pin located on the North right of way
- 320 (60') of State Highway #63; thence along said right of way N.
- 321 64° 17' 58" W. 395.32 feet to an iron pin; thence leaving said
- 322 right of way along a fence N. 01° 08' 13" W. 1150.43 feet to
- an oak tree and fence corner; thence S. 89° 28' 25" E. 14.35
- feet to the point of beginning. Containing 16.24 acres, more
- 325 or less.
- 326 PARCEL 2: Commence at an iron pin located at the NW
- 327 corner of Sec. 11, T. 29 N., R. 20 E., Elmore County, Alabama;
- 328 thence S. 01° 08' 44" E. 2665.26 feet to an iron pin; thence
- 329 S. 89° 28 25" E. 639.81 feet to an iron pin; thence S. 01° 36'
- 330 20" E. 906.86 feet to an iron pin and the point of beginning
- for the herein described parcel of land; thence continue S.
- 332 01° 36' 20" E. 402.50 feet to an iron pin located on the North
- 333 right of way (40') of Hornsby Street; thence along said right
- 334 of way S. 88° 45' 16" W. 311.86 feet to an iron pin; thence
- 335 leaving said right of way N. 01° 36' 20" W. 435.50 feet to an
- 336 iron pin; thence S. 85° 12' 33" E. 313.81 feet to the point of



- 337 beginning. Containing 3.00 acres, more or less, and lying in
- 338 and being a part of the NW 1/4 of the SW 1/4 of Sec. 11, T. 19
- 339 N., R. 20 E., Elmore County, Alabama.
- According to survey dated December 12, 1980.
- 341 **11-02-03-4-001-002.001 (2020/28036)**
- 342 Commence at the NE corner of the NE 1/4 of the SE 1/4
- of Sec. 3, T. 19, R. 20, Elmore County, Al; thence run S 88°
- 344 59' W. along 1/4-1/4 section line a distance of 392.54 feet to
- 345 west right-of-way of a paved county road for the point of
- 346 beginning; thence continue S. 88° 59' W. a distance of 748.05
- 347 feet to the east right-of-way of Alabama State Highway 63;
- 348 thence S. 34° 04' W., along east right of way a distance of
- 349 504.31 feet; thence run S. 85° 28' E. a distance of 51.35
- 350 feet; thence run N. 83° 15' E. a distance of 1148.38 feet;
- 351 thence N. 28° 15' 44" W. a chord distance of 340.38 feet to
- 352 the point of beginning. Said tract situated in the NE 1/4 of
- 353 the SE 1/4, Sec. 3, T. 19, R. 20, Elmore County, Al, and
- 354 contains 8.02 acres, more or less.
- 355 A public roadway known as "Johnson Street" that lies in
- 356 the SE 1/4 of Sec. 3, T19, R20 that was duly vacated by the
- 357 Eclectic Town Council/Town of Eclectic during its regular
- 358 meeting on May 20, 2019 and is bounded on the west by Alabama
- 359 Highway 63 and bounded on the east by Central Avenue in
- 360 Eclectic, Alabama;
- 361 **11-06-14-3-001-022.029 (2023/22204)**
- 362 LOT 5 OF RIVER STONE PLAT NO. 2 AS THE SAME IS RECORDED
- 363 IN THE OFFICE OF THE JUDGE OF PROBATE OF ELMORE COUNTY,
- 364 ALABAMA AT PLAT BOOK 26, PAGE 14.



11-01-11-2-001-001.001 - (2003/12788)

BEGINNING AT THE SOUTHWEST CORNER OF THE SE 1/4 OF THE NW 1/4, SECTION 11, TOWNSHIP 19 NORTH, RANGE 20 EAST, THENCE EAST 420 FEET TO THE WEST RIGHT OF WAY OF MAIN STREET THENCE NORTH ALONG WEST RIGHT OF WAY OF MAIN STREET A DISTANCE OF 245 FEET, THENCE WEST 420 FEET TO QUARTER SECTION LINE THENCE SOUTH 245 FEET TO POINT OF BEGINNING. CONTAINING 2.36 ACRES, MORE OR LESS, AND LYING IN AND BEING A PART OF THE SE1/4 OF THE NW1/4; OF SECTION 11, TI9N, R20E, ELMORE COUNTY, ALABAMA.

11-01-11-3-001-005.000 - (DC/1048)

The east-half of the northwest quarter or the Southwest quarter of Section 11, Township 19, Range 20, less five acres off the East side.

The above described Property was taken from Warranty Deed dated March 15, 1947 filed for record October 11, 1947, and recorded in Deed record R-71 at page 133 in the Office of the Judge of Probate of Elmore County, Alabama.

11-02-10-4-001-001.000 - (2008/56455)

Begin at an iron pin at the NE corner of Section 10, TI9N, R20E, Elmore County, Alabama; thence South 01 degrees 10 minutes 45 seconds East, along the east line of Section 10, 3805.95 feet to an iron pin on the north right of way of Alabama Highway No. 63, Kowaliga Road, 80' R.O.W.; thence North 64 degrees 32 minutes 55 seconds West, along said right of way, 334.80 feet to an iron pin; thence leaving said right of way, North 25 degrees 27 minutes 05 seconds East, 134.66 feet to an iron pin; thence North 64 degrees 32 minutes 55 seconds West, 199.71 feet to an iron pin; thence South 25



393 degrees 27 minutes 05 seconds West, 134.66 feet to an iron pin 394 on the north right of way of the afore-mentioned road; thence 395 North 64 degrees 32 minutes 55 seconds West, along said right 396 of way, 628.38 feet to an iron pin; thence leaving said right 397 of way, North 12 degrees 07 minutes 05 seconds East, 631.83 398 feet to an iron pin; thence North 01 degrees 08 minutes 55 399 seconds West, 2665.11 feet to an iron pin on the north line of 400 Section 10; thence North 88 degrees 31 minutes 06 seconds 401 East, along said section line, 892.79 feet to the point of 402 beginning.

The above-described property lies in the E 1/2 of the

NE 1/4 and the NE 1/4 of the SE 1/4 of Section 10, T19N, R20E,

Elmore County, Alabama, and contains 73.96 acres, more or

less.

11-02-10-2-001-006.000 - (2017/703)

407

408 PARCEL I (Part of 2016 Elmore County Tax Parcel 409 #11-02-10-2-001-006.000 & Part of 2016 Elmore County Parcel 410 #11-02-10-2-001-006.700) Begin at an iron pin at the Northwest 411 corner of the Northeast Quarter of the Northwest Quarter of 412 Section 10, Township 19 North, Range 20 East, Elmore County, 413 Alabama; thence North 89 deg. 58 min. 22 sec. East along the 414 North line of Section 10 for 78.06 feet to an iron pin; thence 415 South 391.70 feet to an iron pin; thence South 64 deg. 28 min. 416 51 sec. West for 340.05 feet; thence South 74 deg. 03 min. 11 417 sec. West for 98.61 feet; thence South 83 deg. 38 min. 05 sec. 418 West 352.73 feet to an iron pin in centerline of dirt road; thence North 0 deg. 00 min. 50 sec. East along centerline of 419 420 said road, 481.13 feet to an iron pin; thence leaving said



- 421 road North 79 deg. 38 min. 24 sec. East 685.24 feet to the
- Point of Beginning,. The above-described property lies in the
- 423 North Half of the Northwest Quarter of Section 10, Township 19
- North, Range 20 East, Elmore County, Alabama, and contains
- 425 8.23 acres, more or less. The West 30 feet of the
- 426 above-described property is subject to ingress/egress and
- 427 utility easement.
- 428 PARCEL II (Part of 2016 Elmore County Tax Parcel
- 429 #11-02-10-2-001-006.000 & Part of 2016 Elmore County Parcel
- **430 #11-02-10-2-001-006.700**)
- The above-described property lies in the Northwest
- Quarter of Section 10, Township 19 North, Range 20 East,
- 433 Elmore County, Alabama, and contains 26.79 acres, more or
- 434 less.
- 435 DESCRIPTION OF A 20-FOOT-IN-WIDTH UTILITY EASEMENT:
- Commence at an iron pin at the Northwest corner of the
- 437 Northeast Quarter of the Northwest Quarter of Section 10,
- 438 Township 19 North, Range 20 East, Elmore County, Alabama;
- thence North 89 deg. 58 min. 22 sec. East, along the North
- line of Section 10, 78.06 feet to an iron pin; thence South,
- 391.70 feet; thence South 25 deg. 31 min. 10 sec. East, 30.00
- feet to the Point of Beginning; thence South 49 deg. 10 min.
- 443 11 sec. East, along centerline of said easement, 454.41 feet;
- thence South 75 deg. 36 min. 01 sec. East, along centerline of
- said easement, 100.17 feet.
- 446 Ref: Roll 149, Frame 1409
- 447 PARCEL III (2016 Elmore County Tax Parcel
- 448 #11-02-03-3-001-008.000 and Part of 2016 Elmore County Tax



449 Parcel #11-02-10-2-001-006.000 & Part of 2016 Elmore County

450 Parcel#11-02-10-2-001-006.700)

451 Commence at the Southeast corner of the Southwest Quarter of the Southwest Quarter of Section 3, Township 19 452 North, Range 20 East, Elmore County, Alabama, for the Point of 453 454 Beginning of tract herein described; thence along old fence 455 line on the following bearings and distances; North 0 deg. 23 456 min. West 619.75 feet; thence North 79 deg. 33 min. West 457 130.35 feet; North 88 deg. 19 min. West 367.31 feet; North 86 458 deg. 01 min. West 113.01 feet; thence North 88 deg. 58 min. West 100.06 feet; South 85 deg. 16 min. West 121.06 feet; 459 460 North 80 deg. 45 min. West 111.50 feet; North 89 deg. 52 min. 461 West 98.66 feet; South 85 deg. 34 min. West 100.06 feet; North 462 89 deg. 58 min. West 197.55 feet; South 8 deg. 00 min. East 463 311.70 feet; South S deg. 53 min. West 229.76 feet; South 1 464 deg. 50 min. West 109.63 feet; South 0 deg. 52 min. West 130.35 feet; South 12 deg. 34 min. West 131.17 feet; South 4 465 466 deg. 38 min. West 100.20 feet; South 2 deg. 16 min. East 419.34 feet; South 0 deg. 11 min. East 365.74 feet; South 0 467 468 deg. 30 min. West 420.54 feet; South 1 deg. 21 min. East 358.35 feet; North 86 deg. 54 min. East 383.86 feet; South 87 469 deg. 00 min. East 329.29 feet; North 88 deg. 09 min. East 470 471 206.98 feet; South 88 deg. 31 min. East 317.11 feet; thence North 03 deg. 08 min. 30 sec. East 188.56 feet to a point in 472 473 the center line of a private road; thence Northwesterly, Northerly, and Northeasterly along centerline of said dirt 474 475 road the following 13 calls: (1) North 80 deg. 44 min. 15 sec. West 60.00 feet; (2) North 78 deg. 11 min. 11 sec. West 170.0 476



- 477 feet; (3) North 74 deg. 16 min. 49 sec. West 181.97 feet; (4)
- 478 North 72 deg. 15 min. 40 sec. West 300.00 feet; (5) North 53
- 479 deg. 48 min. 35 sec. West 63.40 feet; (6) North 20 deg. 54
- 480 min. 24 sec. West 50.00 feet; (7) North 08 deg. 00 min. 51
- 481 sec. East 50.00 feet; (8) North 36 deg. 55 min. 12 sec. East
- 482 50.00 feet; (9) North 41 deg. 21 min. 59 sec. East 129.06
- 483 feet; (10) North 21 deg. 16 min. 37 sec. East 130.00 feet;
- 484 (11) North 05 deg. 35 min. 32 sec. East 72.51 feet; (12) North
- 485 457.00 feet; (13) North 00 deg. 00 min. 50 sec. East 481.13
- 486 feet; thence leaving the center line of said dirt road North
- 487 79 deg 38 min. 24 sec. East 685.24 feet to the Point of
- 488 Beginning.
- The above described property lies in the Southwest
- 490 Quarter of Section 3, and the Northwest Quarter of Section 10,
- 491 Township 19 North, Range 20 East, Elmore County, Alabama, and
- 492 contains 52.41 acres, more or less.
- 493 11-06-13-1-001-016.000 (2000/43099)
- The Northwest quarter of the Southeast Quarter of
- 495 Section Thirteen (13), Township 19, Range 20. Also five acres
- 496 on the West end of the South half of the SE 1/4 of the NE 1/4,
- 497 Sec. 13, Township 19, Range 20.
- 498 Also, All that part of the North Half of the Southeast
- 499 quarter of the Northeast quarter, lying West of the Eclectic
- and Tallassee Highway, containing approximately Two (2) acres
- 501 more or less, in Section 13, Township 19, Range 20. All the
- above containing 47 acres more or less.
- 503 **11-06-13-1-001-017.000 (2024/26493)**
- 504 Parcel No. 1:



505 Begin at an iron pin at the NW corner of the S 1/2 of 506 the SW 1/4 of the NW 1/4 of Section 18, T19N, R20E, Elmore 507 County, Alabama; thence South 89 degrees 39 minutes 04 seconds 508 East, along 1/4 - 1/4 section line, 803.77 feet to an iron 509 pin; thence South 24 degrees 01 minutes 54 seconds West, 510 733.17 feet to an iron pin; thence South 39 degrees 29 minutes 511 55 seconds West, 143.91 feet to an iron pin; thence South 39 512 degrees 53 minutes 32 seconds West, 90.92 feet to an iron pin; 513 thence North 62 degrees 36 minutes 27 seconds West, 167.47 514 feet to an iron pin; thence North 33 degrees 19 minutes 27 515 seconds East, 39.62 feet to an iron pin; thence North 56 degrees 35 minutes 30 seconds West, 209.53 feet to an iron 516 517 pin; thence South 33 degrees 45 minutes 33 seconds West, 518 201.04 feet to an iron pin on the north right of way of County 519 Road No. 44, Chana Creek Road, 80' R.O.W.; thence North 56 520 degrees 45 minutes 36 seconds West, along said right of way, 521 617.58 feet to the "PC" of a curve to the right, having a 522 radius of 1429.96 feet; thence northwesterly, along said right 523 of way and curve, 226.96 feet, chord being North 52 degrees 27 524 minutes 41 seconds West, 226.73 feet to an iron pin; thence 525 leaving said right of way, North 22 degrees 54 minutes 04 526 seconds East, 351.84 feet to an iron pin on the north line of 527 the S 1/2 of the SE 1/4 of the NE 1/4 of Section 13; thence 528 South 89 degrees 38 minutes 39 seconds East, along 1/4 - 1/4 529 section line, 617.64 feet to the point of beginning. 530 The above-described property lies in the SW 1/4 of the NW 1/4 and the NW 1/4 of the SW 1/4 of Section 18, and the SE 531 532 1/4 of the NE 1/4 of Section 13, all in T19N, R20E, Elmore





533 County, Alabama, and contains 20.51 acres, more or less.

534 Parcel No. 2:

535 Begin at an iron pin at the NW corner of the NE 1/4 of 536 the SE 1/4 of Section 13, T19N, R20E, Elmore County, Alabama; 537 thence North 89 degrees 19 minutes 54 seconds East, along 1/2 538 section line, 233.28 feet to an iron pin on the west bank of pond; thence continue North 89 degrees 19 minutes 54 seconds 539 540 East, along 1/2 section line, 111.00 feet to a calculated 541 point in pond; thence North 01 degrees 01 minutes 47 seconds 542 West, 159.00 feet to an iron pin on the north bank of pond; 543 thence continue North 01 degrees 01 minutes 47 seconds West, 544 390.48 feet to an iron pin on the south right of way of County 545 Road No. 44, Chana Creek Road, 80' R.O.W.; thence 546 southeasterly, along said right of way and curve to the left, 547 having a radius of 1509.96 feet, 545.30 feet, chord being South 46 degrees 39 minutes 46 seconds East, 542.34 feet to 548 549 the "PT" of said curve; thence South 57 degrees 06 minutes 48 550 seconds East, along said right of way, 610.84 feet to an iron 551 pin; thence leaving said right of way, South 04 degrees 19 552 minutes 46 seconds West, 680.99 feet to an iron pin; thence 553 South 65 degrees 25 minutes 18 seconds East, 933.82 feet to an 554 iron pin; thence South 01 degrees 16 minutes 42 seconds East, 555 613.47 feet to an iron pin; thence South 89 degrees 02 minutes 556 32 seconds West, 851.86 feet to an iron pin; thence North 00 557 degrees 37 minutes 46 seconds West, 568.31 feet to an iron pin 558 on the south line of the NE 1/4 of the SE 1/4 of Section 13; 559 thence South 88 degrees 29 minutes 18 seconds West, along 1/4 560 section line, 1172.19 feet to a fence-corner post at the SW



- 561 corner of the NE 1/4 of the SE 1/4 of Section 13; thence North
- 01 degrees 01 minutes 47 seconds West, along 1/4 section line,
- 1308.34 feet to the point of beginning.
- The above-described property lies in the SE 1/4, and
- 565 the SE 1/4 of the NE 1/4 of Section 13, and the W 1/2 of the
- 566 SW 1/4 of Section 18, all in T19N, R20E, Elmore County,
- Alabama, and contains 54.69 acres, more or less.
- According to survey, Alabama Reg. No. 16670, dated May
- 569 14, 2024.
- 570 **11-06-14-3-001-019.000 (2018/26958)**
- 571 Commence at the intersection of the South line of
- 572 Section 14, Township 19 North, Range 20 East, Elmore County,
- 573 Alabama, and the East right of way of Alabama Highway No. 63,
- 574 60' R.O.W.; thence Northeasterly along said right of way and
- 575 curve to the right, 282.25 feet, chord being North 10 deg. 41
- 576 min. 23 sec. East, 282.14 feet to a concrete right of way
- 577 monument, said point being the "PT" of said curve; thence
- 578 North 13 deg 32 min. 20 sec. East, along said right of way,
- 579 156.97 feet to an iron pin, said point being the Point of
- 580 Beginning; thence continue North 13 deg. 32 min. 20 sec. East,
- along said right of way, 248.16 feet to an iron pin; thence
- 582 South 89 deg. 32 min. 28 sec. East, 1062.92 feet to an iron
- 583 pin on the East line of the Southwest Quarter of the Southwest
- Quarter of Section 14; thence South 0 deg. 17 min. 07 sec.
- West, along said Quarter section line, 364.26 feet to an iron
- 586 pin; thence South 89 deg. 17 min. 20 sec. West, 704.98 feet to
- an iron pin; thence North 13 deg. 32 min. 20 sec. East, 150.00
- 588 feet to an iron pin; thence South 89 deg. 17 min. 20 sec.



589 West, 449.43 feet to the Point of Beginning.

590

606

607

608

609

11-05-15-1-001-018.000 - (R37/F557)

591 Commence at the Northeast corner of the Southeast 1/4of the Southeast 1/4 of Section 15, Township 19 North, Range 20 592 East; thence west a distance of 660.0 feet; thence N 3° - 15' 593 W a distance of 731.0 feet to the "point of beginning" thence 594 595 N 3° - 15' W a distance of 363.3 feet; thence N 55° - 00'W a distance of 427.0 feet; thence S 3° - 15' E a distance of 596 597 104.3 feet; thence N 55° - 00' W a distance of 1013.0 feet to 598 the intersection of two streams; thence southwesterly along a 599 stream a distance of 950.0 feet to the center of said section 600 15; thence east a distance of 360.0 feet; thence S 38° - 00' 601 E a distance of 699.0 feet; thence N 51° 40' E a distance of 602 300.0 feet; thence S 38° - 00' E a distance of 726.0 feet to the Northwest right of way of the Salem-Eclectic Public Road; 603 604 thence northeasterly along said road a distance of 680.0 feet 605 back to the point of beginning.

Thus describing a tract or parcel of land lying and being situated in the E 1/2 of Section 15, Township 19 North, Range 20 East, containing 28 acres more or less.

11-05-22-4-001-004.000 - (2207/38233)

Begin at an iron pin at the northwest corner of the

East Half of the Southwest Quarter of the Southeast Quarter of

Section 22, Township 19 North, Range 20 East, Elmore County,

Alabama; thence North 87 deg. 46 min. 15 sec. East, along

quarter section line, 1188.37 feet to an iron pin on the west

right of way of Alabama Highway No. 63, Claud Road, 60'

R.O.W.; thence southwesterly, along said right of way and



617 curve to the right having a radius of 4691.60 feet, 169.15 618 feet, chord being South 21 deg. 19 min. 26 sec. West, 169.14 feet to the "PT" of said curve; thence South 21 deg. 53 min. 619 620 34 sec. West, along said right of way, 244.87 feet to an iron 621 pin; thence leaving said right of way, North 75 deg. 38 min. 622 14 sec. West, 1064.83 feet to an iron pin; thence North 02 623 deg. 23 min. 25 sec. West, 74.47 feet to the point of 624 beginning. The above described property lies in the East Half 625 of the Southwest Quarter of the Southeast Quarter and the West Half of the Southeast Quarter of the Southeast Quarter of 626 627 Section 22, Township 19 North, Range 20 East, Elmore County, Alabama, and contains 6.04 acres, more or less. 628 629 According to survey dated August 5, 1999. 11-06-23-3-001-002.006 - (R139/F505) 630 631 PARCEL 1 632 Commence at the Southwest Corner of the Northwest 633 Quarter of the Southwest Quarter of Section 23, Township 19 North, Range 20 East, Elmore County, Alabama; Thence run North 634 2 degrees, 37 minutes, 2 seconds East, along the west line of 635 636 Section 23 a distance of 644.55 feet to an iron pin, said 637

Quarter of the Southwest Quarter of Section 23, Township 19
North, Range 20 East, Elmore County, Alabama; Thence run North
degrees, 37 minutes, 2 seconds East, along the west line of
Section 23 a distance of 644.55 feet to an iron pin, said
point being the Point of Beginning; thence continue North 2
degrees, 37 minutes, 2 seconds East, along said section line a
distance of 248.02 feet to an iron pin; thence run South 83
degrees, 43 minutes, 45 seconds East a distance of 605.57 feet
to an iron pin on the west margin of a private gravel road;
thence run South 6 degrees, 47 minutes, 54 seconds East, along
the west margin of said road a distance of 205.24 feet to an
iron pin; thence run North 88 degrees, 0 minutes, 27 seconds



west a distance of 637.95 feet to the Point of Beginning.

The above-described property lies in the Northwest

Quarter of the Southwest Quarter of Section 23, Township 19

North, Range 20 East, Elmore County, Alabama, and contains

3.21 acres, more or less.

This description survey dated August 31, 1989.

651 PARCEL 2

Commencing at the Southwest Corner of the Southwest
Quarter of the Southwest Quarter of Section 23, Township 19,
Range 20, Elmore County, Alabama; thence run North a distance
of 1540.55 feet to an iron post and the Point of Beginning of
the tract of land to be described. Thence run East a distance
of 722.50 feet to an iron post and the West right of way of a
gravel road; thence run North 22 degrees, 0 minutes, 15
seconds West a distance of 245.61 feet to an iron post; thence
run West a distance of 630.15 feet to an iron post; thence run
South a distance of 239.50 feet to an iron post and the Point
of Beginning of said parcel of land as described above
containing 3.65 acres, more or less, and being located in
Section 23, Township 19, Range 20 of Elmore County, Alabama.

665 PARCEL 3

Commencing at the Southwest Corner of the Southwest Quarter of the Southwest Quarter of Section 23, Township 19, Range 20; thence run North a distance of 1779.85 feet to an iron post and the Point of Beginning of the tract of land to be described. Thence run East a distance of 630.15 feet to an iron post, and the West right of way of a gravel road; thence run North 22 degrees, 0 minutes, 15 seconds West a distance of



673 103.55 feet to an iron post; thence run North 14 degrees West

a distance of 142.06 feet to an iron post; thence run West a

distance of 657.52 feet to an iron post; thence run South a

676 distance of 184.50 feet to an iron post and the Point of

677 Beginning of said parcel of land as described above containing

3.35 acres, more or less and being located in Section 23,

Township 19, Range 20 of Elmore County, Alabama.

680

11-06-23-2-001-008.011 - (2024/51021)

681 Commence at the Northwest Corner of the Southwest 682 Quarter of the Northwest Quarter of Section 23, Township 19 683 North, Range 20 East, Elmore County, Alabama; thence East 684 431.50 feet to a found 1 1/4" open top pipe; thence 685 $N90^{\circ}00'00''E$ a distance of 320.07 feet to a 5/8" rebar and cap 686 set at the True Point of Beginning of Parcel; thence 687 continuing, N90°00'00"E a distance of 574.29 feet to a found 688 1/2" rebar and cap (Traylor #23431); thence S00°43'20"E a 689 distance of 417.24 feet to a found 1/2" rebar and cap (Burke #16670); thence S89°59'21"W a distance of 887.07 feet to a 690 point of curvature with the easterly right of way of Mocking 691 Bird Lane (Paved, 60' ROW), from which a radial line bears 692 693 $879^{\circ}15'16''W$ and a found 1/2'' rebar and cap bears $889^{\circ}59'21''W$ 694 7.11 feet; thence along said curve to the left having a delta 695 angle of 24°17'09" and a radius of 257.99 feet subtended by a 696 chord of N22°53'18"W with a distance of 108.54 feet to a set 697 5/8" rebar and cap; thence leaving said right of way, 698 $N89^{\circ}59'21''E$ a distance of 198.80 feet to a set 5/8'' rebar and 699 cap; thence N55°26'25"E a distance of 183.27 feet to a set 700 5/8" rebar and cap; thence N00°00'00"E a distance of 213.38



- 701 feet to the True Point of Beginning.
- Said Parcel is situated in the Southwest Quarter of the
- 703 Northwest Quarter of Section 23, Township 19 North, Range 20
- 704 East, Elmore County, Alabama and contains 6.5 acres, more or
- 705 less.
- 707 Begin at an iron pin at the NW corner of the E 1/2 of
- 708 the SE 1/4 of Section 11, T19N, R20E, Elmore County, Alabama;
- 709 thence North 89 degrees 04 minutes 44 seconds East, along 1/2
- 710 section line 1444.03 feet to an iron pin on the west right of
- 711 way of North Ann Street, 80' R.O.W.; thence southeasterly,
- 712 along said right of way and curve to the left, having a radius
- 713 of 1363.45 feet, 167.55 feet, chord being South 16 degrees 53
- 714 minutes 29 seconds East, 167.44 feet to a concrete monument at
- 715 the "PT" of said curve; thence South 20 degrees 46 minutes 54
- 716 seconds East, along said right of way, 45.11 feet to an iron
- 717 pin; thence leaving said right of way, South 89 degrees 04
- 718 minutes 44 seconds West, 1513.99 feet to an iron pin on the
- 719 west line of the NE 1/4 of the SE 1/4 of Section 11; thence
- 720 North 01 degrees 29 minutes 30 seconds East, along 1/4 section
- 721 line, 203.59 feet to the point of beginning.
- The above-described property lies in the NE 1/4 of the
- 723 SE 1/4 of Section 11 and the NW 1/4 of the SW 1/4 of Section
- 724 12, all in T19N, R20E, Elmore County, Alabama, and contains
- 725 6.89 acres, more or less.
- 727 Commence at the NE corner of the NE 1/4 of the SW 1/4
- of Section 3, TI9N, R20E, Elmore County, Alabama; thence South



729 86 degrees 23 minutes 32 seconds West, 277.06 feet to an iron 730 pin; thence South 89 degrees 36 minutes 32 seconds West, 731 212.21 feet to an iron pin; thence South 89 degrees 04 minutes 732 22 seconds West, 578.00 feet to an iron pin, said point being 733 the POINT OF BEGINNING; thence South 06 degrees 59 minutes 57 734 seconds West, 276.03 feet to an iron pin; thence North 69 735 degrees 45 minutes 39 seconds West, 166.36 feet to an iron 736 pin; thence North 68 degrees 23 minutes 13 seconds West, 51.23 737 feet to on iron pin; thence North 00 degrees 34 minutes 17 seconds West, 193.69 feet to an iron pin; thence North 89 738 739 degrees 04 minutes 22 seconds East, 239.32 feet to the point

The above-described property lies in the NE 1/4 of the SW 1/4 of Section 3, T19N, R20E, Elmore County, Alabama, and contains 1.20 acres, more or less, according to the survey dated June 10, 2005, a copy of which is attached hereto.

11-06-23-2-001-009.001 - (2022/14901)

740

745

of beginning.

746 Commence at an iron pin at the SW corner of the SE 1/4of the NW 1/4 of Section 23, T19N, R20E, Elmore County, 747 748 Alabama; thence North 00 degrees 58 minutes 14 seconds West, 749 along 1/4 section line, 891.81 feet to an iron pin, said point 750 being the POINT OF BEGINNING; thence continue North 00 degrees 751 58 minutes 14 seconds West, along 1/4 section line, 441.79 752 feet to an iron pin; thence North 00 degrees 03 minutes 20 753 seconds East, along 1/4 section line, 483.28 feet to an iron 754 pin; thence North 89 degrees 05 minutes 39 seconds East, 755 1096.99 feet to an iron pin; thence South 00 degrees 54 756 minutes 21 seconds East, 158.87 feet to an iron pin; thence



757 North 89 degrees 07 minutes 48 seconds East, 191.77 feet to an 758 iron pin on the west right of way of County Road No. 69, 759 Fleahop Road, R.O.W. varies; thence southerly, along said 760 right of way and curve to the left, having a radius of 2941.66 761 feet, 56.80 feet, chord being South 07 degrees 19 minutes 36 762 seconds East, 56.80 feet to the "PT" of said curve; thence 763 South 07 degrees 58 minutes 03 seconds East, along said right 764 of way, 248.55 feet; thence South 81 degrees 59 minutes 35 seconds West, along said right of way, 10.00 feet; thence 765 766 southerly, along said right of way and curve to the right, 767 having a radius of 4525.25 feet, 472.25 feet, chord being South 05 degrees 11 minutes 43 seconds East, 472.03 feet to an 768 769 iron pin; thence leaving said right of way, South 89 degrees 770 28 minutes 32 seconds West, 1358.69 feet to the point of 771 beginning. The above-described property lies in the E 1/2 of the 772 NW 1/4 and the W1/2 of the NE 1/4 of Section 23, T19N, R20E, 773 774 Elmore County, Alabama, and contains 27.57 acres, more or 775 less, being Parcel 1 on survey dated February 11, 2022. 776 11-06-13-2-001-001.002 - (2023/19742)777 PARCEL 2 778 Commence at the 1/2" Pipe purposed to be the SW corner 779 of the NE 1/4 of the NW 1/4 of Section 13, T19N, R20E, Elmore 780 County, Alabama, thence South 00 deg 07 min 25 sec East a

of the NE 1/4 of the NW 1/4 of Section 13, T19N, R20E, Elmore
County, Alabama, thence South 00 deg 07 min 25 sec East a
distance of 315.45 feet to a 1/2" pipe; thence South 00 deg 27
min 45 sec West a distance of 205.69 feet to a 1/2" rebar
Martin CA-563-LS; thence South 00 deg 06 min 51 sec West a
distance of 77.40 feet to a 1/2" capped rebar; thence South 00



- 785 deg 06 min 13 sec West a distance of 122.81 feet to a 1/2" 786 rebar (Martin) and the Point of Beginning. Thence South 00 deg 787 05 min 39 sec West a distance of 117.96 feet to a 1/2" rebar 788 (Martin); thence South 00 deg 22 min 45 sec East a distance of 789 406.75 feet to a 3/4" crimped top pipe on the East Right of 790 Way of South Ann Street (60 ROW); thence along said Right of 791 Way of said road, South 29 deg 28 min 29 sec East a distance 792 of 112.48 feet to a 1/2" rebar (Martin); thence leaving said 793 Right of Way of said road, North 35 deg 27 min 27 sec East a distance of 210.47 feet to a 1/2" rebar (Martin); thence North 794 795 64 deg 51 min 12 sec East a distance of 152.44 feet to a 1/2" rebar (Martin); thence South 37 deg 42 min 39 sec East a 796 797 distance of 157.18 feet to a 1/2" rebar (Martin); thence North 798 57 deg 58 min 32 sec East a distance of 156.86 feet to a 1/2" 799 rebar (Martin); thence North 75 deg 20 min 42 sec East a distance of 86.25 feet to a 1/2" rebar (Martin); thence North 800 801 39 deg 27 min 03 sec West a distance of 341.55 feet to a 1/2" 802 rebar (Martin): thence North 10 deg 48 min 14 sec West a 803 distance of 143.82 feet to a 1/2" rebar (Martin); thence North 804 89 deg 53 min 23 sec West a distance of 386.52 feet to the 805 Point of Beginning. Said Parcel containing 5.39 acres more or 806 less and lying in the SE 1/4 of the NW 1/4 of Section 13, 807 T19N, R20E, Elmore County, Alabama. 808 According to the survey dated May 3, 2023, hereto 809 attached as Exhibit "A".
- 810 11-01-12-4-001-004.000 (P2009/1983 LWT)

All that part of the South 1/2 of the SW 1/4 of the SE 1/4 of Section 12, Township 19 North, Range 20 East,



813 containing in the aggregate of 20 acres, more or less.

LESS AND EXCEPT: A parcel of land being 1 acre, more or less, located in the SW corner of the above described property and being a part of the lands more particularly described on that certain deed recorded in Plat Book 2015 at Page 19292, in the Office of the Judge of Probate of Elmore County, Alabama.

11-02-10-3-001-003.012 - (Deed Book 2007/72534)

Begin at the Northeast corner of the Northeast Quarter of the Southwest Quarter of Section 10, Township 19 North, Range 20 East; thence South 1 deg. 00 min. East along One Half Section Line 630 feet; thence North 87 deg. 02 min. West 420 feet; thence South 1 deg. 00 min. East 510 feet; thence South 87 deg. 02 min. East 420 feet; thence North 1 deg. 00 min. West 510 feet to Point of Beginning. This parcel of land containing 4.91 acres, more or less.

Also, a non-exclusive easement for ingress and egress 50 feet in width, extending Westerly of even width from the Northwest corner of the above described lot to the West line of said Northeast Quarter of the Southwest Quarter of said Section 10, and thence in a Northerly direction along a presently existing fifty feet wide easement, as presently located, to an easement along the North line of said Northeast Quarter of the Southwest Quarter; thence Westerly along said easement, as presently located, and being a fifty foot wide easement, to the East line of Alabama Highway No. 170 (Georgia Paved Road). The easement herein granted is to be used by grantors herein, and their heirs and assigns, grantee herein, and her heirs and assigns, and all other adjoining property



841 owners, their heirs, invitees and assigns.

11-06-23-1-001-004.000 - (2006/15851)

All that part of the South Half of the North Half of the Northeast Quarter of Section 23, Township 19 North, Range 20 East, which lies East of the Eclectic-Fleahop paved road.

LESS AND EXCEPT the following: Begin at the Northwest corner of the hereinabove described lands and run thence in a southerly direction along the East right of way line of the Eclectic-Fleahop paved road, a distance of 208.708 feet, run thence in an easterly direction parallel with the North boundary of the above described lands, a distance of 208.708 feet; run thence in a northerly direction, parallel with the East right of way line of the said Eclectic-Fleahop paved road, a distance of 208.708 feet to the north boundary lline of the hereinabove described lands, run thence westerly along the North line of said lands, a distance of 208.708 feet to the point of beginning. Said excepted parcel, containing one acre, more or less.

This conveyance is subject to all easements,
restrictions, and rights-of-way of record and which exists
defacto.

Subject to reservation of fifty (50%) percent of all minerals located on and under the above described lands, and intending to include therein all minerals of every kind, character and description as set out in Roll 53 Frame 505, Probate Office, Elmore County, Alabama.

868 73 ACRES SEC 12 T19 R20



869 $11-06-23-2-001-004.713 - (2024)$	/19792)
---------------------------------------	---------

870 Lot 12 Bellwood Place Plat 1 as the same is recorded in 871 the Office of the Judge of Probate of Elmore County, Alabama

in Plat Book 32 at Page 53

873

876

877

878

879

880

887

11-02-10-3-001-003.002 - (2021/105477)

PARCEL III (2009 Tax Parcel #11-02-10-3-001-003.002)

875 Deed Reference: Roll 3, Frame 396

Being at the Northwest corner of the Northeast Quarter of the Southwest Quarter of Section 10, Township 19, Range 20, run thence East along the forty line, a distance of 128 feet, run thence in a Southwesterly direction, parallel with the Easterly right of way line of the Georgia Road, a distance of

881 100 feet, run thence West parallel with the aforesaid forty

line and the extension thereof, to a point on the Easterly

883 boundary line of said Georgia Road, run thence in a

Northeasterly direction along the Easterly right of way line

 $\,$ 0f said Georgia Road, a distance of 100 feet to the North

886 forty line of the Northwest Quarter of the Southwest Quarter

of said Section 10, run thence Easterly along said forty line

888 162 feet, to the Point of Beginning.

The aforesaid parcel lying and being situated in the North Half of the Southwest Quarter of Section 10, Township 19, range 20, Elmore County, Alabama.

892 **11-05-22-1-001-002.004 - (2020/6895)**

Begin at an iron pin at the Northwest corner of Section 23, Township 19 North, Range 20 East, Elmore County, Alabama; thence North 89 deg. 07 min. 45 sec. East along the North line of Section 23 a distance of 75.07 feet to an iron pin on the



897 West right of way of Alabama Highway No. 63, 60 foot ROW; 898 thence Southwesterly along said right of way line and curve to 899 the left having a radius of 2708.67 feet, chord being South 05 900 deg. 50 min. 48 sec. West a distance of 40.70 feet to an iron 901 pin; thence North 88 deg. 53 min. 55 sec. West a distance of 902 389.60 feet to an iron pin; thence South 03 deg. 57 min. 22 903 sec. West a distance of 208.51 feet to an iron pin; thence 904 North 88 deg. 46 min. 16 sec. West a distance of 433.46 feet 905 to the point of beginning; thence continue N 88 deg. 46 min. 906 16 sec. West a distance of 572.50 feet to an iron pin on the 907 West line of the NE-1/4 of the NE-1/4 of Section 22; thence North 0 deg. 33 min. 52 sec. West along the Quarter Section 908 909 line a distance of 208.39 feet to an iron pin at the NW comer 910 of said Quarter-Quarter Section; thence North 89 deg. 34 min. 911 35 sec. East along the North line of Section 22 a distance of 912 572.50 feet; thence South 0 deg. 33 min. 52 sec. East a 913 distance of 208.45 feet to the point of beginning. 914 Together with a 10-foot easement for ingress, egress and utilities, which centerline is described as follows: 915 916 Begin at an iron pin at the Northwest corner of Section 917 23, Township 19 North, Range 20 East, Elmore County, Alabama; 918 thence North 89 deg. 07 min. 45 sec. East along the North line of Section 23 a distance of 75.07 feet to an iron pin on the 919 920 West right of way of Alabama Highway No. 63, 60 foot ROW; 921 thence Southwesterly along said right of way line and curve to the left having a radius of 2708.67 feet, chord being South 05 922 deg. 50 min. 48 sec. West a distance of 5.00 feet and the 923 924 beginning point of said easement; thence South 89 degrees 34



925 min. 35 sec. West a distance of 768.31 feet to the point of 926 ending of said easement. 927 11-06-13-3-001-001.000- (2024/16088) 928 46.9 AC in the Town Limits 929 11-06-23-3-001-002.001 - (R175/F2142) 930 PARCEL 1 931 Commence at the Southwest Corner of the Northwest 932 Quarter of the Southwest Quarter of Section 23, Township 19 933 North, Range 20 East, Elmore County, Alabama; Thence run North 934 2 degrees, 37 minutes, 2 seconds East, along the west line of 935 Section 23 a distance of 644.55 feet to an iron pin, said 936 point being the Point of Beginning; thence continue North 2 937 degrees, 37 minutes, 2 seconds East, along said section line a 938 distance of 248.02 feet to an iron pin; thence run South 83 939 degrees, 43 minutes, 45 seconds East a distance of 605.57 feet 940 to an iron pin on the west margin of a private gravel road; 941 thence run South 6 degrees, 47 minutes, 54 seconds East, along 942 the west margin of said road a distance of 205.24 feet to an 943 iron pin; thence run North 88 degrees, 0 minutes, 27 seconds 944 west a distance of 637.95 feet to the Point of Beginning. 945 The above-described property lies in the Northwest 946 Quarter of the Southwest Quarter of Section 23, Township 19 947 North, Range 20 East, Elmore County, Alabama, and contains 948 3.21 acres, more or less. 949 This description is taken from a survey dated August 950 31, 1989. 951 PARCEL 2

952 Commencing at the Southwest Corner of the Southwest



Quarter of the Southwest Quarter of Section 23, Township 19, Range 20, Elmore County, Alabama; thence run North a distance of 1540.55 feet to an iron post and the Point of Beginning of the tract of land to be described. Thence run East a distance of 722.50 feet to an iron post and the West right of way of a gravel road; thence run North 22 degrees, 0 minutes, 15 seconds West a distance of 245.61 feet to an iron post; thence run West a distance of 630.15 feet to an iron post; thence run South a distance of 239.50 feet to an iron post and the Point of Beginning of said parcel of land as described above containing 3.65 acres, more or less, and being located in Section 23, Township 19, Range 20 of Elmore County, Alabama.

PARCEL 3

Commencing at the Southwest Corner of the Southwest

Quarter of the Southwest Quarter of Section 23, Township 19,

Range 20; thence run North a distance of 1779.85 feet to an

iron post and the Point of Beginning of the tract of land to

be described. Thence run East a distance of 630.15 feet to an

iron post, and the West right of way of a gravel road; thence

run North 22 degrees, 0 minutes, 15 seconds West a distance of

103.55 feet to an iron post; thence run North 14 degrees West

a distance of 142.06 feet to an iron post; thence run West a

distance of 657.52 feet to an iron post; thence run South a

distance of 184.50 feet to an iron post and the Point of

Beginning of said parcel of land as described above containing

3.35 acres, more or less and being located in Section 23,

Township 19, Range 20 of Elmore County, Alabama.

The property herein conveyed is the same property



- 981 previously conveyed to the Grantors herein as shown on Roll
- 982 95, Frame 1596 in the office of the Judge of Probate for
- 983 Elmore County, Alabama. This conveyance is made in
- 984 satisfaction of that mortgage appearing at Roll 95, Frame 1598
- 985 in the office of the Judge of Probate for Elmore County,
- 986 Alabama.
- 987 **11-06-13-4-001-003.000 (2000/43099)**
- The Northwest quarter of the Southeast Quarter of
- 989 Section Thirteen (13), Township 19, Range 20. Also five acres
- on the West end of the South half of the SE 1/4 of the NE 1/4,
- 991 Sec. 13, Township 19, Range 20.
- Also, All that part of the North Half of the Southeast
- 993 quarter of the Northeast quarter, lying West of the Eclectic
- and Tallassee Highway, containing approximately Two (2) acres
- 995 more or less, in Section 13, Township 19, Range 20. All the
- above containing 47 acres more or less.
- 997 11-06-13-1-001-001.000 (P33/6246 LWT D/R)
- 998 Beginning at the southwest corner of the land on the
- 999 North Side of Tallassee and Eclectic Highway, originally the
- 1000 Double Bridge Road, running West along said Highway 100 feet;
- 1001 thence North 227 feet; thence East 100 feet to the line;
- 1002 thence South along said line 227 feet to the point of
- 1003 beginning. Being in the Northeast corner of the NW 1/4 of the
- 1004 NE 1/4 Section 13, Township 19, Range 20.
- 1005 11-06-23-2-001-008.007 (2022/66122)
- 1006 Parcel "A"
- 1007 Commence at the Northwest Corner of the Southwest
- 1008 Quarter of the Northwest Quarter of Section 23, Township 19



1009 North, Range 20 East, Elmore County, Alabama; thence East 1010 431.50 feet to a 1 1/4" open top pipe found at the True Point of Beginning of Parcel "A"; thence N90°00'00"E a distance of 1011 1012 320.07 feet to a set 5/8" rebar and cap; thence S00°00'00"W a 1013 distance of 213.38 feet to a set 5/8" rebar and cap; thence 1014 $855^{\circ}26'25''W$ a distance of 183.27 feet to a set 5/8'' rebar and 1015 cap; thence S89°59'21"W a distance of 198.80 feet to a 5/8" 1016 rebar and cap set on a point of curvature with the 1017 northeasterly right of way of Mocking Bird Lane (Paved, 60' ROW), from which a radial line bears S54°58'07"W; thence along 1018 1019 said curve to the left having a delta angle of 06°10'56" and a radius of 257.99 feet subtended by a chord of N38°07'21"W with 1020 a distance of 27.82 feet to a point of compound curvature; 1021 1022 thence along said curve having a delta angle of 08°18'28" and 1023 a radius of 1160.24 feet subtended by a chord of N45°22'03"W with a distance of 168.08 feet to a point of compound 1024 1025 curvature; thence along said curve having a delta angle of 1026 01°16'02" and a radius of 513.31 feet subtended by a chord of 1027 N50°09'18"W with a distance of 11.35 feet, from which a found 1028 1/2" rebar and cap (illegible) bears N45°50'09"E 2.43 feet; 1029 thence leaving said right of way, N45°50'09"E a distance of 1030 244.19 feet to the True Point of Beginning. Parcel "A" is situated in the Southwest Quarter of the 1031 1032 Northwest Quarter of Section 23, Township 19 North, Range 20 1033 East, Elmore County, Alabama, and contains 2.82 acres, more or 1034 less.

1035 According to a survey dated August 12, 2020, and prior deed reference of Rlpy 2020, Page 23959.





1038 PARCEL ONE

1045

1046

1047

1048

1049

1050

1051

1052

1053

1054

Beginning at the Northeast corner of the North East

Quarter (NE1/2) of the South West Quarter (SW1/2), Section 10,

Township 19, Range 20, and running South 150 feet for a

starting point; thence South 182 feet; thence West 45 feet;

thence North 182 feet; thence East 45 feet to the point of

beginning.

PARCEL TWO

Begin at the Northwest corner of the W.T. Colley lot as a point of beginning, thence due South 603 1/2 yards, thence due West to land line of Love Taunton, thence North along said land line to where said Taunton, J.A.J. Ingram, and Mrs. E.V. Real corner, thence East to point of beginning, being in all herein conveyed 20 acres more or less, and being in the West one-half (1/2) of the South East Quarter (SE 1/2) of Section 10, Township 19, Range 20, Elmore County, Alabama.

11-05-22-4-001-004.003 - (R218/F1529)

1055 Commence at an iron pin at the NW corner of the E 1/21056 of the SW 1/4 of the SE 1/4 of Section 22, T19N, R20E, Elmore 1057 County, Alabama; thence S 02 degrees 23' 25" E, 74.47 feet to 1058 an iron pin, said point being the point of beginning; thence S 1059 75 degrees 38' 14" E, 1064.83 feet to an iron pin on the west 1060 right of way of Alabama Highway No. 63, Claud Road, 60' R.O.W., thence S 21 degrees 53' 34" W, along said right of 1061 1062 way, 225.00 feet to an iron pin; thence leaving said right of way N 74 degrees 01' 01" W, 252.26 feet to an iron pin; thence 1063 N 65 degrees 56' 52" W, 768.06 feet to an iron pin; thence N 1064



1065 02 degrees 23' 25" W, 90.50 feet to the point of beginning.

The above-described property lies in the E 1/2 of the SW 1/4 of the SE 1/4 and the W 1/2 of the SE 1/4 of the SE 1/4 of the SE 1/4 of SE

11-06-23-2-001-004.000 - (2024/58702)

1070

1071 Commence at the NE corner of the NW 1/4 of the NW 1/41072 of Section 23, T19N, R20E, Elmore County, Alabama; thence 1073 South 00 deg 54 min 22 sec East a distance of 336.00 feet to a 1074 2" pipe and the Point of Beginning; thence South 89 deg 03 min 1075 36 sec West a distance of 829.20 feet to a 1/2" rebar capped 1076 Martin CA-563-LS; thence South 00 deg 07 min 03 sec East a 1077 distance of 167.70 feet to a 1/2" rebar (Martin) on the North 1078 Right of Way of Bellwood Drive (50' ROW); thence South 03 deg 1079 22 min 33 sec East a distance of 50.08 feet to a 1/2" rebar 1080 (Martin) on the South Right of Way of said Bellwood Drive; 1081 thence South 00 deg 07 min 03 sec East a distance of 389.58 1082 feet to a 1/2" rebar (Martin) on the North Right of Way of Bell Road (50° ROW); thence South 21 deg 20 min 14 sec West a 1083 1084 distance of 53.72 feet to a 1/2" rebar (Martin) on the South 1085 Right of Way of Bell Road (50" ROW); thence South 01 deg 05 1086 min 32 sec West a distance of 332.38 feet to a 1/2" rebar 1087 (Martin); thence South 89 deg 43 min 03 sec East a distance of 1088 859.76 feet to a 1/2" rebar capped Traylor; thence North 00 1089 deg 08 min 45 sec East a distance of 483.28 feet to a 1/2" 1090 rebar capped Burke; thence North 00 deg 20 min 44 sec West a 1091 distance of 263.70 feet to a 1" pipe; thence North 01 deg 52 1092 min 16 sec West a distance of 260.64 feet to a 2" pipe and the



- 1093 Point of Beginning. Said Parcel containing 19.31 acres more or
- less and lying in the NW 1/4 of the NW 1/4 of Section 23,
- 1095 T19N, R20E, Elmore County, Alabama.
- 1096 AND
- 1097 Lots 4, 8, and 15 of Bellwood Place Plat #1, as the
- same is recorded in the Office of the Judge of Probate of
- 1099 Elmore County, Alabama in Plat Book 32 at Page 53.
- 1100 11-05-15-1-001-010.000 (R102/F1761)
- Begin at the southeast corner of the Northeast Quarter
- of the Northeast Quarter of Section 15, Township 19 North,
- 1103 Range 20 East, Elmore County, Alabama; thence west along
- 1104 Quarter Section Line, 643.0 feet; thence North 437.0 feet to
- the southwest corner of Block 5, according to Plat of the Town
- of Eclectic, Alabama, as recorded in the Office of the Judge
- of Probate, Elmore County, Alabama, in Plat Book 2 at pages 56
- and 57; thence east 1548 feet along the south lines of Lot 1
- 1109 through 16 in Block 7 across an abandoned street and along the
- 1110 south lines of Lots 8 through 14 in Block 9 to the northeast
- 1111 corner of Lot 18, Block 9; thence South, 875.0 feet; thence
- 1112 west, 510.0 feet; thence north, 444.0 feet to a point on the
- 1113 south line of the Northwest Quarter of the Northwest of
- 1114 Section 14; thence west along said Quarter Section Line, 374.0
- 1115 feet to the point of beginning.
- The above-described property lies in the Northeast
- 1117 Quarter of the Northeast Quarter of Section 15, and the west
- 1118 Half of the Northwest Quarter of Section 14, all in Township
- 1119 19, North, Range 20 East, Elmore County, Alabama, and also a
- 1120 part of the Plat, Town of Eclectic, Alabama, as recorded in



- 1121 the Office of the Judge of Probate, Elmore County, Alabama, in
- 1122 Plat Book 2, at pages 56 and 57, which includes a portion of
- 1123 Block "P", "Q", "R" and "S", and also abandoned right of way
- of portions of Edwards Street, Howell Street and Church
- 1125 Street, and contains 20.8 acres, more or less.
- The above-described property as recorded in Deed Record
- 1127 R-33, page 245 in the Office of the Judge of Probate of Elmore
- 1128 County, Alabama, whether correctly described therein, or not.
- 1129 Except for a period of time from December 8, 1941, to December
- 1130 1, 1943, this property was held, used, claimed and assessed
- 1131 for taxes the above-described property.
- 1132 **11-06-14-4-001-020.004 (2024/16093)**
- 1133 Approx. 1.96 Ac All in Town Limits
- 1134 11-02-10-1-001-004.001 (2024/281331)
- Begin at an iron pin at the NW corner of Lot 1, Arron
- 1136 Park Plat 1, as recorded in the Office of the Judge of
- 1137 Probate, Elmore County, Alabama, in Plat Book 15, Page 104;
- thence North 01 degrees 22 minutes 47 seconds West, 149.68
- 1139 feet to an iron pin at the SW corner of Arron Park Road right
- of way; thence North 88 degrees 30 minutes 02 seconds East,
- along the South right of way of said Arron Park Road, 336.16
- feet to an iron pin; thence South 04 degrees 52 minutes 39
- seconds West, along the West right of way of said Arron Park
- 1144 Road, 151.01 feet to an iron pin at the NE corner of Lot 1 of
- the afore-mentioned plat; thence leaving said right of way,
- 1146 South 88 degrees 34 minutes 15 seconds West, along the North
- line of said Lot 1, 319.70 feet to the point of beginning.
- The above-described property lies in the SW 1/4 of the



- 1149 NE 1/4 of Section 10, T19N, R20E, Elmore County, Alabama, and 1150 contains 1.13 acres, more or less.
- 1152 PARCEL ONE:
- The East Half of the South Half of the Southeast
- 1154 Quarter of the Southeast Quarter of Section 10, Township 19,
- 1155 Range 20, containing 10 acres, more or less.
- The above legal description was taken from that certain
- 1157 Warranty Deed dated February 26, 1991, and recorded on Roll
- 1158 112 at Frame 440 in the Office of the Judge of Probate of
- 1159 Elmore County, Alabama, at Wetumpka, Alabama.
- 1160 Less and Except
- Begin at an iron pin at the intersection of the east
- line of Section 10, Township 19 North, Range 20 East, Elmore
- 1163 County, Alabama, and the north right of way of County Road No.
- 352, West Collins Street, 80' R.O.W.; thence North 87 deg. 47
- 1165 min. 49 sec. West, along said right of way, 100.00 feet to an
- 1166 iron pin; thence leaving said right of way, North 01 deg. 15
- min. 41 sec. East, 277.80 feet to an iron pin; thence North 87
- deg. 33 min. 03 sec. West, 375.00 feet to an iron pin; thence
- 1169 North 01 deg. 15 min. 41 sec. East, 320.00 feet to an iron
- 1170 pin; thence South 87 deg. 33 min. 03 sec. East, 475.00 feet to
- an iron pin on the east line of Section 10; thence South 01
- deg. 15 min. 41 sec. West, along said section line, 597.37
- 1173 feet to the point of beginning. The above described property
- 1174 lies in the South Half of the Southeast Quarter of the
- 1175 Southeast Quarter of Section 10, Township 19 North, Range 20
- 1176 East, Elmore County, Alabama, and contains 4.13 acres, more or



- 1177 less. The above legal description was taken dated June 21, 1178 1999 and recorded on Roll 227 at Frame 854 in the Office of 1179 the Judge of Probate in Elmore County, Alabama Wetumpka, 1180 Alabama. 1181 11-06-13-2-001-001.003 - (2023/21581)1182 Parcel 1 1183 Commence at the 1/2" Pipe purposed to be the SW corner 1184 of the NE1/4 of the NW 1/4 of Section 13, T19N, R20E, Elmore 1185 County, Alabama, thence South 00 deg 07 min 25 sec East a 1186 distance of 315.45 feet to a 1/2" pipe; thence South 00 deg 27 1187 min 45 sec West a distance of 205.69 feet to a1/2" rebar Martin CA-563-LS and the Point of Beginning; thence South 00 1188 1189 deg 06 min 51sec West a distance of 77.40 feet to a 1/2" 1190 capped rebar; thence South 00 deg 06 min 13 sec West a distance of 122.81 feet to a 1/2" rebar (Martin), thence South 1191 1192 89 deg 53 min 23 sec East a distance of 386.52 feet to a 1/2" 1193 rebar (Martin); thence North 36 deg 38 min 33 sec West a 1194 distance of 71.59 feet to a 1/2" rebar (Martin); thence North111 deg 06 min 20 sec West a distance of 145.55 feet to a 1195 1196 1/2" rebar (Martin); thence North 89 deg 52 min 24 sec West a 1197 distance of 315.39 feet to the Point of Beginning. Said parcel containing 1.56 Acres more or less lying in the SE1/4 of the 1198 1199 NW 1/4 of Section 13, T19N, R20E, Elmore County, Alabama. 1200 According to the survey dated May 3, 2023, hereto attached as 1201 Exhibit "A". 1202 11-06-14-4-001-011.00 - (2024/1334)1203 PARCEL 1
- Beginning at the 3/4" pipe marking the SW corner of Lot 1204



1205 12 of Green Acres Subdivision, First Addition, as recorded in 1206 Plat Book 5, Page 141, in the Office of the Judge of Probate 1207 of Elmore County, Alabama; thence along the East Right of Way 1208 of Hardin Street (50' ROW), North 01 deg 21 min 38 sec West a 1209 distance of 98.04 feet to a 1/2" rebar capped Martin CA-563-1210 LS; thence along said Right of Way of said road, North 01 deg 1211 14 min 41 sec West a distance of 49.90 feet to a 1/2" rebar 1212 (Martin); thence leaving said Right of Way of said road, North 1213 87 deg 12 min 07 sec East a distance 0f 197.90 feet to a 1/2" rebar (Martin); thence South 02 deg 06 min 09 sec East a 1214 1215 distance of 51.69 feet to a 1/2" rebar (Martin); thence South 02 deg 06 min 09 sec East a distance of 98.09 feet to a 1/2" 1216 1217 rebar (Martin); thence South 87 deg 44 min 28 sec West a 1218 distance of 199.90 feet to the Point of Beginning. 1219 Said Parcel containing 0.68 acres more or less and 1220

Said Parcel containing 0.68 acres more or less and being a portion of the undeveloped Right of Way of Pine Street as shown on said Green Acres, First Addition Plat, and lying in the SE 1/4 of Section 14, T19N, R20E, Elmore County, Alabama.

11-02-10-1-001-001.000 - (2008/56455)

1221

1222

1223

1224

1225 All my undivided 1/7 interest in and to the following 1226 described property:

Begin at an iron pin at the NE comer of Section 10,

TI9N, R20E, Elmore County, Alabama; thence South 01 degrees 10

minutes 45 seconds East, along the east line of Section 10,

3805.95 feet to an iron pin on the north right of way of

Alabama Highway No. 63, Kowaliga Road, 80' R.O.W.; thence

North 64 degrees 32 minutes 55 seconds West, along said right



1233 of way, 334.80 feet to an iron pin; thence leaving said right 1234 of way, North 25 degrees 27 minutes 05 seconds East, 134.66 1235 feet to an iron pin; thence North 64 degrees 32 minutes 55 1236 seconds West, 199.71 feet to an iron pin; thence South 25 1237 degrees 27 minutes 05 seconds West, 134.66 feet to an iron pin 1238 on the north right of way of the afore-mentioned road; thence 1239 North 64 degrees 32 minutes 55 seconds West, along said right 1240 of way, 628.38 feet to an iron pin; thence leaving said right 1241 of way, North 12 degrees 07 minutes 05 seconds East, 631.83 feet to an iron pin; thence North 01 degrees 08 minutes 55 1242 1243 seconds West, 2665.11 feet to an iron pin on the north line of Section 10; thence North 88 degrees 31 minutes 06 seconds 1244 1245 East, along said section line, 892.79 feet to the point of 1246 beginning.

The above-described property lies in the E 1/2 of the

NE 1/4 and the NE 1/4 of Section 10, T19N, R20E,

Elmore County, Alabama, and contains 73.96 acres, more or

less.

11-02-10-4-001-008.000 - (2019/65529)

1251

1252 As a point of beginning, commence at an iron stake on 1253 the North side of Highway 63 30 feet West of an electric line 1254 pole, thence run West along said Highway 63 149 feet or to the 1255 East side of Thornton dirt road (since paved and renamed Aaron 1256 Park Road), thence run Northerly along said East side of 1257 Thornton dirt road (since paved and renamed Aaron Park Road) to J.T. Thornton's South property line, thence east 149 feet, 1258 1259 thence Southerly to the point of beginning, situated on said 1260 above described plot of land being a one-five room dwelling





house which is conveyed herewith. All being in the West half of the SE 1/4 of Section 10, Township 19, Range 20.

The above described property being and intended to be that property conveyed on August 5, 1959, and recorded in Deed Book 128 at page 227 in the Probate Office of Elmore County.

The above described property on December 26, 1973, and recorded in Deed Card 3274, Page 48137 in the Probate Office of Elmore County.

29-11-02-10-4-001-014.700

1263

1264

1265

1266

1267

1268

1269

1284

1270 As a point of beginning, commence at the Southeast 1271 corner of J.R. Neighbors land, thence run East to an iron 1272 stake on the property line one yard to point of beginning, 1273 thence North to an iron stake, thence West to an iron stake, 1274 thence North to an iron stake on the south right of way of 1275 Highway 63, thence West along said right of way to Early 1276 Hornsby east property line, thence south along said Early 1277 Hornsby property line to the southeast corner of said line, 1278 thence West along the south line of Early Hornsby to J.R. Neighbors east property line, thence south along said property 1279 1280 line to the point of beginning. Being herein conveyed 25 1281 acres, more or less, and being in the West -half of the 1282 Southeast quarter, Section 10, Township 19 North, Range 20 1283 East.

11-02-10-4-001-011.00 - (180/577)

Commencing at the Northwest corner of the Southeast

quarter (SE 1/4) of Section 10, Township 19 North, Range 20

East, thence S 2°45'E 15 feet to the point of beginning of

land herein described; thence continue S 2°45'E 1798.4 feet to



an iron; thence N $86^{\circ}21'$ E 479.5 feet; thence N $2^{\circ}37'$ W 17351289 1290 feet; thence N 86°21'W 479.5 feet to the point of beginning. 1291 Described parcel of land containing 19.25 acres, more or less 1292 and all lying in the West half of the SE 1/4 of 10, Township 1293 19 N, Range 20 E. 11-02-03-2-001-001.00 - (2020/55955) 1294 1295 PARCEL 1: Tax Parcel Number 11-02-03-2-001-002.000; 1296 11-02-03-2-001-003.000; 11-02-03-2-001-001.000; 1297 11-02-03-2-001-001.700 1298 All that part of the South Half of the Northwest 1299 Quarter lying North of the Eclectic and Central Public Road; 1300 Also all that part of the Northwest Quarter of the Southwest 1301 Quarter lying North of the said Eclectic and Central Public 1302 Road, Less One (1) acre in the Northeast corner of the said 1303 Northwest Quarter of the Southwest Quarter belonging to the 1304 Union Congregational Church of Eclectic, also less and except 1305 two acres located in the South Half of the Northwest, 1306 described as follows: Commencing at a point of intersection of Eclectic and Central Public Road and East side of right of way 1307 1308 of the Gilliland Public Road and proceed thence Eastwardly 1309 binding on the North side of Eclectic Central Public Road 435 1310 feet to the Point of Beginning of the tract of land to be 1311 described - herein; thence North 300 feet; thence East 200 1312 feet; thence Southeast 144 feet; thence South 200 feet to the 1313 point of intersection with the North side of the right of way 1314 of the Eclectic Central Public Road; thence West, binding on 1315 the North side of the right of way of the Eclectic Central

Public Road, 300 feet to the Point of Beginning. All in

1316



- 1317 Section 3, Township 19, Range 20, Elmore County, Alabama. Deed
- 1318 Reference: Deed Book 147, Page 435
- 1319 **11-05-22-1-001-003.002 (2000/30403)**
- 1320 Commence at the NW corner of the NE 1/4 of the NE 1/4
- of Section 22, T19N, R20E, Elmore County, Alabama; thence
- 1322 South 01 degrees 19 minutes 59 seconds East, 891.60 feet to an
- iron pin, said point being the point of beginning thence North
- 1324 89 degrees 38 minutes 36 seconds East, 534.93 feet to an iron
- 1325 pin; thence South 37 degrees 47 minutes 02 seconds West,
- 1326 167.79 feet to an iron pin; thence South 85 degrees 51 minutes
- 1327 15 seconds West, 431.78 feet to an iron pin; thence North 00
- degrees 31 minutes 25 seconds West, 160.50 feet to the point
- 1329 of beginning.
- The above describe property lies in the NE 1/4 of the
- 1331 NE 1/4 of Section 22 T19N, R20E, Elmore County, Alabama, and
- 1332 contains 1.60 acres, more or less.
- 1333 **11-06-13-1-001-010.000 (2020/70976)**
- 1334 Commence at a fence comer post in concrete, being the
- 1335 center of Section 13, TI9N, R20E, Elmore County, Alabama;
- 1336 thence along existing fence, the following nine (9) calls: 1)
- 1337 N 03°15'59" E, 858.64 feet; 2) S 86°21'54" E, 452.67 feet; 3)
- 1338 N 01°22'20" E, 402.97 feet; 4) N 07°22'54" E, 67.47 feet; S) N
- 1339 25°01'15" E, 38.28 feet; 6) N 35°34'50" E, 229.74 feet; 7) S
- 1340 47°26'27" E, 257.24 feet; 8) N 39°24'45" E, 195.04 feet; 9) S
- 1341 $44^{\circ}32'00''$ E, 238.85 feet to an iron pin; thence N $47^{\circ}14'15''$ E,
- 1342 147.21 feel to an iron pin on the west right of way of County
- 1343 Road No. 44, Chana Creek Road, 80' R.O.W.; thence
- 1344 southeasterly, along said right of way and curve to the right,



1345 having a radius of 1927.07 feet, 164.07 feet, chord being S 1346 25°51' 04" E, 164.02 feet to the "PT" of said curve; thence S 1347 23°25'28" E, along said right of way, 96.64 feet to an iron 1348 pin; thence leaving said right of way, S 66°34'32" W, 100.00 1349 feet to an iron pin; thence S 22°53'35" E, 258.10 feet to an 1350 iron pin; thence N 02°46'33" E, 231.92 feet to an iron pin on 1351 the west right of way of the afore-mentioned road; thence S 1352 23°25'28" E, along said right of way, 22.65 feet to an iron 1353 pin in existing fence; thence leaving said right of way, S 02°46'33" W, along existing fence (more or less); 1189.38 feet 1354 1355 to an iron pin; thence N 87°14'50" W, along existing fence (more or less), 1340.35 feet to the point of beginning. The 1356 1357 above-described property lies in the W 1/2 of the NE 1/4 of 1358 Section 13, TISN, R20E, Elmore County, Alabama, and contains 1359 37.69 acres, more or less.

11-02-10-3-001-003.006 - (2021/105477)

1360

PARCEL IV 2009 Tax Parcel #11-02-10-3-001-003.006 &

1362 11-02-10-3-001- 003.706) Deed Reference: Roll 3, Frame 411

All that part of the North 603 feet of the Northeast

Quarter of the Southwest Quarter of Section 10, Township 19

North, Range 20 East, Elmore County, Alabama

Less and Except the following parcels: Less and Except

Parcel A: The East 210 yards of such North 603 feet. This less

and except parcel being 2009 Tax Parcel #11-02-10-3-001
001.000. Less and Except Parcel B: Begin at the Northwest

corner of the Northeast Quarter of the Southwest Quarter of

Section 10, Township 19, Range 20, run thence South along the

forty line, a distance of 466.7 feet, run thence in a



1373 Northeasterly direction in a straight line, to a point on the 1374 North forty line which is 128 feet East along said line from 1375 the Point of Beginning, run thence West along the forty line, 1376 a distance of 128 feet to the Point of Beginning of said 1377 excepted parcel. This Less and Except parcel being 2009 Tax 1378 Parcels 11-02-10-3-001- 003.000, 11-02-10-3-001-003.002, 1379 11-02-10-3-001-003.003, 11-02-10-3-001-003.004 and 1380 11-02-10-3-001-003.005. Less and Except Parcel C: Commence at 1381 the Northeast corner of the Northeast Quarter of the Southwest Quarter of Section 10, Township 19, Range 20, run thence West 1382 1383 along the Half section line, a distance of 630 feet to the Point of Beginning of the parcel herein to be described. From 1384 said Point of Beginning, continue thence West along said Half 1385 1386 section line, a distance of 420 feet, run thence Southerly and 1387 parallel to the East boundary line of said Northeast Quarter of the Southwest Quarter, a distance of 210 feet, run thence 1388 1389 East and parallel to said Half section line, a distance of 420 1390 feet to the North and South Half section line, run thence 1391 North along said Half section line, a distance of 210 feet to 1392 the Point of Beginning. Said excepted parcel contains two 1393 acres, more or less and, being 2009 Tax Parcel 1394 #11-02-10-3-001-003.001

11-06-14-3-001-020.000 - (2024/44052)

1395

Begin at an iron pin at the SE corner of the SW 1/4 of the SW 1/4 of Section 14, T19N, R20E, Elmore County, Alabama; thence North 89 degrees 34 minutes 10 seconds West, along the south line of Section 14, 209.42 feet to an iron pin; thence South 00 degrees 20 minutes 22 seconds West, 104.92 feet to an



1401 iron pin; thence North 89 degrees 47 minutes 48 seconds West, 1402 1007.60 feet to an iron pin on the east right of way of 1403 Alabama Highway No. 63. Claud Road, 60' R.O.W.; thence 1404 northeasterly along said right of way and curve to the right 1405 having a radius of 2521.95 feet, 218.46 feet, chord being 1406 North 08 degrees 23 minutes 35 seconds East, 218.39 feet to an 1407 iron pin; thence leaving said right of way, North 89 degrees 1408 16 minutes 02 seconds East, 210.08 feet to an iron pin; thence 1409 North 11 degrees 51 minutes 55 seconds East, 175.40 feet to an iron pin; thence North 89 degrees 17 minutes 20 seconds East, 1410 1411 944.14 feet to an iron pin on the east line of the SW 1/4 of the SW 1/4 of Section 14; thence South 00 degrees 50 minutes 1412 1413 29 seconds West, along 1/4 section line, 302.38 feet to the 1414 point of beginning.

The above-described property lies in the S 1/2 of the SW 1/4 of the SW 1/4 of Section 14, and the N 1/2 of the NW 1/4 of the NW 1/4 of Section 23, all in T19N, R20E, Elmore County, Alabama, and contains 9.51 acres, more or less, and is within the city limits of Eclectic Alabama.

11-06-13-2-001-001.005 - (2023/42854)

1420

1421 Commence at the1/2" Pipe purported to be the SW Corner 1422 of the NE 1/4 of the NW 1/4 of Section 13, T19N, R20E, Elmore 1423 County, Alabama; thence South 00 deg 08 min 00 sec East a 1424 distance of 315.54 feet to a 1/2" Pipe; thence South 00 deg 28 1425 min 39 sec West a distance of 205.59 feet to a 1/2" rebar 1426 Martin CA-563-LS; thence North 88 deg 40 min 20 sec East a 1427 distance of 137.01 feet to a 1/2" rebar (Martin) and the Point 1428 of Beginning; thence North 36 deg 13 min 43 sec East a



1429 distance of 294.07 feet to a 1/2" rebar (Martin); thence North 1430 40 deg 49 min 06 sec East a distance of 216.06 feet to a 1/2" 1431 rebar (Martin); thence North 50 deg 29 min 37 sec East a 1432 distance of 186.10 feet to a 1/2" rebar (Martin); thence North 1433 41 deg 55 min 50 sec East a distance of 63.59 feet to a 1/2" 1434 rebar (Martin); thence North 84 deg 37 min 56 sec East a 1435 distance of 101.72 feet to a 1/2" rebar (Martin); thence South 1436 29 deg 48 min 57 sec West a distance of 37.30 feet to a 1/2" 1437 rebar (Martin); thence south 21 deg 57 min 56 sec East a distance of 112.64 feet to a 1/2" rebar (Martin); thence south 1438 1439 60 deg 27 min 23 sec West a distance pf 153.18 feet to a 1/2" rebar (Martin); thence South 54 deg 57 min 44 sec West a 1440 1441 distance of 136.87 feet to a 1/2" rebar (Matin); thence South 1442 34 deg 59 min 34 sec West a distance of 352.61 feet to a 1/2" 1443 rebar (Martin); thence North 88 deg 45 min 23 sec West a distance of 178.46 feet to the Point of Beginning. Said parcel 1444 1445 containing 2.41 acres more or less lying in SE 1/4 of the NW 1446 1/4 of Section 13, T19N, R20E, Elmore County, Alabama. 1447 According to the survey dated July 14, 2023, hereto 1448 attached hereto. 1449 Along with the following non-exclusive easement for 1450 ingress, egress, and placement of utilities which shall run 1451 with the land and is described, to wit: 1452 An easement 60' in width for access and utilities with 1453 the West line more particularly described as follows: Commence 1454 at the 1/2" Pipe purported to be the SW Corner of the NE 1/4 of the NW 1/4 of Section 13, T19N, R20E, Elmore County, 1455

Alabama; thence South 00 deg 08 min 00 sec East a distance of

1456



1457 315.54 feet to a 1/2" Pipe; thence South 00 deg 28 min 39 sec 1458 West a distance of 205.59 feet to a 1/2" rebar Martin 1459 CA-563-LS and the Point of Beginning; thence North 00 deg 21 1460 min 52 sec East a distance of 283.10 feet; North 00 deg 07 min 1461 25 sec West a distance of 315.45 feet; thence North 00 deg 03 1462 min 57 sec East a distance of 408.25 feet; thence North 00 deg 1463 03 min 54 sec East a distance of 893.46 feet to a 1/2 Rebar 1464 (Martin) on the South Right of Way of Main Street (50' ROW) 1465 and the Point of Ending.

11-06-14-4-001-020.000 - (2024/16084)

1466

1467

1468

1469

1470

1471

1472

1473

1474

1475

1476

1477

1478

1479

1480

1481

1482

1483

1484

Approx. 14.84 Ac - All in Town Limits

11-06-14-4-001-020.002 - (2010/43580)

A parcel of land located in the Northeast Quarter of the Southeast Quarter of Section 14, Township 19 North, Range 20 East, Elmore County, Alabama, bring more particularly described as follows: For the POINT OF BEGINNING commence at the southeast corner of the said Northeast Quarter of the Southeast quarter; thence South 87 degrees 32'39" West and on the south boundary of the said Northeast Quarter of the Southeast Quarter, 397.94 feet to an iron pin on the east margin of North College Street; thence North 22 degrees 47'15" West and on said east margin, 403.72 feet to an iron pipe; thence North 65 degrees 13'48" East, 208.49 feet to an iron pipe; thence North 23 degrees 43'58" West 209.06 feet to an iron pipe; thence North 87 degrees 32'39" East, 420.31 feet to a capped rebar on the east boundary of the said Northeast Quarter of the Southeast Quarter; thence South 02 degrees 32'00" East and on said boundary, 652.53 feet to the POINT OF





1485 BEGINNING, said point being marked with an iron pipe 1486 As shown on a certain survey dated April 25, 1995. 11-02-10-2-001-007.003 - (2020/9247) 1487 1488 Commence at a 1/2" capped rebar found (Burke) at the 1489 intersection of the South Line of NW 1/4 of Section 10, T10N, 1490 R20E, Elmore County, Alabama and the Easterly Right of Way (80 1491 feet in- width) of Alabama Highway 170 (Georgia Road); thence 1492 leaving said Easterly right of way run N 86 deg. 21'35" W, a 1493 distance of 86.74 feet to a 1" open top pipe found on the 1494 Westerly Right of Way of said Alabama Highway 170; thence run 1495 N 23 deg. 25'17" E, along said Right of Way, a distance of 1496 106.52 to a 1/2" rebar found: Thence continue along said Right 1497 of Way N 23 deg. 42'57" E, a distance of 305.55 feet to a 1/2" 1498 capped rebar found (Hayden), said rebar being the Point of 1499 Beginning; Thence leaving said Right of Way run N 74 deg. 1500 52'30" W, a distance of 118.66 feet to a 1/2" capped rebar set 1501 (CA-1037); thence run N 61 deg. 15'28" W, a distance of 237.42 1502 feet to a 1/2" capped rebar found (Hayden); thence run S 65 deg. 47'09" E, a distance of 353.85 feet to the Point of 1503 1504 Beginning. 1505 The above described parcel of land lies in the NW 1/4 1506 of Section 10, T19N, R20E, Elmore County, Alabama and contains 1507 0.08 acres, more or less. Description taken from survey dated 1508 October 21, 2019. 1509 11-02-10-4-001-014.000 - (2022/48740)1510 Commence at a 1/2-inch rebar found at the Southeast

Commence at a 1/2-inch rebar found at the Southeast

Corner of the Southwest 1/4 of the Southeast 1/4 of Section

1512 10, TI9N, R20E, Elmore County, Alabama; thence run North 01



- 1513 deg. 23 min. 17 sec. West, 337.89 feet to a 1/2-inch rebar 1514 found at the Northeast Comer of the property recorded on Roll 1515 94, Frame 1531 in the office of the Judge of Probate of Elmore 1516 County, Alabama, said rebar being the Point of Beginning; 1517 thence run North 89 deg. 38 min. 26 sec. West, 369.92 feet 1518 along the North line of said Recorded Deed to a 1/2-inch rebar 1519 found at the Northwest Comer of said Recorded Deed; thence run 1520 North 01 deg. 41 min. 45 sec. East, 47.00 feet to a 1/2-inch 1521 capped rebar set (CA-1037); thence run North 88 deg. 01 min. 1522 23 sec. East, 368.02 feet to a 1/2-inch capped rebar set 1523 (CA-1037); thence run South 00 deg. 39 min. 55 sec. East,
- The above-described property lies in the Southwest 1/4 of the Southeast 1/4 of Section 10, TI9N, R20E, Elmore County, Alabama, and contains 0.46 acres, more or less, according to the survey dated May 25, 2022.

11-06-14-3-001-022.033 - (2022/48740)

Lot 9, River Stone Plat No. 2, as the same is recorded in the Office of the Judge of Probate, Elmore County, Alabama, in Plat Book 26, Page 14.

11-06-14-4-001-017.001 - (R78/F271)

62.00 feet to the Point of Beginning.

1524

1529

1533

Commence at the Southeast Corner of the Southwest

Quarter of the Southeast Quarter of Section 14, Township 19

North, Range 20 East, and run thence West along the Section

line a distance of 337 feet, thence North 1 deg. 00 min. West

a distance of 377.7 feet to the point of beginning. From said

point of beginning run thence North 1 deg. 00 min. West a

distance of 285 feet, thence South 86 deg. 10 min. West a



1541 distance of 245 feet, thence South 1 deg. 00 min. East a 1542 distance of 285 feet, thence North 86 deg. 10 min. East a 1543 distance of 245 feet to the point of beginning. Said parcel of 1544 land lies in the Southeast Quarter of Section 14, Township 19 1545 North, Range 20 East, and contains 1.6 acres, more or less. 1546 11-05-22-1-001-004.005 - (2017/10593)1547 BEGIN AT A 1/2" REBAR (BURKE) PURPORTED TO BE THE SE 1548 CORNER OF THE SW 1/4 OF THE SE 1/4 OF SECTION 15, T19N, R20E, 1549 ELMORE COUNTY, ALABAMA; THENCE NORTH 03 DEG 03 MIN 26 SEC WEST 1550 A DISTANCE OF 181.89 FEET TO A 1/2" REBAR (S.D .MARTIN, 1551 11726); THENCE CONTINUE NORTH 03 DEG 03 MIN 26 SEC WEST A 1552 DISTANCE OF 25.00 FEET TO A POINT IN THE CENTER OF A BRANCH 1553 AND THE POINT OF BEGINNING; THENCE ALONG THE CENTER OF SAID 1554 BRANCH THE FOLLOWING (11) CHORDS: (1) SOUTH 70 DEG 59 MIN 11 1555 SEC WEST, 50.68 FEET,; (2) SOUTH 42 DEG 08 MIN 28 SEC WEST, 1556 107.85 FEET, (3) SOUTH 46 DEG 36 MIN 02 SEC WEST, 59.63 FEET, 1557 (4) SOUTH 60 DEG 24 MIN 36 SEC WEST, 17.02 FEET, (5) SOUTH 06 DEG 40 MIN 58 SEC WEST, 65.93 FEET, (6) SOUTH 44 DEG 35 MIN 18 1558 SEC WEST, 70.00 FEET, (7) SOUTH 49 DEG 10 MIN 07 SEC WEST, 1559 1560 48.43 FEET, (8) NORTH 78 DEG 38 MIN 56 SEC WEST, 30.38 FEET, 1561 (9) NORTH 70 DEG 47 MIN 28 SEC WEST, 49.36 FEET, (10) SOUTH 11 DEG 38 MIN 21 SEC EAST, 44.29 FEET; (11) SOUTH 39 DEG 51 MIN 1562 1563 11 SEC WEST, 54.82 FEET, THENCE LEAVING SAID CENTER OF SAID 1564 BRANCH NORTH 40 DEG 18 MIN 03 SEC WEST A DISTANCE OF 20.00 1565 FEET TO A 1/2" REBAR (MARTIN); THENCE CONTINUE NORTH 40 DEG 18 1566 MIN 03 SEC WEST A DISTANCE OF 683.10 FEET TO A 1/2" REBAR 1567 (MARTIN) ON THE EAST RIGHT OF WAY OF OLD SALEM ROAD (60' ROW);

THENCE ALONG SAID RIGHT OF WAY OF SAID ROAD ALONG A CURVE TO

1568



1569	THE LEFT WITHA RADIUS OF 792.58 FEET AND A CHORD OF SOUTH 41
1570	DEG 03 MIN 35 SEC WEST A DISTANCE OF 60.69 FEET TO A 1/2"
1571	REBAR (MARTIN); THENCE LEAVING SAID RIGHT OF WAY OF SAID ROAD
1572	SOUTH 40 DEG 18 MIN 03 SEC EAST A DISTANCE OF 668.58 FEET TO A
1573	1/2" REBAR (MARTIN); THENCE CONTINUE SOUTH 40 DEG 18 MIN 03
1574	SEC EAST A DISTANCE OF 24.56 FEET TO THE CENTER OF A BRANCH;
1575	THENCE ALONG THE CENTER OF SAID BRANCH THE FOLLOWING (12)
1576	CHORDS; (1) SOUTH 51 DEG 54 MIN 66 SEC WEST, 8.80 FEET; (2)
1577	SOUTH 86 DEG 20 MIN 06 SEC WEST, 35.52 FEET, (3) SOUTH 78 DEG
1578	40 MIN 47 SEC WEST, 93.28 FEET; (4) NORTH 88 DEG 09 MIN 14 SEC
1579	WEST, 62.11 FEET; (5) SOUTH 10 DEG 24 MIN 10 SEC WEST, 34.73
1580	FEET; (6) SOUTH 67 DEG 12 MIN 20 SEC WEST, 74.90 FEET; (7)
1581	SOUTH 61 DEG 50 MIN 29 SEC WEST, 60.88 FEET, (8) SOUTH 40 DEG
1582	31 MIN 05 WEST, 92.80 FEET, (9) SOUTH 71 DEG 10 MIN 56 SEC
1583	WEST, 48.32 FEET, (10) SOUTH 58 DEG 05 MIN 24 SEC WEST, 84.61
1584	FEET, (11) SOUTH 25 DEG 27 MIN 04 SEC WEST, 38.38 FEET, (12)
1585	SOUTH 32 DEG 46 MIN 04 SEC WEST, 29.58 FEET; THENCE LEAVING
1586	SAID CENTER OF SAID BRANCH SOUTH 50 DEG 58 MIN 54 SEC EAST A
1587	DISTANCE OF 18.28 FEET TO A 1/2" REBAR (MARTIN); THENCE
1588	CONTINUE SOUTH 50 DEG 58 MIN 54 SEC EASTA DISTANCE OF 145.89
1589	FEET TO A 1/2" REBAR (MARTIN); THENCE SOUTH 71 DEG 15 MIN 05
1590	SEC EAST A DISTANCE OF 457.53 FEET TO A 1/2" REBAR (MARTIN);
1591	THENCE SOUTH 72 DEG 22 MIN 36 SEC EAST A DISTANCE OF 481.67
1592	FEET TO A 1/2" REBAR; THENCE NORTH 03 DEG 23 MIN 39 SEC WEST A
1593	DISTANCE OF 891.77 FEET TO THE POINT OF BEGINNING. SAID PARCEL
1594	CONTAINING 13.80 ACRES MORE OR LESS AND LYING IN THE SW 1/4 OF
1595	THE SE 1/4 OF SECTION 15 AND THE NW 1/4 OF THE NE 1/4 OF
1596	SECTION 22, T19N, R20E, ELMORE COUNTY, ALABAMA.





11-02-10-3-001-003.011 - (2007/77534)

Begin at the Northeast corner of the Northeast Quarter of the Southwest Quarter of Section 10, Township 19 North, Range 20 East; thence South 1 deg. 00 min. East along One Half Section Line 630 feet; thence North 87 deg. 02 min. West 420 feet; thence South 1 deg. 00 min. East 510 feet; thence South 87 deg. 02 min. East 420 feet; thence North 1 deg. 00 min. West 510 feet to Point of Beginning. This parcel of land containing 4.91 acres, more or less.

Also, a non-exclusive easement for ingress and egress 50 feet in width, extending Westerly of even width from the Northwest corner of the above described lot to the West line of said Northeast Quarter of the Southwest Quarter of said Section 10, and thence in a Northerly direction along a presently existing fifty feet wide easement, as presently located, to an easement along the North line of said Northeast Quarter of the Southwest Quarter; thence Westerly along said easement, as presently located, and being a fifty feet wide easement, to the East line of Alabama Highway No. 170 (Georgia Paved Road). The easement herein granted is to be used by grantors herein, and their heirs and assigns, grantee herein, and her heirs and assigns, and all other adjoining property owners, their heirs, invitees and assigns.

11-05-22-1-001-002.003 - (2018/6604)

Commence at an iron pin at the Northwest Corner of the Northeast Quarter of Section 22,

Township 19 North, Range 20 East, Elmore County, Alabama;

thence South 01 deg. 19 min. 07 sec. East, along Quarter



- 1625 section line, 331.35 feet to an iron pin; thence South 83 deg. 1626 12 min. 02 sec. East, 361.00 feet to an iron pin, said point 1627 being the Point of Beginning; thence continue South 83 deg. 12 1628 min. 02 sec. East, 431.37 feet to an iron pin; thence South 88 1629 deg. 46 min. 16 sec. East, 600.86 feet to an iron pin on the 1630 West right of way of Alabama Highway No. 63, Claud Road, 60' 1631 R.O.W.; thence South 00 deg. 34 min. 51 sec. West, along said 1632 right of way, 205.59 feet to an iron pin; thence leaving said right of way, South 89 deg. 42 min. 40 sec. West, 991.11 feet 1633 to an iron pin; thence North 07 deg. 26 min. 47 sec. West, 1634 1635 276.87 feet to the Point of Beginning. 1636 The above-described property lies in the Northeast 1637 Quarter of the Northeast Quarter of Section 22, and the 1638 Northwest Quarter of the Northwest Quarter of Section 23, all 1639 in Township 19 North, Range 20 East, Elmore County, Alabama, 1640 and contains 5.27 acres, more or less. 1641 SUBJECT TO A 20-FOOT-IN-WIDTH INGRESS/EGRESS AND 1642 UTILITY EASEMENT OVER AND ACROSS SAID PROPERTY: 1643 Commence at an iron pin at the Northwest Corner of the 1644 Northeast Quarter of the Northeast Quarter of Section 22, 1645 Township 19 North, Range 20 East, Elmore County, Alabama; 1646 thence South 01 deg. 19 min. 07 sec. East, along Quarter 1647 section line, 331.35 feet to an iron pin; thence South 83 deg.
- 1648 12 min. 02 sec. East, 361.00 feet to an iron pin; thence South
- 1649 07 deg. 26 min. 47 sec. East, 276.87 feet to an iron pin, said
- point being the Point of Beginning; thence North 89 deg. 42
- 1651 min. 40 sec. East, 437.05' feet; thence North 64 deg. 15 min.
- 1652 30 sec. East, 162.17 feet; thence North 44 deg. 49 min. 06



- 1653 sec. East, 103.29 feet; thence North 70 deg. 45 min. 56 sec.
- 1654 East, 60.07 feet; thence South 85 deg. 56 min. 18 sec. East,
- 1655 280.59 feet to a point on the West right of way of Alabama
- 1656 Highway No. 63, Claud Road.
- 1657 **11-01-12-4-001-002.000 (2022/18582)**
- 1658 PARCEL I (DEED REF: R170, PAGE 617)
- 1659 The North Half of the Southwest Quarter of the
- 1660 Southeast Quarter, containing 20 acres, more or less. Also,
- 1661 two acres in the Southeast corner of the West Half of the
- 1662 Northwest Quarter of the Southeast Quarter, described as
- 1663 follows: Beginning at a point 10 chains West of the Southeast
- 1664 corner of the Northwest Quarter of the Southeast Quarter
- 1665 (being the southeast corner of the West Half of the Northwest
- 1666 Quarter of the Southeast Quarter) running North 6.32 chains,
- 1667 thence West 3.16 chains, thence South 6.32 chains to the
- 1668 quarter section line, thence East along the quarter section
- line 3.16 chains to the point of beginning.
- 1670 All of the above described lands lying and being
- 1671 situated in Section 12, Township 19, Range 20, Elmore County,
- 1672 Alabama, and containing in the aggregate 22 acres, more or
- 1673 less.
- 1674 PARCEL II (DEED REF: R139, PAGE 471)
- Thirteen and one half acres of land, more or less,
- 1676 being the East Half of the Northwest Quarter of the Southeast
- 1677 Quarter, less six and one half acres off of the South side
- 1678 thereof, situated in Section Twelve, Township Nineteen, and
- 1679 Range Twenty, in Elmore County, in State of Alabama.
- 1680 11-06-13-1-001-008.000 (2021/16414)



1681 Commence at the 1/2" pipe purported to be the SW corner 1682 of the NE 1/4 of the NW 1/4 of Section 13; T19N, R20E, Elmore 1683 County, Alabama; thence South 00 deg 07 min 25 sec East a 1684 distance of 315.45 feet to a 1/2" pipe; thence South 00 deg 21 1685 min 52 sec West a distance of 283.10 to a 1/2" capped rebar; 1686 thence South 00 deg 05 min 56 sec West a distance of 240.77 1687 feet to a 1/2" rebar capped Martin CA-563-LS; - thence South 1688 00 deg 19 min 24 sec East a distance of 406.45 feet to a 1" 1689 crimped top pipe on the East Right of Way of South Ann Street 1690 (60' ROW); thence along said Right of Way of said road, along 1691 a curve to the right, said curve having a radius of 8220.84 feet and a chord of South 29 deg 34 min 33 sec East a distance 1692 1693 of 112.94 feet to a 1/2" rebar (Martin) and the Point of 1694 Beginning; thence leaving said Right of Way of said road, 1695 North 35 deg 24 min 31 sec East a distance of 210.44 feet to a 1/2" rebar (Martin); thence North 64 deg 54 min 21 sec East a 1696 distance of 152.56 feet to a 1/2" rebar (Martin); thence South 1697 1698 37 deg 40 min 45 sec East a distance of 157.13 feet to a 1/2"1699 rebar (Martin); thence North 58 deg 00 min 49 sec East a 1700 distance of 156.83 feet to a 1/2" rebar (Martin); thence North 1701 75 deg 12 min 52 sec East a distance of 86.44 feet to a 1/2" 1702 rebar (Martin); thence North 39 deg 28 min 17 sec West a 1703 distance of 341.49 feet to a 1/2" rebar (Martin); thence North 1704 10 deg 48 min 14 sec West a distance of 143.82 feet to a 1/2" 1705 rebar (Martin); thence North 36 deg 38 min-33 sec West a 1706 distance of 71.59 feet to-a;1/2" rebar (Martin): thence North 11 deg 06 min 17 sec West a distance of 145.61 feet to a 1/2" 1707 1708 rebar (Martin); thence North 34 deg 59 min 57 sec East a



```
1709
       distance of 352.57 feet to a 1/2" rebar (Martin); thence North
1710
       54 deg 57 min 44 sec East a distance of 136.87 feet to a 1/2"
1711
       rebar (Martin); thence North 60 deg 27 min 23 sec East a
       distance of 153.18 feet to a 1/2" rebar (Martin); thence North
1712
1713
       21 deg 57 min 56 sec West a distance of 112.64 feet to a 1/2"
1714
       rebar (Martin); thence North 29 deg 48 min 57 sec East a
1715
       distance of 37.30 feet to a 1/2" rebar (Martin); thence South
1716
       77 deg 44 min 08 sec East a distance of 79.46 feet to a 1/2"
1717
       rebar (Martin); thence South 53 deg 35 min 24 sec East a
       distance of 96.62 feet to a 1/2" rebar (Martin); thence South
1718
       39 deg 43 min 47 sec East a distance of 53.25 feet to a 1/2"
1719
1720
       rebar (Martin); thence South 11 deg 06 min 58 sec East a
       distance of 66.25 feet to a 1/2" rebar (Martin); thence South
1721
1722
       36 deg 29 min 57 sec West a distance of 51.93 feet to a 1/2"
1723
       rebar (Martin); thence South 72 deg 35 min 08 sec West a
       distance of 107.37 feet to a 1/2" rebar (Martin); thence South
1724
1725
       39 deg 22 min 58 sec West a distance of 131.09 feet to a 1/2"
1726
       rebar (Martin); thence South 06 deg 30 min 20 sec East a
1727
       distance of 151.67 feet to a 1/2" rebar (Martin); thence North
1728
       74 deg 25 min 05 sec East a distance of 363.46 feet to a 1/2"
1729
       rebar (Martin); thence South 66 deg 33 min 33 sec East a
1730
       distance of 132.16 feet to a 1/2" rebar (Martin); thence South
1731
       08 deg 58 min 25 sec East a distance of 42.45 feet to a 1/2"
1732
       rebar (Martin); thence South 25 deg 16 min 16 sec West a
1733
       distance of 92.81 feet to a 1/2" rebar (Martin); thence North
       84 deg 38 min 06 sec East a distance of 78.92 feet to a 1/2"
1734
       rebar (Martin); thence North 23 deg 52 min 53 sec East a
1735
1736
       distance of 189.74 feet to a 1/2" rebar (Martin); thence North
```



- 1737 15 deg .01 min 36 sec West a distance of 425.60 feet to a 1/2" 1738 rebar (Martin); thence North 07 deg 53 min 53 sec East a distance of 310.79 feet to a 1/2" rebar (Martin); thence South 1739 1740 89 deg 35 min 33 sec East a distance of 329.80 feet to a 1/2" 1741 rebar (Martin); thence South 32 deg 48 min 41 sec West a 1742 distance of 169.57 feet to a 1/2" pipe; thence South 32 deg 49 1743 min 22 sec West a distance of 229.89 feet to a 1/2" capped 1744 rebar; thence South 22 deg 15 min 29 sec West a distance of 1745 38.28 feet to a 1/2" capped rebar; thence South 04 deg 37 min 08 sec West a distance of 67.47 feet to a 1/2" capped rebar; 1746 1747 thence South 01 deg 34 min 59 sec East a distance of 403.27 feet to a 1/2" rebar capped Burke 16670; thence North 89 deg 1748 1749 05 min 50 sec West a distance of 454.04 feet to a 1/2" rebar 1750 (Burke); thence South 00 deg 22 min 20 sec West a distance of 1751 858.67 feet to a steel post; thence South 88 deg 12 min 32 sec West a distance of 366.34 feet to a 1/2" rebar (Burke); thence 1752 1753 North 89 deg 59 min 52 sec West a distance of 927.25 feet to 1754 the Point of Beginning. Said Parcel containing 34.68 acres 1755 more or less and lying in the NW 1/4 of Section 13, TI9N, 1756 R20E, Elmore County, Alabama. 1757 According to Survey dated February 13, 2021. 1758 11-06-14-3-001-022.000 - (2023/52376)1759 Lot 14 according to the Administrative Subdivision Plat 1760 of Riverstone Plat 5 as the same appears of record in the
- Lot 14 according to the Administrative Subdivision Plat
 of Riverstone Plat 5 as the same appears of record in the
 Office of the Judge of Probate of Elmore County, Alabama in
 Plat Book 30, Page 13.
- 1763 This conveyance is subject to all covenants,
 1764 restrictions, reservations, easements, and/or rights-of-way



appearing of record, which affect title to the above-described property. This conveyance further subject to the terms of that agreement dated April 11, 2022 with the Town of Eclectic for construction and installation of a sewer line along the lot lines of the above-described property.

11-06-14-3-001-039.000 - (2002/12628)

1770

1771 Begin at an iron pin at the SW comer of the SE 1/4 of 1772 the SW 1/4 of Section 14, T. 19 N, R. 20 E., Elmore County, 1773 Alabama; thence North 00 degrees 45' 06" East 301.55 feet to 1774 an iron pin; thence North 00 degrees 17'07" East 364.26 feet 1775 to an iron pin; thence South 89 degrees 27'49" East 231.18 1776 feet to an iron pin; thence South 00 degrees 32'11" West 1777 246.48 feet to an iron pin; thence South 88 degrees 59'07" 1778 East 680.42 feet to an iron pin; thence North 01 degree 00'53" 1779 East 58.58 feet to an iron pin; thence South 88 degrees 59'07" 1780 East 360.00 feet to an iron pin on the west right of way of 1781 County Road No. 69, Fleahop Road, 60'R.O.W.; thence South 00 1782 degrees 17'08" East, along said right of way 197.68 feet to an iron pin; thence leaving said right of way North 88 degrees 1783 1784 24'44" West 604.50 feet to an iron pin; thence South 03 1785 degrees 12'42" West 113.19 feet to an iron pin; thence South 1786 00 degrees 08'01 " East 160.00 feet to an iron pin; thence 1787 South 89 degrees 32°46" West 666.04 feet to the point of 1788 beginning.

The above-described property lies in the SE 1/4 of the SW 1/4 of Section 14, T. 19 N., R. 20 E., Elmore County,
Alabama, and contains 10.00 acres, more or less, according to survey dated March 18, 1999.



- 1793 **11-06-23-2-001-004.712 (2024/60663)**
- 1794 Lot 11 Bellwood Place Plat #1, as the same is recorded
- in the Office of the Judge of Probate of Elmore County,
- 1796 Alabama in Plat Book 32 at Page 53
- 1797 **11-02-10-2-001-007.00 (2020/9247)**
- 1798 Commence at a 1/2" capped rebar found (Burke) at the
- intersection of the South Line of NW 1/4 of Section 10, T19N,
- 1800 R20E, Elmore County, Alabama and the Easterly Right of Way (80
- 1801 feet in-width) of Alabama Highway 170 (Georgia Road); thence
- 1802 leaving said Easterly right of way run N 86 deg. 21'35" W, a
- 1803 distance of 86.74 feet to a 1" open top pipe found on the
- 1804 Westerly Right of Way of said Alabama Highway 170; thence run
- 1805 N 23 deg. 25'17" E, along said Right of Way, a distance of
- 1806 106.52 to a 1/2" rebar found: Thence continue along said Right
- 1807 of Way N 23 deg. 42'57" E, a distance of 305.55 feet to a 1/2"
- 1808 capped rebar found (Hayden), said rebar being the Point of
- 1809 Beginning; Thence leaving said Right of Way run N 74 deg.
- 1810 52'30" W, a distance of 118.66 feet to a 1/2" capped rebar set
- 1811 (CA-1037); thence run N 61 deg. 15'28" W, a distance of 237.42
- 1812 feet to a 1/2" capped rebar found (Hayden); thence run S 65
- 1813 deg. 47'09" E, a distance of 353.85 feet to the Point of
- 1814 Beginning.
- 1815 The above described parcel of land lies in the NW 1/4
- 1816 of Section 10, T19N, R20E, Elmore County, Alabama and contains
- 1817 0.08 acres, more or less. Description taken from survey dated
- 1818 October 21, 2019.
- 1819 11-02-10-2-001-010.000 (2010/28918)
- 1820 Commence at the SE corner of the NW 1/4 of Section 10,



1821 T19N, R20E, Elmore County, Alabama; thence South 88 degrees 54 1822 minutes 34 seconds West, along 1/2 section line, 191.01 feet 1823 to an iron pin, said point being the POINT OF BEGINNING:; 1824 thence continue S 88°54'34" W, along 1/2 section line, 1182.78 1825 feet to a fence corner post on the east right of way of Alabama Highway No. 170, Georgia Road, 80' R.O.W.; thence 1826 1827 northeasterly, along said right of way, chord being North 23 1828 degrees 20 minutes 36 seconds East, 1191.74 feet to a fence 1829 corner post on the south right of way of Georgia Road Cut-Off, paved county road; thence South 41 degrees 18 minutes 24 1830 1831 seconds East, along said right of way, 48.35 feet to an iron pin; thence leaving said right of way, South 01 degrees 28 1832 1833 minutes 42 seconds East, 610.00 feet to an iron pin; thence 1834 North 89 degrees 15 minutes 00 seconds East, 309.43 feet to an 1835 iron pin; thence South 13 degrees 11 minutes 44 seconds East, 1836 221.71 feet to an iron pin; thence South 46 degrees 38 minutes 1837 34 seconds East, 183.00 feet to an iron pin; thence South 62 1838 degrees 32 minutes 53 seconds East, 191.15 feet to the point 1839 of beginning. 1840 The above-described property lies in the S1/2 of the 1841 NW1/4 of Section 10, T19N, R20E, Elmore County, Alabama, and contains 11.07 acres, more or less, according to survey dated 1842 1843 February 23, 2005. 1844 Together with all of our rights, title, and interest in 1845 and to the following described proper DESCRIPTION OF 20 1846 FOOT-IN-WIDTH INGRESS/EGRESS EASEMENT: Commence at an iron pin at the SW corner of Lot 3 according to the Plat of Kowaliga 1847

View as recorded in Plat Book 15 at page 57 in the Office of

1848



1849 the Judge of Probate of Elmore County, Alabama; thence North 1850 13 degrees 11 minutes 44 seconds West, along the west line of 1851 said lot, 133.20 feet to the POINT OF BEGINNING:; thence 1852 continue North 13 degrees 11 minutes 44 seconds West, along 1853 said lot line, 21.07 feet; thence North 58 degrees 28 minutes 38 seconds East, 49.80 feet; thence North 46 degrees 46 1854 1855 minutes 03 seconds East, 119.13 feet to a point on the west 1856 right of way of Alabama Highway No. 63, Kowaliga Road, 80' 1857 R.O.W.; thence southeasterly along said right of way and curve to the left, having a radius of 1269.45 feet, 20.08 feet, 1858 1859 chord being South 38 degrees 10 minutes 36 seconds East, 20.08 feet; thence leaving said right of way, South 46 degrees 46 1860 1861 minutes 03 seconds West, 119.41 feet; thence South 58 degrees 1862 28 minutes 38 seconds West, 58.47 feet to the point of 1863 beginning.

11-02-10-3-001-003.013 - (2022/60408)

1864

1865

1866

The Land referred to herein below is situated in the County of ELMORE, State of AL, and is described as follows:

1867 Commence at a 1/2" capped rebar found (#23431) at the 1868 SW corner of Lot 1 of Kowaliga View Subdivision as recorded in 1869 the Office of the Judge of Probate of Elmore County in Plat 1870 Book 15, Page 57, said rebar is also on the North line of the 1871 SW 1/4 of Section 10, T19N, R20E, Elmore County, Alabama; 1872 thence run S 89°39'12"'W, along 1/2 Section line, a distance 1873 of 442.78 feet to a 1/2" capped rebar set (CA-1037) said rebar 1874 being the point of beginning; thence run S 01°25'49"E, a 1875 distance of 300.00 feet to a 1/2" capped rebar set (CA-1037); 1876 thence run N 84°00100"W, a distance of 265.88 feet to a 1/2"





capped rebar set (ca-1037); thence run N 25°4-6127"w, a

distance of 130.00 feet to a 1/2" capped rebar set (ca-1037);

thence run N 08°00'30"w, a distance of 154.53 feet to a 1/2"

capped rebar set (ca-1037) on said north line of the SW 1/4 of section 10; thence run N 89°391.2"e, along 1/2 section line, a

distance of 335.00 feet to the point of beginning.

The above described property lies in the NE 1/4 of the SW 1/4 of section 10, T19N, R20E, Elmore County, Alabama and contains 2.02 acres, more or less.

Description of 50 feet in width ingress/egress 1886 1887 easement: Commence at a 1/2" capped rebar found (#23431) at the SW corner of LOT 1 of Kowaliga View Subdivision as 1888 1889 recorded in the Office of the Judge of Probate of Elmore 1890 County in Plat Book 15, Page 57, said rebar is also on the 1891 north line of the SW 1/4 of Section 10, T19N, R20E, Elmore County, Alabama; thence run S 891139'12"W, along 1/2 section 1892 1893 line, a distance of 777.78 feet to a 1/2" capped rebar set 1894 (ca-1037) at the NW corner of the above described parcel of 1895 land, said rebar being the point of beginning; thence run S 08°00'30"E, along the west line of said parcel, a distance of 1896 1897 50.45 feet to a point; thence run S 89°39'12"W, a distance of 1898 90.78 feet to a point; thence run N 01°25149"W, a distance of 50.01 feet to a point on said 1/2 section line; thence run N 1899 1900 89°39'12"'E, along said 1/2 section line, a distance of 85.00 1901 feet to the point of beginning.

Being the same property as conveyed in Deed Book 2021

1903 Page 85634 dated 10/06/2021, recorded 10/12/2021, ELMORE

1904 County, ALABAMA.



1905 **11-05-15-4-001-002.000 - (R37/F557)**

1906 Commence at the Northeast corner of the Southeast 1/4 1907 of the Southeast 1/4 of Section 15, Township 19 North, Range 20 East; thence west a distance of 660.0 feet; thence N 3° -1908 1909 15' W a distance of 731.0 feet to the "point of beginning" 1910 thence N 3° - 15' W a distance of 363.3 feet; thence N 55° -1911 00'W a distance of 427.0 feet; thence S 3° - 15' E a distance of 104.3 feet; thence N 55° - 00' W a distance of 1013.0 feet 1912 1913 to the intersection of two streams; thence southwesterly along 1914 a stream a distance of 950.0 feet to the center of said 1915 section 15; thence east a distance of 360.0 feet; thence S 38° - 00' E a distance of 699.0 feet; thence N 51° 40' E a 1916 1917 distance of 300.0 feet; thence S 38° - 00' E a distance of 1918 726.0 feet to the Northwest right of way of the Salem-Eclectic 1919 Public Road; thence northeasterly along said road a distance 1920 of 680.0 feet back to the point of beginning.

Thus describing a tract or parcel of land lying and being situated in the E 1/2 of Section 15, Township 19 North, Range 20 East, containing 28 acres more or less.

1924 11-06-14-3-001-022.031 - (2020/53372)

1928

1929

1930

1931

1932

1925 LOT 7 OF RIVERSTONE PLAT NO. 2, AS THE SAME IS RECORDED

1926 IN THE OFFICE OF THE JUDGE OF PROBATE OF ELMORE COUNTY,

1927 ALABAMA IN PLAT BOOK 26, AT PAGE 14.

11-06-23-2-001-004.704 - (2023/2534)

Parcel No. 1: Commence at an iron pin at the Northeast corner of the Northwest Quarter of the Northwest Quarter of Section 23, Township 19 North, Range 20 East, Elmore County, Alabama; thence South 02 deg. 17 min. 58 sec. East, along



1933 quarter section line, 592.00 feet to an iron pin, said point 1934 being the point of beginning; thence continue South 02 deg. 17 1935 min. 58 sec. East, along quarter section line, 175.77 feet to 1936 an iron pin; thence South 87 deg. 40 min. 00 sec. West, 630.00 1937 feet to an iron pin; thence South 02 deg. 17 min. 58 sec. East, 330.00 feet to an iron pin; thence South 87 deg. 40 min. 1938 1939 00 sec. West, 650.01 feet to an iron pin on the east right of 1940 way of Alabama Highway No. 63, Claud Road, 60' R.O.W.; thence 1941 northeasterly, along said right of way and curve to the left, having a radius of 2816.89 feet, 443.66 feet, chord being 1942 1943 North 03 deg. 19 min. 02 sec. East, 443.20 feet to a concrete right of way monument, being the "PT" of said curve; thence 1944 1945 North 01 deg. 11 min. 39 sec. West, along said right of way, 1946 64.74 feet to an iron pin; thence leaving said right of way, 1947 North 87 deg. 40 min. 00 sec. East, 1235.38 feet to the point of beginning. The above-described property lies in the 1948 1949 Northwest Quarter of the Northwest Quarter of Section 23, 1950 Township 19 North, Range 20 East, Elmore County, Alabama, and 1951 contains 9.74 acres, more or less. Deed Reference: Roll 170, 1952 Frame 356 1953 Parcel No. 2: Commence at an iron pin at the Northeast 1954 corner of the Northwest Quarter of the Northwest Quarter of 1955 Section 23, Township 19 North, Range 20 East, Elmore County, 1956 Alabama; thence South 02 deg. 17 min. 58 sec. East, along 1957 quarter section line, 336.00 feet to an iron pin, said point 1958 being the point of beginning; thence continue South 02 deg. 17 min. 58 sec. East, along quarter section line, 256.00 feet to 1959 1960 an iron pin; thence South 87 deg. 40 min. 00 sec. West,





1961 1235.38 feet to an iron pin on the east right of way of 1962 Alabama Highway No. 63, Claud Road, 60' R.O.W.; thence North 1963 01 deg. 11 min. 39 sec. West, along said right of way, 256.05 feet to an iron pin; thence leaving said right of way, North 1964 1965 87 deg. 40 min. 00 sec. East, 1230.44 feet to the point of 1966 beginning. The above described property lies in the Northwest 1967 Quarter of the Northwest Quarter of Section 23, Township 19 1968 North, Range 20 East, Elmore County, Alabama, and contains 1969 7.25 acres, more or less. Deed Reference: Roll 172, Frame 2100 1970 Parcel No. 3: Begin at an iron pin at the SE corner of 1971 the NW 1/4 of the NW 1/4 of Section 23, T19N, R20E, Elmore County, Alabama; thence South 88 degrees 24 minutes 21 seconds 1972 1973 West, 894.26 feet to an iron pin; thence North 89 degrees 46 1974 minutes 29 seconds West, 430.68 feet to an iron pin on the 1975 east right of way of Alabama Highway No. 63, Cloud Road, 60' R.O.W; thence northeasterly along said right of way and curve 1976 1977 to the left, having a radius of 2816.49 feet, 209.55 feet, 1978 chord being North 09 degrees 57 minutes 07 seconds East, 1979 209.50 feet to an iron pin; thence leaving said right of way, 1980 North 87 degrees 40 minutes 00 seconds East, 650.01 feet to on 1981 iron pin; thence North 02 degrees 17 minutes 58 seconds West, 1982 330.00 feet to on iron pin; thence North 87 degrees 40 minutes 1983 00 seconds East, 630.00 feet to an iron pin on the east line 1984 of the NW 1/4 of the NW 1/4 of section 23; thence South 02 1985 degrees 17 minutes 58 seconds East, along 1/4 section line, 1986 565.47 feet to the point of beginning. The above-described property lies in the NW 1/4 of the NW 1/4 of Section 23, T19N, 1987 1988 R20E, Elmore County, Alabama, and contains 11.49 acres, more



1989 or less.

1990 Deed Reference: RLPY 2008, Page 2640.

1991 ALONG WITH AN EASEMENT FOR INGRESS/EGRESS AND UTILITIES

1992 ACROSS THE 9.4 ACRES DESCRIBED BELOW ALONG THOSE STREETS AND

1993 EASEMENTS AS SHOWN ON BELLWOOD PLACE PLAT 1.

1994 Parcel No. 4:

The following is the metes and bounds description of the lands encompassing lots 1 through 17 of the proposed Bellwood Place Plat 1 and the roads and common areas therein:

Commence at the NE corner of the NW 1/4 of the NW 1/41998 1999 of Section 23, T19N, R20E, Elmore County, Alabama; thence South 00 deg 54 min 22 sec East a distance of 336.00 feet to a 2000 2" pipe; thence South 89 deg 03 min 36 sec West a distance of 2001 2002 829.20 feet to a 1/2" rebar capped Martin CA- 563-LS, and the 2003 Point of Beginning. Thence South 00 deg 07 min 03 sec East a distance of 167.70 feet to a 1/2" rebar (Martin); thence South 2004 2005 03 deg 22 min 33 sec East a distance of 50.08 feet to a 1/2" 2006 rebar (Martin); thence South 00 deg 07 min 03 sec East a 2007 distance of 389.58 feet to a 1/2" rebar (Martin); thence South 2008 21 deg 20 min 14 sec West a distance of 53.72 feet to a 1/2" 2009 rebar (Martin); thence South 01 deg 05 min 32 sec West a 2010 distance of 332.38 feet to a 1/2" rebar (Martin); thence North 2011 89 deg 43 min 03 sec West a distance of 34.61 feet to a 1" 2012 pipe; thence North 87 deg 55 min 51 sec West a distance of 2013 430.54 feet to a 1/2" rebar on the East Right of Way of 2014 Alabama Highway #63 (80' ROW): thence along said Right of Way 2015 of said road, along a curve to the left, said curve having a 2016 radius of 2851.36 feet and a chord of North 17 deg 18 min 58



2017 sec East a distance of 652.09 feet to a concrete monument; 2018 thence along said Right of Way of said road, North 00 deg 26 min 39 sec East a distance of 64.48 feet to a 1/2" rebar 2019 2020 capped Burke; thence along said Right of Way of said road, 2021 North 00 deg 41 min 13 sec East a distance of 256.11 feet to a 2022 1/4" rebar; thence leaving said Right of Way of said road, 2023 North 89 deg 03 min 36 sec East a distance of 400.10 feet to 2024 the Point of Beginning. Said Parcel containing 9.40 acres more 2025 or less and lying in the NW 1/4 of the NW 1/4 of Section 23, 2026 T19N, R20E, Elmore County, Alabama.

11-02-03-4-001-003.000 - (2023/2534)

2027

2028 Commence at the northwest corner of the Northeast 2029 Quarter of the Southeast Quarter of Section 3, Township 19 2030 North, Range 20 East, Elmore County, Alabama; thence North 89 2031 deg. 40 min. 00 sec. East, 148.00 feet to an iron pin on the 2032 west right of way of Alabama Highway No. 63, Kowaliga Road, 2033 80' R.O.W., said point being the point of beginning; thence 2034 South 31 deg. 42 min. 26 sec. West, along said right of way, 2035 200.00 feet to an iron pin; thence continue South 31 deg. 42 2036 min. 26 sec. West, along said right of way, 9.84 feet to an 2037 iron pin; thence leaving said right of way, North 58 deg. 33 2038 min. 00 sec. West, 166.25 feet to an iron pin; thence North 31 2039 deg. 44 min. 40 sec. East, 9.98 feet to an iron pin; thence 2040 North 58 deg. 30 min. 00 sec. West, 320.76 feet to an iron 2041 pin; thence North 36 deg. 45 min. 00 sec. East, 107.60 feet to 2042 a calculated point in pond; thence North 42 deg. 48 min. 00 2043 sec. East, 128.80 feet to a calculated point in pond; thence 2044 North 36 deg. 08 min. 00 sec. East, 137.00 feet to an iron



pin; thence South 38 deg. 47 min. 00 sec. East, 180.49 feet to an iron pin in existing fence; thence South 00 deg. 10 min. 29 sec. West, along existing fence, 129.24 feet to an iron pin; thence South 58 deg. 51 min. 41 sec. East, 204.48 feet to an iron pin, said point being the point of beginning.

The above described property lies in the South Half of the Northeast Quarter and the North Half of the Southeast Quarter of Section 3, Township 19 North, Range 20 East, Elmore County, Alabama, and contains 2.88 acres, more or less.

11-06-23-2-001-007.000 - (2024/58702)

2050

2051

2052

2053

2054

2055 Commence at the NE corner of the NW 1/4 of the NW 1/42056 of Section 23, T19N, R20E, Elmore County, Alabama; thence 2057 South 00 deg 54 min 22 sec East a distance of 336.00 feet to a 2058 2" pipe and the Point of Beginning; thence South 89 deg 03 min 2059 36 sec West a distance of 829.20 feet to a 1/2" rebar capped 2060 Martin CA-563-LS; thence South 00 deg 07 min 03 sec East a 2061 distance of 167.70 feet to a 1/2" rebar (Martin) on the North 2062 Right of Way of Bellwood Drive (50 ROW); thence South 03 deg 22 min 33 sec East a distance of 50.08 feet to a 1/2" rebar 2063 2064 (Martin) on the South Right of Way of said Bellwood Drive; 2065 thence South 00 deg 07 min 03 sec East a distance of 389.58 2066 feet to a 1/2" rebar (Martin) on the North Right of Way of 2067 Bell Road (50° ROW); thence South 21 deg 20 min 14 sec West a distance of 53.72 feet to a 1/2" rebar (Martin) on the South 2068 2069 Right of Way of Bell Road (50" ROW); thence South 01 deg 05 2070 min 32 sec West a distance of 332.38 feet to a 1/2" rebar 2071 (Martin); thence South 89 deg 43 min 03 sec East a distance of 2072 859.76 feet to a 1/2" rebar capped Traylor; thence North 00



deg 08 min 45 sec East a distance of 483.28 feet to a 1/2"
rebar capped Burke; thence North 00 deg 20 min 44 sec West a
distance of 263.70 feet to a 1" pipe; thence North 01 deg 52
min 16 sec West a distance of 260.64 feet to a 2" pipe and the
Point of Beginning. Said Parcel containing 19.31 acres more or
less and lying in the NW 1/4 of the NW 1/4 of Section 23,
T19N, R20E, Elmore County, Alabama.

2080 AND

2084

Lots 4, 8, and 15 of Bellwood Place Plat #1, as the same is recorded in the Office of the Judge of Probate of Elmore County, Alabama in Plat Book 32 at Page 53.

11-06-13-2-001-001.004 - (2023/24776)

2085 Parcel 3

2086 Commence at the 1/2" Pipe purposed to be the SW corner 2087 of the NE1/4 of the NW1/4 of Section 13, T19N, R20E, Elmore 2088 County, Alabama, thence South 00 deg 07 min 25 sec East a distance of 315.45 feet to a 1/2" pipe; thence South 00 deg 27 2089 2090 min 45 sec West a distance of 205.69 feet to a 1/2" rebar 2091 Martin CA-563-LS; thence South 00 deg 06 min 51 sec West a 2092 distance of 77.40 feet to a 1/2" capped rebar; thence South 00 2093 deg 06 min 13 sec West a distance of 122.81 feet to a 1/2" 2094 rebar (Martin); thence South 00 deg 05 min 39 sec West a distance of 117.96 feet to a 1/2" rebar (Martin); thence South 2095 2096 00 deg 22 min 45 sec East a distance of 406.75 feet to a 3/4" 2097 crimped top pipe on the East Right of Way of South Ann Street 2098 (60° ROW); thence along said Right of Way of said road, South 29 deg 28 min 29 sec East a distance of 112.48 feet to a 1/2" 2099 2100 rebar (Martin) and the Point of Beginning; thence leaving said



2101 Right of Way of said road, North 35 deg 27 min 27 sec East a 2102 distance of 210.47 feet to a 1/2" rebar (Martin); thence North 2103 64 deg 51min 12 sec East a distance of 152.44 feet to a 1/2" 2104 rebar (Martin); thence South 37 deg 42 min 39 sec East a 2105 distance of 157.18 feet to a 1/2" rebar (Martin); thence North 2106 57 deg 58 min 32 sec East a distance of 156.86 feet to a 1/2" 2107 rebar (Martin); thence North 75 deg 20 min 42 sec East a 2108 distance of 86.25 feet to a 1/2" rebar (Martin); thence South 2109 00 deg 01min 18 sec East a distance of 216.88 feet to a 1/2" rebar (Martin); thence South 89 deg 59 min 10 sec West a 2110 2111 distance of 572.61 feet to the Point of Beginning. Said Parcel containing 2.13 acres more or less, and lying in the SE1/4 of 2112 the NW1/4 of Section 13, T19N, R20E, Elmore County, Alabama. 2113

According to the survey dated May 3, 2023.

11-06-23-3-001-002.002 - (R139/505)

2116 PARCEL 1

2114

2115

2117 Commence at the Southwest Corner of the Northwest 2118 Quarter of the Southwest Quarter of Section 23, Township 19 North, Range 20 East, Elmore County, Alabama; Thence run North 2119 2120 2 degrees, 37 minutes, 2 seconds East, along the west line of 2121 Section 23 a distance of 644.55 feet to an iron pin, said 2122 point being the Point of Beginning; thence continue North 2 2123 degrees, 37 minutes, 2 seconds East, along said section line a 2124 distance of 248.02 feet to an iron pin; thence run South 83 2125 degrees, 43 minutes, 45 seconds East a distance of 605.57 feet 2126 to an iron pin on the west margin of a private gravel road; 2127 thence run South 6 degrees, 47 minutes, 54 seconds East, along 2128 the west margin of said road a distance of 205.24 feet to an



- iron pin; thence run North 88 degrees, 0 minutes, 27 seconds
 west a distance of 637.95 feet to the Point of Beginning.
- 2131 The above-described property lies in the Northwest
- 2132 Quarter of the Southwest Quarter of Section 23, Township 19
- 2133 North, Range 20 East, Elmore County, Alabama, and contains
- 2134 3.21 acres, more or less.
- 2135 This description is taken from a survey dated August
- 2136 31, 1989,
- 2137 PARCEL 2
- 2138 Commencing at the Southwest Corner of the Southwest
- 2139 Quarter of the Southwest Quarter of Section 23, Township 19,
- 2140 Range 20, Elmore County, Alabama; thence run North a distance
- of 1540.55 feet to an iron post and the Point of Beginning of
- 2142 the tract of land to be described. Thence run East a distance
- of 722.50 feet to an iron post and the West right of way of a
- 2144 gravel road; thence run North 22 | degrees, 0 minutes, 15
- 2145 seconds West a distance of 245.61 feet to an iron post; i
- 2146 thence run West a distance of 630.15 feet to an iron post;
- 2147 thence run South a distance of 239.50 feet to an iron post and
- 2148 the Point of Beginning of said parcel of land as described
- above containing 3.65 acres, more or less, and being located
- 2150 in Section 23, Township 19, Range 20 of Elmore County,
- 2151 Alabama.
- 2152 PARCEL 3
- 2153 Commencing at the Southwest Corner of the Southwest
- 2154 Quarter of the Southwest Quarter of Section 23, Township 19,
- 2155 Range 20; thence run North a distance of 1779.85 feet to an
- 2156 iron post and the Point of Beginning of the tract of land to



- 2157 be described. Thence run East a distance of 630.15 feet to an 2158 iron post, and the West right of way of a gravel road; thence 2159 run North 22 degrees, 0 minutes, 15 seconds West a distance of 2160 103.55 feet to an iron post; thence run North 14 degrees West 2161 a distance of 142.06 feet to an iron post; thence run West a 2162 distance of 657.52 feet to an iron post; thence run South a 2163 distance of 184.50 feet to an b iron post and the Point of 2164 Beginning of said parcel of land as described above containing 2165 3.35 acres, more or less and being located in Section 23, 2166 Township 2167 19, Range 20 of Elmore County, Alabama. 2168 The property herein conveyed is herein as shown on Roll 2169 95, Frame 1596 in the office of the Judge of Probate for 2170 Elmore County, Alabama. This conveyance is made in 2171 satisfaction of that mortgage appearing at Roll 95, Frame 1598 in the office of the Judge of Probate for Elmore County, 2172 2173 Alabama. 2174 11-06-23-2-001-004.711 - (2024/19711)Lot 10, Bellwood Place Plat 1, as the same is recorded 2175 2176 in the Office of the Judge of Probate, Elmore County, Alabama, 2177 in Plat Book 32, Page 53 2178 11-05-22-1-001-003.001 - (2017/9021)2179 PARCEL I 2180 Commence at the Southwest Corner of the Northeast 2181 Quarter of the Northeast Quarter of Section 22, Township 19
- 2183 210 feet to the Point of Beginning. From said Point of

2182

2184 Beginning continue North 0 deg. 30 min. East 210 feet; thence

North, Range 20 East, and run thence North 0 deg. 30 min. East



North 88 deg. 45 min. East 420 feet; thence South 0 deg. 30 min. West 210 feet; thence South 88 deg. 45 min. West 420 feet to the Point of Beginning. Said parcel of land lies in the South Half of the Northeast Quarter of the Northeast Quarter of Section 22, Township 19 North, Range 20 East, and contains 2 acres, more or less.

2191 PARCEL II

2192 Commence at the Southwest Corner of the Northeast 2193 Quarter of the Northeast Quarter of Section 22, Township 19 North, Range 20 East; thence North 0 deg. 30 min. East along 2194 2195 Quarter line a distance of 420 feet; thence North 88 deg. 45 min. East a distance of 420 feet to the Point of Beginning; 2196 2197 thence continue North 88 deg. 45 min. East a distance of 943.2 2198 feet to the West right-of-way line of Alabama Highway #63; 2199 thence Southwesterly along said right-of-way line a distance 2200 of 212 feet; thence South 88 deg. 45 min. West a distance of 2201 902.6 feet; thence North 0 deg. 30 min. East a distance of 210 2202 feet to the Point of Beginning.

This being 4.46 acres, more or less, and being in the South Half of the Northeast Quarter of the Northeast Quarter of Section 22, Township 19 North, Range 20 East, Elmore County, Alabama.

2207 PARCEL III

2203

2204

2205

2206

2208

2209

2210

2211

2212

The Point of Beginning being the Southwest Corner of the Northeast Quarter of the Northeast Quarter of Section 22, Township 19 North, Range 20 East, Elmore County, Alabama; thence North 0 deg. 30 min. East a distance of 210 feet; thence North 88 deg. 45 min. East a distance of 1322.6 feet to



- the West R.O.W. line of Alabama Highway No. 63; thence
- 2214 Southwesterly, along said R.O.W. line, a distance of 213.7
- feet; thence South 88 deg. 45 min. West a distance of 1300
- feet to the Point of Beginning. This being 6.3 acres, more or
- less, and being in the South Half of the Northeast Quarter of
- the Northeast Quarter of Section 22, Township 19 North, Range
- 2219 20 East, Elmore County, Alabama.
- 2220 Less and Except from Parcel I, II and III the
- 2221 following:
- 2222 Commence at the Northwest Corner of the Northeast
- 2223 Quarter of the Northeast Quarter of Section 28, Township 19
- North, Range 20 East, Elmore County, Alabama; thence South 01
- 2225 deg. 19 min. 59 sec. East, 891.60 feet to an iron pin, said
- 2226 point being the Point of Beginning; thence North 89 deg. 38
- min. 36 sec. East, 534.93 feet to an iron pin; thence South 37
- deg. 47 min. 02 sec. West, 167.79 feet to an iron pin; thence
- 2229 South 85 deg. 51 min. 15 sec. West, 431.78 feet to an iron
- 2230 pin; thence North 00 deg. 31 min. 25 sec. West, 160.50 feet to
- 2231 the Point of Beginning.
- The above-described property lies in the Northeast
- 2233 Quarter of the Northeast Quarter of Section 28, Township 19
- 2234 North, Range 20 East, Elmore County, Alabama, and contains
- 2235 1.60 acres, more or less.
- The property conveyed is subject to easement rights
- 2237 conveyed in that deed dated August 21, 2000 and recorded in
- 2238 the office of the Judge of Probate of Elmore County, Alabama
- 2239 at Rlpy Book 2000, Page 30405.
- 2240 **11-06-14-3-001-022.026 (2017/42911)**



- Lot 2 of River Stone Plat No. 2 as the same is recorded in the office of the Judge of Probate of Elmore County,
- 2243 Alabama at Plat Book 26, Page 14.
- 2244 **11-05-22-4-001-001.001 (R189/F2567)**
- 2245 Commence at the SE corner of Section 22, TI9N, R20E,
- 2246 Elmore County. Alabama; thence N 01°47'53" W, along the east
- line of Section 22, 869.00 feet to on iron pin, said point
- being the point of beginning; thence S 87'52'36" W, 966.86
- feet to on iron pin on the east right of way of Alabama
- 2250 Highway No. 63, Cloud Road, 60' R.O.W.: thence N 21'53'34" E,
- 2251 along said right of way, 295.86 feet to the "PC" of o curve to
- 2252 the left, having a radius of 4751.60 feet: thence
- 2253 northeasterly, along said right of way and curve, 195.69 feet,
- 2254 chord being N $21^{\circ}11'59"$ E, 195.67 feet to an iron pin on the
- 2255 north line of the SE-1/4 of the SE 1/4 of Section 22, thence
- leaving said right of way, N 87'47'53" E, along 1/4 section
- 2257 line, 771.53 feet to-an iron pin at the NE corner of said
- 2258 quarter-quarter section; thence S 01'47'53" E, along the east
- 2259 line of Section 22, 451.00 feet to the point of beginning. The
- 2260 above-described property lies in the SE 1/4 of the SE 1/4 of
- 2261 Section 22, TI9N, R20E, Elmore County, Alabama, and contains
- 2262 8.98 acres, more or less.
- 2263 **11-05-15-1-001-003.000 (2004/19846)**
- 2264 Lots Number 5, 6, 7, 8, 9, 10, 11, 12, 13, 14, 15, 16,
- 2265 17, 18, 19 and 20 in Block 2. Lots Number 1, 2 and 3 in Block
- 2266 3.
- Lot Number 1 in Block 4.
- 2268 Lots Number 1, 2, 3,4, 6,7, 8,9, 10, 11, 12, 14, and 15



2269 in Block 6

2274

2278

All of the hereinabove described Lots being according to the survey of the Town of Eclectic dated July 31, 1912 as recorded in the Office of the Judge of Probate of Elmore County, Alabama.

11-06-23-2-001-004.706 - (2024/55138)

Lot 5 Bellwood Place Plat #1, as the same is recorded in the Office of the Judge of Probate of Elmore County, Alabama in Plat Book 32 at Page 53.

11-05-15-1-001-019.000 - (2024/55138)

2279 All that part of the following described land lying 2280 North of the Eclectic Wetumpka Road commencing at the South 2281 East corner of Section 15, thence North 1320 feet to the point 2282 of beginning, thence West 660 feet, thence North 990 feet, 2283 thence approximately North 55° 00' West 1440 feet to the 2284 center of the intersection of two streams, thence North 50° 2285 00' East 155 feet along center line of Branch thence North 56° 2286 00' East 660 feet, thence North 62° 00' East 660 feet, thence 2287 East 660 feet to the Northeast corner of the South East one 2288 fourth of the Northeast one-fourth of Section 15, thence East 2289 374 feet; thence South 1277 feet to the center of the Eclectic 2290 Wetumpka Road; thence South West along the center of said road 2291 to its intersection with the North East boundary line of 2292 Section 15 at a point 129 feet South of the North East corner 2293 of the North East one-fourth of the Southeast one-fourth of 2294 Section 15, thence South 1191 feet to the point of beginning 2295 less and except one (1) acre more or less described as 2296 follows: commencing at the Southeast corner of Section 15,



Township 19 North, Range 20 East, and run thence North 1320

feet, thence West 660 feet, thence North 990 feet to the point

2299 of beginning of the tract of land herein excepted, from said

point of beginning run thence North 55 deg. 00 min. West 427

feet, thence North 104.3 feet, thence South 55 deg. 00 min.

East 427 feet, thence South 104.3 fest to the point of

2303 beginning.

2300

2302

2308

Said tract of land herein conveyed lying in the East one-half of Section 15 and the West one-half of Section 14, Township Nineteen North, Range Twenty East, Elmore County,

2307 State of Alabama.

11-05-15-1-001-019.000 - (2011/40958)

2309 Commence at the Southeast corner of Section 22,

2310 Township 19 North, Range 20 East, Elmore County, Alabama

thence North 01 deg. 47min. 53 sec. West, along the East line

of Section 22, 420.00 feet to an iron pin, said point being

2313 the Point of Beginning; thence South 87 deg. 52 min. 36 sec.

2314 West, 1164.37 feet to an iron pin on the East Right of Way of

2315 Alabama Highway No. 63, Claud Road, 60 foot R.O.W.; thence

2316 North 21 deg. 53 min. 34 sec. East, along said Right of Way,

2317 491.55 feet to an iron pin; thence leaving said Right of Way,

2318 North 87 deg. 52 min. 36 sec. East, 966.86 feet to an iron pin

on the East line of Section 22; thence South 01 deg. 47 min.

2320 53 sec. East, along said section line, 449.00 feet to the

2321 Point of Beginning.

The above-described property lies in the Southeast

2323 Quarter of the Southeast Quarter of Section 22, Township 19

North, Range 20 East, Elmore County, Alabama, and contains



2325 10.98 acres, more or less.

2326 **11-01-12-4-001-005.000 - (P2008/2374LWT)**

The Southeast Quarter of the Southeast Quarter of

2328 Section 12, Township 19, Range 20, Elmore County, Alabama.

2329 **11-05-15-4-001-002.001 - (2005/30534)**

2330 PARCEL I

2331 Begin at the Northeast Corner of the Southeast Quarter 2332 of the Southeast Quarter of Section 15, Township 19 North, 2333 Range 20 East; thence West 660 feet; thence North 3 deg. 15 2334 min. West 731 feet; thence South 49 deg. 50 min. West 799 2335 feet; thence South 73 deg. 30 min. West 161 feet to the Point of Beginning of the tract of land herein described which point 2336 2337 is on the Northwest right of way line of a County Road; thence 2338 North 51 deg. 40 min. East 300 feet along the Northwest line 2339 of said road; thence North 38 deg. 00 min. West 300 feet;

thence South 51 deg. 40 min. West parallel with said road 300

feet; thence South 38 deg. 00 min. East 300 feet to the Point

of Beginning. Said tract of land all lying in the Southeast

2343 Quarter of Section 15, Township 19 North, Range 20 East,

2344 Elmore County, Alabama and containing two acres, more or less.

Deed Reference: Book 140, Page 157

2346 PARCEL II

2341

Begin at the Northeast Corner of the Southeast Quarter
of the Southeast Quarter of Section 15, Township 19 North,
Range 20 East, run thence West 660 feet, run thence North 3
deg. 15 min. West 731 feet, run thence South 49 deg. 50 min.
West 799 feet, run thence South 73 deg. 30 min. West 161 feet,
run thence North 38 deg. West 300 feet, to the Point of



Beginning of the parcel of land herein to be described; thence continue North 38 deg. West 426 feet, run thence North 51 deg. 40 min. East 300 feet, run thence South 38 deg. East 426 feet, run thence South 51 deg. 40 min. West 300 feet to the Point of Beginning.

Deed Reference: Roll 14, Frame 623

2358

2359

11-06-23-3-001-002.014 - (2000/4706)

2360 Commence at an iron pin at the Southwest corner of 2361 Section 23, Township 19 North, Range 20 East, Elmore County, 2362 Alabama; thence North 02 degrees 37 minutes 02 seconds East, 2363 along the west line of Section 23,2425.92 feet to an iron pin, 2364 said point being the point of beginning; thence continue North 2365 02 degrees 37 minutes 02 seconds East, along said section 2366 line, 95.00 feet to an iron pin; thence South 79 degrees 53 2367 minutes 59 seconds East, 512.02 feet to an iron pin on the 2368 west right of N way of Mocking Bird Lane, 60 feet R.O.W.; 2369 thence southeasterly, along said right of way and curve to the 2370 right, having a radius of 1276.19 feet, 80.20 feet, chord 2371 being South 18 degrees 14 minutes 11 seconds East, 80.18 feet 2372 to an iron pin; thence leaving said right of way, North 82 2373 degrees 24 minutes 52 seconds West, 538.22 feet to the point 2374 of beginning.

The above-described property lies in the Northwest

Quarter of the Southwest Quarter of Section 23, Township 19

North, Range 20 East, Elmore County, Alabama, and contains

1.00 acres, more or less.

Description taken from a survey dated September 27, 2380 1999.



2381	11-02-03-1-001-003.002 - (2003/20492)
2382	Parcel #2 according to the Map that appears of record
2383	in the Office of the Judge of Probate of Elmore County,
2384	Alabama in Map Book 14 at Page 34.
2385	11-06-14-3-001-022.027 - (2017/43885)
2386	Lot 3 River Stone Plat No. 2 as the same is recorded in
2387	the Office of the Judge of Probate of Elmore County, Alabama
2388	in Plat Book 26, at Page 14
2389	11-06-23-2-001-004.001 - (R118/F1799)
2390	Starting at the NE Corner of the NW $1/4$ of the NW $1/4$
2391	of Section 23, T-19-N, R-20-E, Elmore County, Alabama and
2392	being also the point of beginning; thence from said point of
2393	beginning run South 02 degrees 17' 58" East, 336.00 feet;
2394	thence South 87 degrees 40' 00" west 1230.46 feet to the East
2395	right of way of Alabama highway no. 63; thence along the East
2396	right of way of Alabama Highway no. 63, along a curve (concave
2397	East) a chord of North 00 degrees 48' 06". East, 231.35 feet;
2398	thence North 87 degrees 40' 00" East, 1007.95 feet; thence
2399	North 02 degrees 17' 58" West, 105.00 feet to the North line
2400	of said section 23; thence along the North line of section 23,
2401	North 87 degrees 40' 00" East, 210.00 feet to the point of
2402	beginning and containing 7.00 acres, more or less.
2403	11-02-10-3-001-003.001 - (2021/105477)
2404	PARCEL II (2009 Tax Parcel #11-02-10-3-001-003.001)
2405	Deed Reference: Deed Card 9881
2406	Begin at the Northeast corner of the Northeast Quarter
2407	of the Southwest Quarter of Section Ten (10), Township

2408 Nineteen (19), Range Twenty (20), run thence West along the



2409 Half section line, a distance of 630 feet to the Point of 2410 Beginning of the parcel herein to be described. From said 2411 Point of Beginning, continue thence West along said Half 2412 section line, a distance of 420 feet, run thence Southerly and 2413 parallel to the East boundary line of said Northeast Quarter 2414 of the Southwest Quarter, a distance of 210 feet, run thence East and parallel to the said Half section line, a distance of 2415 2416 420 feet to the North and South Half section line, run thence 2417 North along said Half section line, a distance of 210 feet to the Point of Beginning. Said parcel of land contains two 2418 2419 acres, more or less, located in the Northeast Quarter of the Southwest Quarter of Section 10, Township 19, Range 20, Elmore 2420 2421 County, Alabama. Also, an easement for ingress and egress to 2422 the above described parcel, described as follows: Begin at the 2423 Northwest corner of the above described parcel of land, run 2424 thence Southerly along the West boundary line of said parcel, 2425 a distance of fifty (50) feet, run thence in a Westerly 2426 direction, parallel to the East and West Half Section line to 2427 the East right of way line of Alabama Highway Number 170, run 2428 thence in a Northerly direction along said right-of-way line 2429 to said Half section line, run thence East along said Half 2430 section line to the Point of Beginning. Being and intended to 2431 be a fifty feet wide easement extending from the West boundary 2432 line of the above described parcel. Westerly to the East 2433 right-of-way line of said Alabama Highway Number 170.

11-06-23-2-001-003.000 - (2016/7466)

2434

2435

2436

One acre of land, more or less, in the Northeast

Quarter of the Northwest Quarter of Section 23, Township 19,





2437 Range 20, and more particularly described as follows: Begin at 2438 the Northeast corner of said Northeast Quarter of the 2439 Northwest Quarter of said Section 23; run thence South along 2440 the half section line 417.4 feet to the Point of Beginning of 2441 the lot herein to be conveyed; thence continue South along 2442 said half section line 208.7 feet; run thence West 208.7 feet; 2443 run thence North 208.7 feet; run thence East 208.7 feet to the 2444 Point of Beginning.

2445 Also:

2446 Begin at the Northeast Corner of the Northeast Quarter 2447 of the Northwest Quarter of Section 23, Township 19, Range 20 2448 and run thence South along the half section line, a distance 2449 of 626.10 feet to the Point of Beginning of the parcel herein 2450 to be described; From said Point of Beginning continue thence 2451 South along the half section line, a distance of 159 feet; run thence West, a distance of 208.7 feet; run thence South, a 2452 2453 distance of 50 feet; run thence West approximately 1111.3 feet 2454 to the West boundary line of said Northeast Quarter of the 2455 Northwest Quarter of said Section 23; run thence North along 2456 the Quarter section line to the Northwest corner of said 2457 quarter section; run thence in an Easterly direction along the 2458 North boundary line of said quarter section, approximately 1111.3 feet to the Northeast corner of the Tolbert lot; run 2459 2460 thence in a Southerly direction, parallel with the East 2461 boundary line of said quarter section, a distance of 626.10 2462 feet; run thence East, a distance of 208.7 feet to the Point of Beginning. Said parcel of land lying and being in the 2463 2464 Northeast Quarter, of the Northwest Quarter Section 23,



Township 19, Range 20. The Easterly 159 feet of the aforesaid property fronts on the West right of way line of the Eclectic-Fleahop Paved Road.

11-05-15-4-001-021.004 - (2017/44916)

2468

2492

2469 Commence at an iron pin at the NW corner of the NE 1/42470 of the SW 1/4 of Section 15, T19N, R20E, Elmore County, 2471 Alabama; thence South 02 degrees 14 minutes 57 seconds East, 2472 along section line, 1915.85 feet; thence North 85 degrees 28 2473 minutes 18 seconds East, 1278.99 feet to an iron pin, said " 2474 point being the POINT OF BEGINNING; thence North 41 degrees 46 2475 minutes 52 seconds East, 214.73 feet to an iron pin; thence 2476 South 69 degrees 29 minutes 15 seconds East, 345.11 feet to an 2477 iron pin; thence South 83 degrees 35 minutes 03 seconds West, 2478 39.01 feet to an iron pin; thence South 66 degrees 20 minutes 2479 04 seconds East, 245.30 feet to an iron pin on the west right 2480 of way of County Road No. 192, Old Salem Road, 60' R.O.W.; 2481 thence southwesterly along said right of way and curve to the 2482 right having a radius of 820.64 feet, 343.23 feet, chord being 2483 South 33 degrees 05 minutes 47 seconds West, 340.73 feet to a 2484 concrete right of way monument at the "PT" of said curve; 2485 thence South 47 degrees 30 minutes 19 seconds West, along said 2486 right of way, 50.54 feet to an iron pin; thence leaving said 2487 right of way, North 69 degrees 27 minutes 35 seconds West, 2488 210.00 feet to an iron pin; thence North 33 degrees 52 minutes 2489 15 seconds East, 163.05 feet to an iron pin; thence North 61 2490 degrees 40 minutes 28 seconds West, 367.05 feet to the point 2491 of beginning.

The above described property lies in the SW 1/4 of the



- 2493 SE 1/4 of Section 15, T19N, R20E, Elmore County, Alabama, and
- 2494 contains 3.89 acres, more or less, according to survey by
- 2495 Ronald Burke, AL Reg No. 16670, dated January 18, 2012.
- 2496 Also including one 1999 32 x 90 Carriage Manufactured
- 2497 Home having: VIN# CHAL4487A and CHAL4487B presently located on
- 2498 and permanently affixed to the above described property.
- 2499 Manufacturer: American Homestar.
- 2500 **11-05-15-4-001-027.007 (2017/10593)**
- 2501 BEGIN AT A 1/2" REBAR (BURKE) PURPORTED TO BE THE SE
- 2502 CORNER OF THE SW 1/4 OF THE SE 1/4 OF SECTION 15, T19N, R20E,
- 2503 ELMORE COUNTY, ALABAMA; THENCE NORTH 03 DEG 03 MIN 26 SEC WEST
- 2504 A DISTANCE OF 181.89 FEET TO A 1/2" REBAR (S.D .MARTIN,
- 2505 11726); THENCE CONTINUE NORTH 03 DEG 03 MIN 26 SEC WEST A
- 2506 DISTANCE OF 25.00 FEET TO A POINT IN THE CENTER OF A BRANCH
- 2507 AND THE POINT OF BEGINNING; THENCE ALONG THE CENTER OF SAID
- 2508 BRANCH THE FOLLOWING (11) CHORDS: (1) SOUTH 70 DEG 59 MIN 11
- 2509 SEC WEST, 50.68 FEET; (2) SOUTH 42 DEG 08 MIN 28 SEC WEST,
- 2510 107.85 FEET, (3) SOUTH 46 DEG 36 MIN 02 SEC WEST, 59.63 FEET,
- 2511 (4) SOUTH 60 DEG 24 MIN 36 SEC WEST, 17.02 FEET, (5) SOUTH 06
- 2512 DEG 40 MIN 58 SEC WEST, 65.93 FEET; (6) SOUTH 44 DEG 35 MIN 18
- 2513 SEC WEST, 70.00 FEET; (7) SOUTH 49 DEG 10 MIN 07 SEC WEST,
- 2514 48.43 FEET, (8) NORTH 78 DEG 38 MIN 56 SEC WEST, 30.38 FEET,
- 2515 (9) NORTH 70 DEG 47 MIN 28 SEC WEST, 49.36 FEET, (10) SOUTH 11
- 2516 DEG 38 MIN 21 SEC EAST, 44.29 FEET; (11) SOUTH 39 DEG 51 MIN
- 2517 11 SEC WEST, 54.82 FEET, THENCE LEAVING SAID CENTER OF SAID
- 2518 BRANCH NORTH 40 DEG 18 MIN 03 SEC WEST A DISTANCE OF 20.00
- 2519 FEET TO A 1/2" REBAR (MARTIN); THENCE CONTINUE NORTH 40 DEG 18
- 2520 MIN 03 SEC WEST A DISTANCE OF 683.10 FEET TO A 1/2" REBAR



2521	(MARTIN) ON THE EAST RIGHT OF WAY OF OLD SALEM ROAD (60' ROW);
2522	THENCE ALONG SAID RIGHT OF WAY OF SAID ROAD ALONG A CURVE TO
2523	THE LEFT WITH A RADIUS OF 792.58 FEET AND A CHORD OF SOUTH 41
2524	DEG 03 MIN 35 SEC WEST A DISTANCE OF 60.69 FEET TO A 1/2"
2525	REBAR (MARTIN); THENCE LEAVING SAID RIGHT OF WAY OF SAID ROAD
2526	SOUTH 40 DEG 18 MIN 03 SEC EAST A DISTANCE OF 668.58 FEET TO A
2527	1/2" REBAR (MARTIN); THENCE CONTINUE SOUTH 40 DEG 18 MIN 03
2528	SEC EAST A DISTANCE OF 24.56 FEET TO THE CENTER OF A BRANCH;
2529	THENCE ALONG THE CENTER OF SAID BRANCH THE FOLLOWING (12)
2530	CHORDS; (1) SOUTH 51 DEG 54 MIN 56 SEC WEST, 8.80 FEET; (2)
2531	SOUTH 86 DEG 20 MIN 06 SEC WEST, 35.52 FEET, (3) SOUTH 78 DEG
2532	40 MIN 47 SEC WEST, 93.28 FEET; (4) NORTH 88 DEG 09 MIN 14 SEC
2533	WEST, 62.11 FEET, (5) SOUTH 10 DEG 24 MIN 10 SEC WEST, 34.73
2534	FEET; (6) SOUTH 67 DEG 12 MIN 20 SEC WEST, 74.90 FEET; (7)
2535	SOUTH 61 DEG 50 MIN 29 SEC WEST, 60.88 FEET; (8) SOUTH 40 DEG
2536	31 MIN 05 WEST, 92.80 FEET; (9) SOUTH 71 DEG 10 MIN 56 SEC
2537	WEST, 48.32 FEET, (10) SOUTH 58 DEG 05 MIN 24 SEC WEST, 84.61
2538	FEET; (11) SOUTH 25 DEG 27 MIN 04 SEC WEST, 38.38 FEET, (12)
2539	SOUTH 32 DEG 46 MIN 04 SEC WEST, 29.58 FEET; THENCE LEAVING
2540	SAID CENTER OF SAID BRANCH SOUTH 50 DEG 58 MIN 54 SEC EAST A
2541	DISTANCE OF 18.28 FEET TO A 1/2" REBAR (MARTIN); THENCE
2542	CONTINUE SOUTH 50 DEG 58 MIN 54 SEC EASTA DISTANCE OF 145.89
2543	FEET TO A 1/2" REBAR (MARTIN); THENCE SOUTH 71 DEG 15 MIN 05
2544	SEC EAST A DISTANCE OF 457.53 FEET TO A 1/2" REBAR (MARTIN);
2545	THENCE SOUTH 72 DEG 22 MIN 36 SEC EAST A DISTANCE OF 481.67
2546	FEET TO A 1/2" REBAR; THENCE NORTH 03 DEG 23 MIN 39 SEC WEST A
2547	DISTANCE OF 891.77 FEET TO THE POINT OF BEGINNING. SAID PARCEL
2548	CONTAINING 13.80 ACRES MORE OR LESS AND LYING IN THE SW 1/4 OF



- THE SE 1/4 OF SECTION 15 AND THE NW 1/4 OF THE NE 1/4 OF SECTION 22, T19N, R20E, ELMORE COUNTY, ALABAMA.
- 2551 **11-06-14-3-001-022.035 (2020/22218)**
- Lot 11, of River Stone Plat No. 2 as the same is recorded in the Office of the Judge of Probate of Elmore County, Alabama in Plat Book 26 at Page 14

2555 **11-06-14-3-001-022.037 - Taylor (2024/21621)**

2556 Begin at an iron pin at the NE corner of Lot 9, River 2557 Stone Plat No. 2, as recorded in the Office of the Judge of 2558 Probate, Elmore County, Alabama, in Plat Book 26, Page 14, 2559 said point being on the west right of way of River Stone 2560 Court; thence leaving said right of way, North 55 deg. 34 min. 2561 32 sec. West, along the north line of said Lot 9, 235.45 feet 2562 to an iron pin at the NW comer of said Lot 9; thence leaving 2563 said plat, North 32 deg. 22 min. 36 sec. East, 60.02 feet to 2564 an iron pin; thence North 75 deg. 25 min. 02 sec. West, 84.92 2565 feet to an iron pin; thence North 17 deg. 54 min. 03 sec. 2566 East, 190.83 feet to an iron pin; thence South 75 deg. 23 min. 2567 03 sec. East, 364.41 feet to an iron pin; thence South 21 deg. 2568 02 min. 58 sec. West, 316.87 feet to an iron pin on the north right of way (north line of cul-de-sac) of River Stone Court; 2569 2570 thence westerly along said right of way and curve to the left 2571 having a radius of 50.00 feet, 56.11 feet, chord being South 2572 89 deg. 01 min. 00 sec. West, 53.21 feet to the point of 2573 beginning.

2574 The above-described property lies in the NW 1/4 of the 2575 SW 1/4 of Section 14, Township 19 North, Range 20 East, Elmore 2576 County, Alabama, and contains 2.22 acres, more or less, and is



2577 within the city limits of Eclectic, Alabama.

2578

2579

2580

2581

2582

2583

2584

2585

2586

2587

As part of the consideration for this conveyance, the above-described property is conveyed subject to the restrictions for River Stone Plat No. 2. Such plat is recorded in Plat Book 26, Page 14 in the Office of the Judge of Probate of Elmore County, Alabama. Such restrictions are recorded at RLPY Book 2016, Page 20654 in the Office of the Judge of Probate of Elmore County, Alabama. This conveyance is also made with the restriction that the above-described property cannot be further subdivided.

11-02-10-1-001-004.000 - (2018/7270)

2588 PARCEL NO. 1 Begin at an iron pin at the NW corner of 2589 the S 1/2 of the NW 1/4 of the NE 1/4 of Section 10, T19N, 2590 R20E, Elmore County, Alabama; thence North 88 degrees 00 2591 minutes 53 seconds East, 476.43 feet to an iron pin; thence 2592 South 01 degrees 49 minutes 10 seconds East, 908.05 feet to 2593 an iron pin at the NW corner of Aaron Park Road right of way; 2594 thence leaving said right of way, South 87 degrees 14 minutes 2595 07 seconds West, 478.55 feet to an iron pin on the west line 2596 of the W 1/2 of the NE 1/4 of Section 10; thence North 01 2597 degrees 41 minutes 26 seconds West, along 1/2 section line, 2598 914.57 feet to the point of beginning.

2599 The above-described property lies in the W 1/2 of the 2600 NE 1/4 of Section 10, TI9N, R20E, Elmore County, Alabama, and 2601 contains 9.99 acres, more or less.

PARCEL NO. 2: Begin at an iron pin at the NW corner of Lot 1, Arron Park Plat 1, as recorded in the office of the Judge of Probate, Elmore County, Alabama, in Plat Book 15,



2605 Page 104; thence South 01 degrees 23 minutes 00 seconds East, 2606 along the west line of said plat, 283.54 feet to an iron pin 2607 at the SW corner of Lot 2 of said plat; thence South 01 2608 degrees 22 minutes 31 seconds East, 128.87 feet to an iron 2609 pin; thence South 87 degrees 38 minutes 46 seconds West, 2610 452.72 feet to an iron pin on the west line of the W 1/2 of the NE 1/4 of Section 10; thence North 02 degrees 08 minutes 2611 2612 16 seconds West, along 1/2 section line, 97.59 feet to an iron pin; thence North 02 degrees 07 minutes 44 seconds West, along 2613 2614 1/2 section line, 524.3 feet to an iron pin; thence North 87 2615 degrees 14 minutes 07 seconds East, 478.55 feet to an iron pin 2616 at the NW corner of Arron Park Road right of way; thence South 2617 14 degrees 06 minutes 00 seconds West, along the west line of 2618 said right of way, 66.00 feet to an iron pin at the SW corner 2619 of said right of way; thence leaving said right of way, South 01 degrees 22 minutes 47 seconds East, 149.68 feet to the 2620 2621 point of beginning.

The above-described property lies in the SW 1/4 of the NE 1/4 of Section 10, T19N, R20E, Elmore County, Alabama, and contains 6.55 acres, more or less.

11-06-23-2-001-008.004 - (2007/3280)

2625

2626

2627

2628

2629

2630

2631

2632

Commence at an iron pin at the SE corner of the SW 1/4 of the SW 1/4 of Section 23, Township 19 North, Range 20 East, Elmore County, Alabama; thence North 02 degrees 39' 33" East along quarter section line for 2383.72 feet to an iron pin, said point being the point of beginning; thence North 84 degrees 36' 47" West for 729.42 feet to an iron pin on the East margin of Mockingbird Lane, private gravel road; thence



- 2633 North 17 degrees 26' 20" West along said margin of road for 2634 216.77 feet to an iron pin; thence leaving said road South 84 2635 degrees 36' 47" East for 208.67 feet to an iron pin; thence 2636 North 17 degrees 26' 20" West for 208.67 feet to an iron pin; 2637 thence South 84 degrees 36' 47" East for 667.11 feet to an 2638 iron pin on the East line of the SW 1/4 of the NW 1/4 of 2639 Section 23; thence South 02 degrees 39 minutes 33" West along 2640 quarter section line for 392.56 feet to the point of
- The above described property lies in the NW 1/4 of the SW 1/4 and the SW 1/4 of the NW 1/4 of Section 23, Township 19
 North, Range 20 East, Elmore County, Alabama, and containing
 6.30 acres, more or less.
- According to survey dated May 31, 1993.

2641

2655

beginning.

2647 Also, a nonexclusive easement for ingress and egress 2648 and installation of utilities over, across and under the road 2649 known as Mockingbird Lane from highway 63 to the property 2650 conveyed above. The grantors reserve the right to the joint 2651 use of the easement with the grantees, their heirs and 2652 assigns. The purpose of this easement is to provide the 2653 grantee access to their property if Mockingbird Lane is not a 2654 public road.

11-02-10-1-001-003.000 - (2008/33603 & 2008/210)

Commence at the NW corner of the NE 1/4 of Section 10,

T. 19 N, R 20 East, Elmore County, Alabama; thence N.

88°24°22" West along the north line of Section 10 32.00 feet

to an iron pin on the east right of way of Alabama Highway No.

63, Kowaliga Road, 80° R.O.W.; thence South 25° 27°07" West



2661 along said right of way 32.80 feet to an iron pin, said point 2662 being the point of beginning; thence leaving said right of 2663 way, South 81° 50°38" East 120.23 feet to an iron pin; thence 2664 South 20°12°52" West 182.45 feet to an iron pin; thence North 2665 66°06°51" West 131.50 feet to an iron pin on the east right of 2666 way of the aforementioned road; thence North 25°27°07" East 2667 along said right of way 149.53 feet to the point of beginning. 2668 The above described property lies in the NW 1/4 of the NE 1/42669 of Section and the NE 1/4 of the NW 1/4 of Section 10, T. 19N, 2670 R. 20 E, 2671 Begin at the NW corner of the NE 1/4 of Section 10, T. 19 N., R. 20 E., Elmore County, Alabama; thence South 88 2672 2673 degrees 24' 22" east along the north line of Section 10, for 2674 1232.84 feet to an iron pin, thence South 01 degree 43' 48" 2675 West for 658.30 feet to an iron pin; thence North 88 degrees 29' 53" West for 757.66 feet to an iron pin; thence North 88 2676 2677 degrees 02' 46" West for 431.46 feet to an iron pin; thence 2678 North 25 degrees 34' 54" East 125.03 feet to an iron pin; 2679 thence North-30-degrees. - 18' 36" West for 124.44 feet to an iron pin; thence North 65 degrees 27° 00" West for 230.92 feet 2680 2681 to an iron pin on the east right of way of Alabama Highway No. 2682 63, Kowaliga Road 80' ROW, thence North 25 degrees 27° 07 East 2683 along said right of way 379.28 feet to an iron pin on the 2684 north line of Section 10, thence leaving said right of way 2685 South 88 degrees 24' 22" East along said section line for 2686 32.00 feet to the point of beginning. The above-described property lies in the NW 1/4 of the NE 1/4 and the NE 1/4 of 2687 the NW 1/4 of Section 10, T. 19 N., R. 20 East, Elmore County,

2688



- 2689 Alabama, and contains 19.33 acres, more or less.
- 2690 LESS AND EXCEPT THE FOLLOWING DESCRIBED PROPERTY
- 2691 Commence at the NW corner of the NE 1/4 of Section 10, T. 19
- N., R 20 East, Elmore County, Alabama; thence N. 88° 24' 22"
- West along the north line of Section 10. 32.00 feet to an iron
- 2694 pin on the east right of way of Alabama Highway No. 63,
- 2695 Kowaliga Road, 80' R.O.W.; thence South 25° 27° 07" West along
- 2696 said right of way 32.80 feet to an iron pin, said point being
- 2697 the point of beginning; thence leaving said right of way,
- 2698 South 81° 50' 38" East 120.23 feet to an iron pin; thence
- 2699 South 20° 12° 52" West 182.45 feet to an iron pin; thence
- 2700 North 66° 06° 51" West 131.50 feet to an iron pin on the east
- 2701 right of way of the aforementioned road; thence North 25° 27°
- 2702 07" East along said right of way 149.53 feet to the point of
- 2703 beginning. The above-described property lies in the NW 1/4 of
- 2704 the NE 1/4 of Section and the NE 1/4 of the NW 1/4 of Section
- 2705 10. T. 19 N., R. 20 E., Elmore County, Alabama, and contains
- 2706 .47 acres, more or less. According to survey of Ronald Burke,
- 2707 Ala. Reg. No. 16670 dated May 30, 1995.
- 2708 ALSO LESS AND EXCEPT THE FOLLOWING DESCRIBED PROPERTY:
- 2709 Commence at the NW corner of the NE 1/4 of Section 10. T 19.
- 2710 N., R. 20 E., Elmore County, Alabama; thence N. 88° 24' 22"
- 2711 West along the north line of Section 10, 32.00 feet to an iron
- 2712 pin on the east right of way of Alabama Highway No. 63,
- 2713 Kowaliga Road, 80' R.O.W.; thence South 25° 27° 07" West along
- 2714 said right of way 182.34 feet to an iron pin, said point being
- 2715 the point of beginning: thence leaving said right of way,
- 2716 South 66° 06' 51" East 131.50 feet to an iron pin; thence



2717 South 01° 20 38" East 220.59 feet to an iron pin; thence North

2718 65° 27' 00" West 230,92 feet to an iron pin on the east right

of way of the aforementioned road; thence N. 25° 27° 07" East

2720 along said right of way, 196.94 feet to the point of

2721 beginning. The above-described property lies in the NW 1/4 of

NE 1/4 and the NE 1/4 of the NW 1/4 of Section 10. T. 19 N, R.

2723 20 E., Elmore County, Alabama, and contains 0.82 acres, more

2724 or less.

2725

11-06-23-2-001-003.002 - (2022/14901)

2726 Commence at an iron pin at the SW corner of the SE 1/42727 of the NW 1/4 of Section 23, T19N, R20E, Elmore County, 2728 Alabama; thence North 00 degrees 58 minutes 14 seconds West, 2729 along 1/4 section line, 891.81 feet to an iron pin, said point 2730 being the POINT OF BEGINNING; thence continue North 00 degrees 2731 58 minutes 14 seconds West, along 1/4 section line, 441.79 2732 feet to an iron pin; thence North 00 degrees 03 minutes 20 2733 seconds East, along 1/4 section line, 483.28 feet to an iron 2734 pin; thence North 89 degrees 05 minutes 39 seconds East, 2735 1096.99 feet to an iron pin; thence South 00 degrees 54 2736 minutes 21 seconds East, 158.87 feet to an iron pin; thence 2737 North 89 degrees 07 minutes 48 seconds East, 191.77 feet to an 2738 iron pin on the west right of way of County Road No. 69, 2739 Fleahop Road, R.O.W. varies; thence southerly, along said 2740 right of way and curve to the left, having a radius of 2941.66 2741 feet, 56.80 feet, chord being South 07 degrees 19 minutes 36 2742 seconds East, 56.80 feet to the "PT" of said curve; thence 2743 South 07 degrees 58 minutes 03 seconds East, along said right 2744 of way, 248.55 feet; thence South 81 degrees 59 minutes 35



- 2745 seconds West, along said right of way, 10.00 feet; thence
- 2746 southerly, along said right of way and curve to the right,
- 2747 having a radius of 4525.25 feet, 472.25 feet, chord being
- 2748 South 05 degrees 11 minutes 43 seconds East, 472.03 feet to an
- 2749 iron pin; thence leaving said right of way, South 89 degrees
- 2750 28 minutes 32 seconds West, 1358.69 feet to the point of
- 2751 beginning.
- The above-described property lies in the E 1/2 of the
- 2753 NW 1/4 and the W 1/2 of the NE 1/4 of Section 23, T19N, R20E,
- 2754 Elmore County, Alabama, and contains 27.57 acres, more or
- less, being Parcel 1 on survey dated February 11, 2022, a copy
- 2756 of which is attached hereto.
- 2757 **11-02-03-4-001-019.701- (2024/25011)**
- 2758 Lot 1 of Jack's Family Restaurants Addition to
- 2759 Eclectic, as the same appears of record in Plat Book 33, Page
- 2760 35, in the Office of the Judge of Probate of Elmore County,
- 2761 Alabama.
- 2762 TOGETHER WITH benefitting aspects more particularly
- 2763 described in that certain Restrictive Covenant and Easements
- 2764 Agreement recorded on September 25, 2023, in RLPY 2023, Page
- 2765 43872 in the Office of the Judge of Probate of Elmore County,
- 2766 Alabama.
- 2767 **11-06-23-2-001-004.710 (2024/39868)**
- 2768 Lot 9, Bellwood Place Plat 1, as the same is recorded
- 2769 in the Office of the Judge of Probate, Elmore County, Alabama,
- 2770 in Plat Book 32, Page 53
- 2771 **11-06-14-4-001-020.003 (2024/16076)**
- 2772 Approx. 7.94 AC all in Town Limits



2773 **11-06-13-1-001-013.000 - (134/451)**

A parcel of land described as follows: from the 2774 2775 Northeast corner of Section 13, Township 19 North, Range 20 2776 East of Elmore County, Alabama, go South 4° 30' East for a distance of 773.0 feet to the point of beginning. FROM SAID 2777 2778 POINT OF BEGINNING go thence 73° 19' West for a distance of 2779 797.0 feet; go thence South 4° 30' East for a distance of 559.0 feet' go thence North 73° 19' West for a distance of 2780 2781 797.0 feet 4° 30' West a distance of 559.0 feet east back to 2782 the point of beginning; said land lying in the East Half of 2783 the Northeast quarter of Section 13, Township 19 North, Range 2784 20 East in Elmore County, Alabama, and containing 10 acres, 2785 more or less. It is understood that a strip of land 30 feet in 2786 width along the highway had been deeded to Elmore County, Alabama for a road right of way. 2787

11-02-10-4-001-021.000 - (2005/7121)

2788

2789 Commence at the Southeast corner of Section 10, 2790 Township 19 North, Range 20 East, Elmore County, Alabama; 2791 thence North 00 deg. 00 min. 00 sec. East, 1422.35 feet; 2792 thence North 90 deg. 00 min. 00 sec. West, 486.67 feet to an 2793 iron pin, said point being the Point of Beginning; thence 2794 South 43 deg. 37 min. 32 sec. West, 152.56 feet to an iron 2795 pin; thence South 04 deg. 08 min. 19 sec. East, 79.74 feet to 2796 an iron pin; thence South 82 deg. 46 min. 38 sec. East, 101.78 2797 feet to an iron pin; thence South 86 deg. 05 min. 47 sec. 2798 East, 75.80 feet to an iron pin; thence South 10 deg. 29 min. 2799 06 sec. West, 130.44 feet to an iron pin; thence South 04 deg. 2800 26 min. 04 sec. East, 482.20 feet to an iron pin; thence South



- 2801 88 deg. 13 min. 25 sec West, 302.63 feet to an iron pin; 2802 thence North 01 deg. 17 min. 47 sec. West, 1150.57 feet to an 2803 iron pin on the south right of way of Alabama Highway No. 63, 2804 Kowaliga Road, 60' R.O.W.; thence South 65 deg. 51 min. 58 2805 sec., East, along said right of way, 197.78 feet to an iron pin; thence leaving said right of way, South 21 deg. 16 min. 2806 2807 40 sec. West, 295.69 feet to an iron pin; thence North 78 deg. 2808 00 min. 32 sec. East, 163.65 feet to an iron pin; thence South 2809 71 deg. 20 min. 58 sec. East, 4.86 feet to the point of 2810 beginning.
- The above-described property lies in the East half of the Southeast Quarter of Section 10, Township 19 North, Range 2813 20 East, Elmore County, Alabama, and contains 5.67 acres, more or less.

11-02-10-3-001-003.010 - (2013/67288)

2815

2828

2816 Begin at the Northeast Corer of the Northeast Quarter 2817 of the Southwest Quarter of Section 10, Township 19, Range 20; 2818 run thence South along Half section line, a distance of 630 2819 feet to the Point of Beginning of the parcel herein to be 2820 described. From said Point of Beginning, continue thence South 2821 along said Half section line, a distance of 510 feet to the Northeast Corner of parcel owned by McKee; run thence West 2822 2823 along the North line of said parcel, a distance of 420 feet; 2824 run thence North, a distance of 510 feet; run thence East, a 2825 distance of 420 feet to the Point of Beginning. Said parcel 2826 being in the Northeast Quarter of the Southwest Quarter of 2827 Section 10, Township 19, Range 20.

Also, a non-exclusive easement for ingress and egress



2829 50 feet in width, extending Westerly of even width from the 2830 Northwest Corner of the above-described lot to the West line 2831 of said Northeast Quarter of the Southwest Quarter of said 2832 Section 10, and thence in a Northerly direction along a 2833 presently existing 50 feet wide easement, as presently 2834 located, to an easement along the North line of said Northeast 2835 Quarter of the Southwest Quarter; thence Westerly along said 2836 easement, as presently located, and being a 50 feet wide 2837 easement, to the East line of Alabama Highway No. 170 (Georgia 2838 paved road).

11-06-23-2-001-004.709 - (2024/58702)

2839

2840 Commence at the NE corner of the NW 1/4 of the NW 1/42841 of Section 23, T19N, R20E, Elmore County, Alabama; thence 2842 South 00 deg 54 min 22 sec East a distance of 336.00 feet to a 2843 2" pipe and the Point of Beginning; thence South 89 deg 03 min 36 sec West a distance of 829.20 feet to a 1/2" rebar capped 2844 2845 Martin CA-563-LS; thence South 00 deg 07 min 03 sec East a 2846 distance of 167.70 feet to a 1/2" rebar (Martin) on the North Right of Way of Bellwood Drive (50° ROW); thence South 03 deg 2847 2848 22 min 33 sec East a distance of 50.08 feet to a 1/2" rebar 2849 (Martin) on the South Right of Way of said Bellwood Drive; 2850 thence South 00 deg 07 min 03 sec East a distance of 389.58 2851 feet to a 1/2" rebar (Martin) on the North Right of Way of 2852 Bell Road (50° ROW); thence South 21 deg 20 min 14 sec West a 2853 distance of 53.72 feet to a 1/2" rebar (Martin) on the South 2854 Right of Way of Bell Road (50" ROW); thence South 01 deg 05 2855 min 32 sec West a distance of 332.38 feet to a 1/2" rebar 2856 (Martin); thence South 89 deg 43 min 03 sec East a distance of



2857 859.76 feetto a 1/2" rebar capped Traylor; thence North 00 deg 2858 08 min 45 sec East a distance of 483.28 feet to a 1/2" rebar 2859 capped Burke; thence North 00 deg 20 min 44 sec West a 2860 distance of 263.70 feet to a 1" pipe; thence North 01 deg 52 2861 min 16 sec West a distance of 260.64 feet to a 2" pipe and the 2862 Point of Beginning. Said Parcel containing 19.31 acres more or 2863 less and lying in the NW 1/4 of the NW 1/4 of Section 23, 2864 T19N, R20E, Elmore County, Alabama.

2865 AND

2866

2867

2868

2869

Lots 4, 8, and 15 of Bellwood Place Plat #1, as the same is recorded in the Office of the Judge of Probate of Elmore County, Alabama in Plat Book 32 at Page 53.

11-06-14-3-001-022.036 - (2023/17177)

2870 Commence at an iron pin at the NE corner of Lot 8, 2871 River Stone Plat No. 2, as recorded in the office of the Judge 2872 of Probate, Elmore County, Alabama, in Plat Book 26, Page 14; 2873 thence North 71 degrees 18 minutes 24 seconds West, along the north line of said Lot 8, 202.97 feet to an iron pin on the 2874 2875 east right of way of River Stone Court; thence northerly along 2876 the east line of said right of way/cul-de-sac and curve to the 2877 left having a radius of 50.00 feet, 56.12 feet, chord being 2878 North 39 degrees 35 minutes 11 seconds East, 53.22 feet to an 2879 iron pin, said point being the POINT OF BEGINNING; thence 2880 continue along said right of way and curve, 56.12 feet, chord 2881 being North 24 degrees 43 minutes 03 seconds West, 53.22 feet 2882 to an iron pin; thence leaving said right of way, North 21 2883 degrees 02 minutes 58 seconds East, 316.87 feet to an iron 2884 pin; thence South 75 degrees 23 minutes 03 seconds East,



- 2885 238.61 feet to an iron pin; thence South 19 degrees 26 minutes 2886 05 seconds West, 372.26 feet to an iron pin; thence North 71 2887 degrees 18 minutes 24 seconds West, 209.64 feet to the point 2888 of beginning.
- 2889 11-05-15-1-001-017.007 - (R73/F143)
- 2890 Lots 2 & 3 of Block 4 of the Town of Eclectic, 2891 according to map recorded in the Probate Office of Elmore 2892 County, Alabama; said lots being bounded by Timmerman street 2893 and Main Street in the Town of Eclectic.
- 2894 11-06-14-3-001-022.032 - (2023/30565)
- 2895 Lot 8 of River Stone Plat No. 2, as the same is 2896 recorded in the Office of the Judge of Probate of Elmore 2897 County, Alabama in Plat Book 26, at Page 14.
- 2898 11-02-03-4-001-002.000 - (2023/3682)

2910

2911

2912

- 2899 BEGIN AT A 1/2" REBAR FOUND AT THE SW CORNER OF THE NE 2900 1/4 OF THE SE 1/4 OF SECTION 3, T19N, R20E, ELMORE COUNTY, ALABAMA; THENCE RUN NO0°53'55"W, ALONG 1/4 SECTION LINE, A 2901 DISTANCE OF 441.49 FEET TO A 1/2" CAPPED REBAR SET (CA-1037); 2902 2903 THENCE RUN S88°48'12"W, A DISTANCE OF 438.69 FEET TO A 1/2" 2904 CAPPED REBAR SET (CA-1037) ON THE EAST RIGHT OF WAY LINE OF 2905 KOWALIGA ROAD (ALABAMA HIGHWAY 63, 80' RIGHT OF WAY WIDTH); 2906 THENCE RUN N34°31'54"E, ALONG SAID RIGHT OF WAY LINE, A 2907 DISTANCE OF 358.39 FEET TO A 2" FLAT BAR FOUND; THENCE LEAVING SAID RIGHT OF WAY LINE RUN N85°45'06"E, A DISTANCE OF 240.66 2908 2909 FEET TO A 3/4" OPEN TOP PIPE FOUND; THENCE RUN N12°06'02"E, A DISTANCE OF 151.77 FEET TO A 3/4" OPEN TOP PIPE FOUND; THENCE
 - CAPPED REBAR SET (CA-1037) IN THE CENTERLINE OF A GRAVEL ROAD

CONTINUE N12°06'02"E, A DISTANCE OF 20.00 FEET TO A 1/2"



- 2913 (VACATED JOHNSON STREET); THENCE RUN N85°01'29"E, ALONG THE 2914 CENTERLINE OF SAID ROAD, A DISTANCE OF 502.91 FEET TO A 1/2" 2915 CAPPED REBAR SET (CA-1037); THENCE RUN N82°50'01"E, ALONG THE 2916 CENTERLINE OF SAID ROAD, A DISTANCE OF 572.73 FEET TO A 1/2" 2917 CAPPED REBAR SET (CA-1037) ON THE SOUTHWEST RIGHT OF WAY LINE 2918 OF CENTRAL AVENUE (80' RIGHT OF WAY WIDTH); THENCE RUN 2919 SOUTHEASTERLY ALONG SAID RIGHT OF WAY LINE BEING A CURVE TO 2920 THE LEFT (RADIUS=1950.08') A CHORD BEARING AND DISTANCE OF S39°06'17"E, 387.10 FEET TO A 1/2" CAPPED REBAR SET (CA-1037) 2921 AT THE END OF SAID CURVE; THENCE RUN S44°43'55"E, ALONG SAID 2922 2923 RIGHT OF WAY LINE, A DISTANCE OF 391.93 FEET TO A 1/2" CAPPED REBAR SET (CA-1037) AT THE BEGINNING OF A CURVE TO THE RIGHT; 2924 2925 THENCE RUN SOUTHEASTERLY ALONG SAID RIGHT OF WAY LINE AND 2926 CURVE (RADIUS=1597.02') A CHORD BEARING AND DISTANCE OF 2927 S41°37'31"E, 223.51 FEET TO A 1/2" CAPPED REBAR SET (CA-1037); THENCE LEAVING SAID RIGHT OF WAY LINE RUN S03°51'01"W, A 2928 2929 DISTANCE OF 262.50 FEET TO A 1/2" CAPPED REBAR SET (CA-1037) 2930 ON THE SOUTH LINE OF THE NW 1/4 OF THE SW 1/4 OF SECTION 2, 2931 T19N, R20E; THENCE RUN S89°30'22"W, ALONG SAID SOUTH LINE, A 2932 DISTANCE OF 425.00 FEET TO A 1"x1" STEEL BAR FOUND AT THE SW 2933 CORNER OF SAID NW 1/4 OF THE SW 1/4; THENCE RUN S89°16'16"W, 2934 ALONG 1/4 SECTION LINE, A DISTANCE OF 1328.88 FEET TO THE 2935 POINT OF BEGINNING. 2936 THE ABOVE DESCRIBED PROPERTY LIES IN THE NORTH 1/2 OF 2937 THE SE 1/4 OF SECTION 3 AND THE NW 1/4 OF THE SW 1/4 OF SECTION 2, ALL IN T19N, R20E, ELMORE COUNTY, ALABAMA AND 2938 CONTAINS 36.07 ACRES, MORE OR LESS. 2939
- 2940 **11-06-14-3-001-022.038 (2023/15750)**



2941 Lot 12 according to the Administrative Subdivision Plat
2942 of Riverstone Plat 3 as the same appears of record in the
2943 Office of the Judge of Probate of Elmore County, Alabama, in
2944 Plat Book 30 at Page 11.

11-06-23-3-001-002.003 - (2015/34659)

2945

2946

2947

2948

2949

2950

2951

2952

2953

2954

2955

2958

Commencing at the Southwest corner of the Southwest quarter of the Southwest quarter of Section 23, Township 19, Range 20; thence North 1320 feet to an iron post and the point of beginning of the tract of land to be described; thence East 813.20 feet to an iron post and the west right of way of Gravel Road; thence North 22 deg. and 15 min. West 245.61 feet to an iron post; thence West 722.50 feet to an iron post; thence South 220.55 feet to an iron post and the point of beginning containing 4.30 acres more or less and being located in Section 23, Township 19, Range 20, Elmore County, Alabama.

2956 Also, a 1995 Clayton Atlantis Mobile Home VIN: 2957 CLAG37372TN is conveyed herewith.

11-06-23-3-001-002.005 - (2011/41532)

2959 PARCEL ONE: Commencing at the Northeast corner of the 2960 Southwest Quarter of the Northwest Quarter, Section 23, 2961 Township 19, Range 20; thence South 1573.30 feet to an IP; 2962 thence West 354.53 feet to an IP and the point of beginning; 2963 thence South 6degrees West 210.0 feet to an IP; thence East 2964 208.67 feet to an IP and ROW of gravel road; thence Northerly 2965 along ROW of gravel road 208.67 feet to an IP; thence West 2966 208.67 feet to an IP and the point of beginning.

2967 Said parcel containing 1 acre, more or less, being 2968 located in Section 23, Township 19, Range 20, Elmore County,



2969 Alabama.

2981

2970 PARCEL TWO: Commencing at the Northeast corner of the 2971 Southwest Quarter of the Northwest Quarter of Section 23, 2972 Township 19, Range 20, thence South 1573.30 feet to an IP; 2973 thence West 354.53 feet to an IP and the Point of Beginning; 2974 thence South 6 degrees West 210.0 feet to an IP; thence West 2975 396.90 feet to an IP; thence North 214.10 feet to an IP; 2976 thence 419 feet East more or less to an IP and the Point of 2977 Beginning.

Said parcel of land as described above containing 1.90 acres more or less being located in Section 23, Township 19, Range 20 in Elmore County, Alabama.

11-05-15-4-001-028.000 - (2020/10214)

Lots No. 22, 23, 24, 28, 29, and 30 of the Brookhaven Subdivision as shown by plat dated June 3, 1960 and recorded in the Office of the Judge of Probate of Elmore County, Alabama, in Plat Book 4, at page 80.

2986 ALSO: The Southeast quarter of the Southeast quarter 2987 (SE 1/4 of SE 1/4) of Section Fifteen (15), Township Nineteen 2988 (19), Range Twenty (20), LESS AND EXCEPT: a parcel of land 2989 containing two acres, more or less, described as follows: 2990 Beginning at a point in the center of the Wetumpka-Eclectic 2991 Highway (State Hwy 63) where the section line running east and 2992 west between Section 14 and 23 crosses said highway, run 2993 thence west along said section line 295 feet; thence due north 2994 295 feet, thence due east to the center of said highway, 2995 thence south along the center of said highway to the point of 2996 beginning, containing 2 acres, more or less. ALSO LESS AND



2997 EXCEPT all that part of the above described real estate which 2998 is a part of the Brookhaven Subdivision as shown by plat dated 2999 June 3, 1960, and recorded in the Office of the Judge of 3000 Probate of Elmore County, Alabama, in Plat Book 4, Page 80 3001 (other than Lots 22, 23, 24, 28, 29 and 30 of Brookhaven 3002 Subdivision which are specifically covered by this deed and 3003 are conveyed hereby). Situated in the SE 1/4 of the SE 1/4 and 3004 the NW 1/4 of the SE 1/4 of Section 15, Township 19 North, 3005 Range 20 East. Deed Reference Roll 3 Frame 835 and Roll 120 3006 Frame 2164.

11-06-23-2-001-004.716 - (2024/58702)

3007

3008 Commence at the NE corner of the NW 1/4 of the NW 1/43009 of Section 23, T19N, R20E, Elmore County, Alabama; thence 3010 South 00 deg 54 min 22 sec East a distance of 336.00 feet to a 3011 2" pipe and the Point of Beginning; thence South 89 deg 03 min 3012 36 sec West a distance of 829.20 feet to a 1/2" rebar capped 3013 Martin CA-563-LS; thence South 00 deg 07 min 03 sec East a distance of 167.70 feet to a 1/2" rebar (Martin) on the North 3014 Right of Way of Bellwood Drive (50 ROW); thence South 03 deg 3015 3016 22 min 33 sec East a distance of 50.08 feet to a 1/2" rebar 3017 (Martin) on the South Right of Way of said Bellwood Drive; 3018 thence South 00 deg 07 min 03 sec East a distance of 389.58 3019 feet to a 1/2" rebar (Martin) on the North Right of Way of 3020 Bell Road (50° ROW); thence South 21 deg 20 min 14 sec West a 3021 distance of 53.72 feet to a 1/2" rebar (Martin) on the South 3022 Right of Way of Bell Road (50" ROW); thence South 01 deg 05 3023 min 32 sec West a distance of 332.38 feet to a 1/2" rebar 3024 (Martin); thence South 89 deg 43 min 03 sec East a distance of



3025 859.76 feet to a 1/2" rebar capped Traylor; thence North 00 3026 deg 08 min 45 sec East a distance of 483.28 feet to a 1/2" 3027 rebar capped Burke; thence North 00 deg 20 min 44 sec West a 3028 distance of 263.70 feet to a 1" pipe; thence North 01 deg 52 3029 min 16 sec West a distance of 260.64 feet to a 2" pipe and the 3030 Point of Beginning. Said Parcel containing 19.31 acres more or 3031 less and lying in the NW 1/4 of the NW 1/4 of Section 23, 3032 T19N, R20E, Elmore County, Alabama.

3033 AND

3034

3035

3036

3037

Lots 4, 8, and 15 of Bellwood Place Plat #1, as the same is recorded in the Office of the Judge of Probate of Elmore County, Alabama in Plat Book 32 at Page 53.

11-02-03-4-001-020.000 - (2023/14544)

3038 Begin at an iron pin at the SE corner of Section 3, 3039 TI9N, R20E, Elmore County, Alabama; thence South 88 degrees 53 3040 minutes 13 seconds West, along the south line of Section 3, 3041 1325.77 feet to an iron pin; thence North 00 degrees 21 3042 minutes 52 seconds West, along 1/4 section line, 1328.45 feet 3043 to an iron pin; thence North 89 degrees 13 minutes 25 seconds 3044 East, along 1/4 section line, 1332.13 feet to an iron pin; 3045 thence North 89 degrees 15 minutes 19 seconds East, along 1/4 section line, 602.72 feet to an iron pin (railroad spike) on 3046 3047 the west right of way of Central Avenue, 80' R.O.W.; thence 3048 South 23 degrees 50 minutes 09 seconds East, along said right 3049 of way, 94.91 feet to an iron pin at the NE corner of Lot 8, 3050 Central Place Subdivision Plat No. 1, as recorded in the 3051 office of the Judge of Probate of Elmore County, Alabama, in 3052 Plat Book 16, Page 46; thence leaving said right of way, South

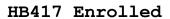


3053 89 degrees 22 minutes 24 seconds West, along the north line of 3054 said Lot 8, 193.28 feet to an iron pin at the NW corner of 3055 said Lot 8; thence South 89 degrees 12 minutes 15 seconds 3056 West, 447.67 feet to an iron pin on the east line of Section 3057 3; thence South 00 degrees 05 minutes 06 seconds East, along 3058 said section line, 1233.40 feet to the point of beginning. The 3059 above-described property lies in the SE 1/4 of the SE 1/4 of 3060 Section 3, and the SW 1/4 of the SW 1/4 of Section 2, all in 3061 TI9N, R20E, Elmore County, Alabama, and contains 41.65 acres, more or less, according to the survey of Ronald Burke, Ala. 3062 3063 License No. 16670, dated August 10, 2022.

11-06-23-3-001-002.013 - (2007/73549)

3064

3065 Begin at an iron pin at the NW corner of the SW 1/4 of 3066 the SW 1/4 of Section 23, TI9N, R20E, Elmore County, Alabama; 3067 thence South 84 degrees 00 minutes 53 seconds East, 133.97 3068 feet to an iron pin; thence South 02 degrees 38 minutes 22 3069 seconds West, 580.44 feet to an iron pin; thence South 86 3070 degrees 13 minutes 56 seconds East, 629.34 feet to an iron 3071 pin; thence South 14 degrees 28 minutes 01 seconds West, 59.62 3072 feet to an iron pin; thence South 67 degrees 33 minutes 32 3073 seconds West, 38.60 feet to an iron pin; thence South 02 3074 degrees 16 minutes 17 seconds West, 132.92 feet to an iron 3075 pin; thence North 86 degrees 14 minutes 18 seconds West, 3076 716.39 feet to an iron pin on the west line of Section 23; 3077 thence North 02 degrees 36 minutes 42 seconds East, along said 3078 section line, 794.25 feet to the point of beginning. Lying in 3079 the SW 1/4 of the SW 1/4 of Section 23, T19N, R20E, Elmore 3080 County, Alabama, and contains 5.28 acres more or less.





3081	CENTERLINE DESCRIPTION OF 20 FOOT-IN-WIDTH
3082	INGRESS/EGRESS EASEMENT FOR ACCESS TO PUBLIC ROAD:
3083	Commence at an iron pin at the NW corner of the SW $1/4$
3084	of the SW 1/4 of Section 23, Township 19 North, Range 20 East,
3085	Elmore County, Alabama; thence South 84 degrees 00 minutes 53
3086	seconds East, 133.97 feet to an iron pin; thence South 02
3087	degrees 38 minutes 22 seconds West, 580.44 feet to an iron
3088	pin; thence South 86 degrees 13 minutes 56 seconds East,
3089	629.34 feet to an iron pin; thence South 14 degrees 28 minutes
3090	01 seconds West, 48.03 feet to a point on the centerline of
3091	existing gravel drive, said point being the POINT OF
3092	BEGINNING; thence Easterly along centerline of said gravel
3093	drive and easement, the following five (5) calls: 1) North 68
3094	degrees 36 minutes 38 seconds East, 57.74 feet; 2) North 84
3095	degrees 27 minutes 10 seconds East, 51.80 feet; 3) North 86
3096	degrees 54 minutes 10 seconds East, 71.73 feet; 4) South 82
3097	degrees 22 minutes 31 seconds East, 92.84 feet; 5) North 60
3098	degrees 49 minutes 59 seconds East, 14,70 feet to a point on
3099	the West margin of Mocking Bird Lane.
3100	ALSO: 1996 CLAY 6000 MANUFACTURED HOME VIN #
3101	CAP000496TNA/B
3102	11-06-23-2-001-004.705 - (2024/64888)
3103	Lot 4, Bellwood Place Plat 1, as the same is recorded
3104	in the Office of the Judge of Probate of Elmore County,
3105	Alabama, in Plat Book 32, at Page 53.
3106	11-06-14-3-001-022.039 - (2023/41515)
3107	LOT 13 ACCORDING TO THE ADMINISTRATIVE SUBDIVISION PLAT
3108	OF RIVERSTONE PLAT 4 AS THE SAME APPEARS OF RECORD IN THE



- 3109 OFFICE OF THE JUDGE OF PROBATE OF ELMORE COUNTY, ALABAMA IN 3110 PLAT BOOK 30, PAGE 12.
- 3111 **11-06-23-1-001-001.000 (2003/31168)**
- All that part of the North Half of the North Half of
 the Northeast Quarter of Section 23, Township 19 North, Range
 20 East, which lies East of the Eclectic-Fleahop paved road
 less and except one acre conveyed to David Shores and one acre
 conveyed to Patrick Don Taunton. The lands herein conveyed
 contain 38 acres, more or less.
- 3118 Deed Reference: Card #16598
- 3119 **11-06-23-2-001-008.005 (R82/F261)**
- 3120 Commencing at the Northwest corner of the Southwest 1/4 3121 of the Northwest 1/4 of Section 23, Township 19, Range 20; 3122 thence East 431.50 feet; thence South 834.84 feet to an IP and 3123 the point of beginning; thence South 313.06 feet to an IP; 3124 thence East 888.50 feet to an IP; thence North 313.06 feet to 3125 an IP; thence West 868.50 feet to an IP and the point of 3126 beginning: said parcel of land as described above containing 3127 6.30 acres: more or less, and being located in Section 23, 3128 Township 19, Range 20, Elmore County, Alabama.
- 3129 This conveyance is made subject to that certain 3130 mortgage held by Wingard.
- 3131 **11-02-03-3-001-009.000 (2019/53830)**
- All the lands (1954, Bk 102, Pg 326 Elmore Co.) on the
 west side of the Eclectic-Alexander City Paved Highway and
 south of Central Paved Highway in the West-half of the
 Southeast quarter and East-half of the Southwest quarter,
 Section 3, Township 19, Range 20. Bounded on the south by E.R.



3137 Lanier and Harvey Hornsby, on the west by Daniel, on the north

3138 by Mrs. Hutler and Central Paved Highway, and on the east by

Taylor and Hornsby. Being in all herein conveyed 40 acres,

3140 more or less.

3139

3141

11-06-23-3-001-002.011 - (2007/3282)

3142 Commence at an iron pin at the SE corner of the SW 1/4 3143 of the SW 1/4 of Section 23, Township 19 North, Range 20 East, 3144 Elmore County, Alabama; thence North 02 degrees 39' 33" East 3145 along quarter section line for 2383.72 feet to an iron pin, 3146 said point being the point of beginning; thence North 84 3147 degrees 36' 47" West for 729.42 feet to an iron pin on the 3148 East margin of Mockingbird Lane, private gravel road; thence 3149 North 17 degrees 26' 20" West along said margin of road for 3150 216.77 feet to an L,V iron pin; thence leaving said road South 3151 84 degrees 36'47" East for 208.67 feet to an iron pin; thence 3152 North 17 degrees 26' 20" West for 208.67 feet to an iron pin; 3153 thence South 84 degrees 36' 47" East for 667.11 feet to an 3154 iron pin on the East line of the SW 1/4 of the NW 1/4 of Section 23; thence South 02 degrees 39 minutes 33" West along 3155 3156 quarter section line for 392.56 feet to the point of 3157 beginning.

The above described property lies in the NW 1/4 of the SW 1/4 and the SW 1/4 of the NW 1/4 of Section 23, Township 19

North, Range 20 East, Elmore County, Alabama, and containing

6.30 acres, more or less.

3162 According to survey dated May 31, 1993.

Also, a nonexclusive easement for ingress and egress
and installation of utilities over, across and under the road



known as Mockingbird Lane from highway 63 to the property

conveyed above. The grantors reserve the right to the joint

use of the easement with the grantees, their heirs and

assigns. The purpose of this easement is to provide the

grantee access to their property if Mockingbird Lane is not a

public road.

11-01-12-3-001-012.000 - (P2009/183LWT)

3171

3172

3173

3174

3175

3176

3177

3178

3179

3180

As a point of beginning, commence 30 feet east of the northeast corner of the Dunn Lot, thence run east 350 feet or to the west line of the Bryant property, thence run South 163.4 feet or to the Eclectic and Tallassee right-of-way, thence run west along said right-of-way 350 feet, thence north 163.4 feet or to the point of beginning. said plot of ground being in the southeast quarter of the southwest quarter of Section 12, Township 19, Range 20.

11-05-22-1-001-006.000 - (2014/53968)

3181 Commence at an iron pin marking the Northwest Corner of 3182 the Southwest Quarter of the Northeast Quarter of Section 22, 3183 Township 19 North, Range 20 East, Elmore County, Alabama; 3184 thence leaving said Corner South 89 deg. 45 min. 24 sec. East 3185 140.00 feet to an iron pin, said point being the Point of 3186 Beginning for the following described parcel of land; thence 3187 leaving said Point of Beginning continue South 89 deg. 45 min. 3188 24 sec. East 2486.80 feet to an iron pin lying along the Westerly Right of Way of Alabama Highway No. 63 (a.k.a. Claud 3189 3190 Road-60' Right of Way); thence along said Right of Way South 15 deg. 17 min. 33 sec. West 732.83 feet to an iron pin; 3191 thence leaving said Right of Way North 87 deg. 30 min. 54 sec. 3192



- 3193 West 241.81 feet to an iron pin; thence South 09 deg. 18 min.
- 3194 00 sec. West 134.24 feet to an iron pin; thence South 80 deg.
- 3195 13 min. 08 sec. East 221.48 feet to an iron pin lying along
- 3196 said Right of Way; thence along said Right of Way South 15
- 3197 deg. 27 min. 42 sec. West 483.05 feet to an iron pin; thence
- 3198 leaving said Right of Way South 89 deg. 19 min. 44 sec. West
- 3199 2246.73 feet to an iron pin; thence North 00 deg. 03 min. 33
- 3200 sec. West 825.54 feet to an iron pin lying along a fence line;
- 3201 thence along said fence line North 03 deg. 51 min. 56 sec.
- 3202 West 116.29 feet to an iron pin; thence North 02 deg. 27 min.
- 3203 31 sec. West 259.65 feet to an iron pin; thence North 02 deg.
- 3204 04 min. 58 sec. East 33.70 feet to an iron pin; thence leaving
- 3205 said fence line a chord bearing and distance of North 47 deg.
- 3206 17 min. 23 sec. East 197.99 feet (radius is 850.00 feet) to
- 3207 the Point of Beginning.
- 3208 Said described parcel of land lying in the South Half
- 3209 of the Northeast Quarter and the Southeast Quarter of the
- 3210 Northwest Quarter of Section 22, Township 19 North, Range 20
- 3211 East, Elmore County, Alabama and containing 74.49 acres, more
- 3212 or less. According to survey dated September 19, 2006.
- 3213 **11-06-13-2-001-001.000 (2023/21578)**
- 3214 NOT INCLUDED
- 3215 **11-02-03-1-001-003.004 (2023/59015)**
- 3216 A PORTION OF PARCEL NO. 3 PLAT AS RECORDED IN THE
- 3217 OFFICE OF THE JUDGE OF PROBATE OF ELMORE COUNTY ALABAMA IN
- 3218 PLAT BOOK 14, PAGE 34 AND BEING MORE PARTICULARLY DESCRIBED AS
- 3219 FOLLOWS:
- 3220 BEGIN AT A 1/2" CAPPED REBAR FOUND AT THE SE CORNER OF



- 3221 SAID PARCEL NO. 3; THENCE RUN N38°47°00W, A DISTANCE OF 180.49
- 3222 FEET TO A 1/2" CAPPED REBAR FOUND (BURKE); THENCE RUN
- 3223 N43°24'23"E, A DISTANCE OF 206.64 FEET TO A 1/2" OPEN TOP PIPE
- 3224 FOUND; THENCE RUN S04°21°42"W, A DISTANCE OF 74.58 FEET TO A
- 3225 1/2" OPEN TOP PIPE FOUND; THENCE RUN S11°42'36"W, A DISTANCE
- 3226 OF 35.75 FEET TO A 1/2" CAPPED REBAR FOUND (BURKE); THENCE RUN
- 3227 S06°13'06"W, A DISTANCE OF 148.25 FEET TO A 1/2" CAPPED REBAR
- 3228 FOUND (BURKE); THENCE RUN 500°04'19"E, A DISTANCE OF 34.07
- 3229 FEET TO THE POINT OF BEGINNING.
- 3230 THE ABOVE DESCRIBED PROPERTY LIES IN THE SW 1/4 OF THE
- 3231 NE 1/4 OF SECTION 3, T19N, R20E, ELMORE COUNTY, ALABAMA AND
- 3232 CONTAINS 0.41 ACRES, MORE OR LESS.
- 3233 ACCORDING TO SURVEY DATED APRIL 13TH, 2023.
- 3234 **11-02-10-2-001-007.004 (2016/21514)**
- 3235 Commence at the Southeast Corner of the Northwest 1/4
- 3236 of Section 10, T-19-N, R-20-E, Elmore County, Alabama; thence
- 3237 leaving said corner North 89 deg. 35 min. 37 sec. West 1462.20
- 3238 feet to a point lying along the westerly right of way of
- 3239 Alabama Highway No. 170 (A.K.A. Georgia Road 80' Right of
- 3240 Way); thence along said right of way North 23 deg. 18 min. 01
- 3241 sec. East 118.98 feet to an iron pin; thence continue along
- 3242 said right of way North 23 deg. 42 min. 55 sec. East 39.72
- 3243 feet to an iron pin, said point being the Point of Beginning
- 3244 for the following described parcel of land; thence leaving
- 3245 said Point of Beginning and said right of way North 58 deg. 00
- 3246 min. 44 sec. West 163.95 feet to an iron pin; thence North 49
- deg. 08 min. 56 sec. West 84.96 feet to an iron pin; thence
- 3248 North 02 deg. 07 min. 46 sec. East 106.09 feet to an iron pin;





thence South 57 deg. 59 min. 22 sec. East 285.44 feet to an iron pin lying along said westerly right of way of Alabama

Highway No. 170; thence along said right of way South 23 deg.

3252 42 min. 57 sec. West 106.09 feet to the Point of Beginning.

3253 Said described parcel of land lying in the Northwest
3254 1/4 of Section 10, T-19-N, R-20-E, Elmore County, Alabama and
3255 containing 0.62 acres more or less.

11-06-13-1-001-008.003 - (2021/16409)

3256

3257 Beginning at the 1/2" pipe purported to be the SW 3258 corner of the NE 1/4 of the NW 1/4 of Section 13, T19N, R20E, 3259 Elmore County, Alabama; thence South 00 deg 07 min 25 sec East a distance of 315.45 feet to a 1/2" pipe; thence South 00 deg 3260 3261 21 min 52 sec West a distance of 283.10 to a 1/2" capped 3262 rebar; thence South 00 deg 05 min 56 sec West a distance of 3263 240.77 feet to a 1/2" rebar capped Martin CA-563-LS; thence 3264 South 00 deg 19 min 24 sec East a distance of 406.45 feet to a 3265 1" crimped top pipe on the East Right of Way of South Ann 3266 Street (60' ROW); thence along said Right of Way of said road, 3267 along a curve to the right, said curve having a radius of 8220.84 feet and a chord of South 29 deg 34 min 33 sec East a 3268 3269 distance of 112.94 feet to a 1/2" rebar (Martin); thence 3270 leaving said Right of Way of said road, North 35 deg 24 min 31 3271 sec East a distance of 210.44 feet to a 1/2" rebar (Martin); 3272 thence North 64 deg 54 min 21.sec East a distance of 152.56 3273 feet to a 1/2" rebar (Martin); thence South 37 deg 40 min 45 3274 sec East a distance of 157.13 feet to a 1/2" rebar (Martin); 3275 thence North 58 deg 00 min 49 sec East a distance of 156.83 3276 feet to a 1/2" rebar (Martin); thence North 75 deg 12 min 52



```
3277
       sec East a distance of 86.44 feet to a 1/2" rebar (Martin);
3278
       thence North 39 deg 28 min 17 sec West a distance of 341.49
3279
       feet to a 1/2" rebar (Martin); thence North 10 deg 48 min 14
3280
       sec West a distance of 143.82 feet to a 1/2" rebar (Martin);
3281
       thence North 36 deg 38 min 33 sec West a distance of 71.59
3282
       feet to a 1/2" rebar (Martin): thence North 11 deg 06 min 17
3283
       sec West a distance of 145.61 feet to a 1/2" rebar (Martin);
3284
       thence North 34 deg 59 min 57 sec East a distance of 352.57
3285
       feet to a 1/2" rebar (Martin); thence North 54 deg 57 min 44
       sec East a distance of 136.87 feet to a 1/2" rebar (Martin);
3286
3287
       thence North 60 deg 27 min 23 sec East a distance of 153.18
       feet to a 1/2" rebar (Martin); thence North 21 deg 57 min 56
3288
3289
       sec West a distance of 112.64 feet to a 1/2" rebar (Martin);
3290
       thence North 29 deg 48 min 57 sec East a distance of 37.30
3291
       feet to a 1/2" rebar (Martin); thence South 77 deg 44 min 08
       sec East a distance of 79.46 feet to a 1/2" rebar (Martin);
3292
3293
       thence South 53 deg 35 min 24 sec East a distance of 96.62
3294
       feet to a 1/2" rebar (Martin); thence South 39 deg 43 min 47
3295
       sec East a distance of 53.25 feet to a 1/2" rebar (Martin);
3296
       thence South 11 deg 06 min 58 sec East a distance of 66.25
3297
       feet to a 1/2" rebar (Martin); thence South 36 deg 29 min 57
3298
       sec West a distance of 51.93 feet to a 1/2" rebar (Martin);
3299
       thence South 72 deg 35 min 08 sec West a distance of 107.37
3300
       feet to a 1/2" rebar (Martin); thence South 39 deg 22 min 58
3301
       sec West a distance of 131.09 feet to a 1/2" rebar (Martin);
       thence South 06 deg 30 min 20 sec East a distance of 151.67
3302
       feet to a 1/2" rebar (Martin); thence North 74 deg 25 min 05
3303
3304
       sec East a distance of 363.46 feet to a 1/2" rebar (Martin);
```





```
3305
       thence South 66 deg 33 min 33 sec East a distance of 132.16
3306
       feet to a 1/2" rebar (Martin); thence South 08 deg 58 min 25
3307
       sec East a distance of 42.45 feet to a 1/2" rebar (Martin);
3308
       thence South 25 deg 16 min 16 sec West a distance of 92.81
3309
       feet to a 1/2" rebar (Martin); thence North 84 deg 38 min 06
3310
       sec East a distance of 78.92 feet to a 1/2" rebar (Martin);
       thence North 23 deg 52 min 53 sec East a distance of 189.74
3311
3312
       feet to a 1/2" rebar (Martin); thence North 15 deg 01 min 36
3313
       sec West a distance of 425.60 feet to a 1/2" rebar (Martin);
       thence North 07 deg 53 min 53 sec East a distance of 310.79
3314
3315
       feet to a 1/2" rebar (Martin); thence South 89 deg 35 min 33
       sec East a distance of 329.80 feet to a 1/2" rebar (Martin);
3316
3317
       thence North 15 deg 12 min 54 sec East a distance of 568.00
3318
       feet to a steel bar on the South Right of Way of Main Street
3319
       (50' ROW); thence along said Right of Way of said road the
       following three (3) courses: 1) North 46 deg 43 min 36 sec
3320
3321
       West, 201.63 feet; 2) along a curve to the left, said curve
3322
       having a radius of 903.83 feet and a chord of North 68 deg 19
3323
       min 38 sec West, 665.46 feet; 3) North 89 deg 55 min 49 sec
3324
       West a distance of 979.51 feet to a 1/2" rebar (Martin);
3325
       thence leaving said Right "of Way of said road, South 00 deg
3326
       03 min 54 sec West a distance of 893.46 feet to a 1/2" rebar
3327
       capped Burke 16670; thence South 00 deg 03 min 57 sec West a
3328
       distance of 408.25 feet to the Point of Beginning. Said Parcel
3329
       containing 62.37 acres more or less and lying in the NW 1/4 of
       Section 13, T19N, R20E, Elmore County, Alabama dated February
3330
       13, 2021.
3331
```

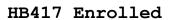
11-06-14-3-001-022.030 - (2017/21650)

3332



3333	Lot 6 of River Stone Plat. No 2, as the same is
3334	recorded in the Office of the Judge of Probate of Elmore
3335	County, Alabama at Plat Book 26, Page 14.
3336	11-01-12-4-001-002.000 - (2022/18582)
3337	PARCEL I (DEED REF: R170, PAGE 617)
3338	The North Half of the Southwest Quarter of the
3339	Southeast Quarter, containing 20 acres, more or less. Also,
3340	two acres in the Southeast corner of the West Half of the
3341	Northwest Quarter of the Southeast Quarter, described as
3342	follows: Beginning at a point 10 chains West of the Southeast
3343	corner of the Northwest Quarter of the Southeast Quarter
3344	(being the southeast corner of the West Half of the Northwest
3345	Quarter of the Southeast Quarter) running North 6.32 chains,
3346	thence West 3.16 chains, thence South 6.32 chains to the
3347	quarter section line, thence East along the quarter section
3348	line 3.16 chains to the point of beginning.
3349	All of the above described lands lying and being
3350	situated in Section 12, Township 19, Range 20, Elmore County,
3351	Alabama, and containing in the aggregate 22 acres, more or
3352	less.
3353	PARCEL Il (DEED REF: R139, PAGE 471)
3354	Thirteen and one half acres of land, more or less,
3355	being the East Half of the Northwest Quarter of the Southeast
3356	Quarter, less six and one half acres off of the South side
3357	thereof, situated in Section Twelve, Township Nineteen, and
3358	Range Twenty, in Elmore County, in State of Alabama.
3359	11-05-15-1-001-017.002 - (2000/33691)

3360 Parcel I





3361	Commence at the Northeast corner of Section 15,
3362	Township 19 North, Range 20 East, Elmore County, Alabama;
3363	thence South 81 deg. 25 min. West for 675.45 feet to a point
3364	on the South Right of Way of the Eclectic-Rushenville Road;
3365	thence Southwesterly along said Right of Waychord being South
3366	74 deg. 50 min. 20 sec. West for 231.92 feet to the Point of
3367	Beginning; thence South 02 deg. 30 min. 25 sec. East for
3368	478.96 feet; thence North 87 deg. 29 min. 35 sec. East 226.28
3369	feet; thence South 02 deg. 30 min. 25 sec. East 127.25 feet;
3370	thence North 87 deg. 29 min. 35 sec. East for 202.66 feet;
3371	thence South 11 deg. 37 min. 00 sec. East for 181.95 feet;
3372	thence South 83 deg. 41 min. 30 sec. West for 236.70 feet;
3373	thence South 04 deg. 59 min. 15 sec. East for 452.69 feet;
3374	thence South 57 deg. 38 min. 45 sec. West for 797.00 feet;
3375	thence North 02 deg. 30 min. 25 sec. West for 1434.34 feet to
3376	a point on the South Right of Way of the Eclectic-Rushenville
3377	Road; thence Northwesterly in a curve to the left, along said
3378	Right of Way chord being North 62 deg. 21 min. 15 sec. East
3379	for 163.19 feet; thence Northwesterly along said curve and
3380	Right of Way chord being North 60 deg. 00 min. East 212.96
3381	feet; thence Northeasterly in a curve to the right, along said
3382	Right of Way chord being North 63 deg. 30 min. 30 sec. East
3383	for 122.71 feet to the Point of Beginning.
3384	The above described property lies in the Northeast
3385	Quarter of Section 15, Township 19 North, Range 20 East,
3386	Elmore County, Alabama, and contains 20.0 acres, more or less.
3387	Parcel II (Deed Reference Roll 166, Frame 572)
3388	All of that portion lying West of a centerline of all



- 3389 of that part of Timmerman Street, located South of South Main 3390 Street between all of Block 5 and Lot 18 of Block 7 in the 3391 City of Eclectic, Elmore County, Alabama, according to a map 3392 of the city of Eclectic dated December 2, 1924, and recorded 3393 in the Office of the Judge of Probate, Elmore County, Alabama, 3394
- 3395 This conveyance is made subject to all restrictions, 3396 reservations, easements, and rights of way of record affecting 3397 the title to the above-described property.
- Parcel III (Deed Reference Roll 107, Frame 726) 3398 3399 All that part of Main Street located West of Timmerman Street between all of Block 5 and Lot 3 of Block 4 in the Town 3400 3401 of Eclectic South of that property recorded at Roll 107, Frame 3402 725 in the Office of the Judge of Probate of Elmore County, 3403 Alabama.

11-06-23-2-001-004.702 - (2024/58072)3404

3408

in Map Book No. 2, at Page 56 & 57.

3405 Lot 1, Bellwood Place Plat 1, as the same is recorded 3406 in the Office of the Judge of Probate, Elmore County, Alabama in Plat Book 32, Page 53 3407

11-05-22-1-001-004.000 - (2018/23486)

3409 COMMENCE AT A 1/2" REBAR (BURKE) PURPORTED TO BE THE SE 3410 CORNER OF THE SW 1/4 OF THE SE 1/4 OF SECTION 15, TI9N, R20E, ELMORE COUNTY, ALABAMA; THENCE SOUTH 88 DEG 37 MIN 16 SEC WEST 3411 3412 A DISTANCE OF 197.17 FEET TO A POINT ON THE CENTER OF A 3413 BRANCH; THENCE ALONG THE CENTER OF SAID BRANCH THE FOLLOWING 3414 (14) CHORDS: (1) SOUTH 44 DEG 35 MIN 18 SEC WEST, 70.00 FEET; 3415 (2) SOUTH 49 DEG 10 MIN 07 SEC WEST, 48.43 FEET; (3) NORTH 78 DEG 38 MIN 56 MIN WEST, 30.38 FEET; (4) NORTH 70 DEG 47 MIN 28 3416



3417	SEC WEST, 49.36 FEET; (5) SOUTH 11 DEG 38 MIN 21 SEC EAST,
3418	44.29 FEET; (6) SOUTH 39 DEG 51 MIN 11 SEC WEST, 54.82 FEET;
3419	(7) SOUTH 39 DEG 51 MIN 21 SEC WEST, 7.01 FEET; (8) SOUTH 51
3420	DEG 54 MIN 56 SEC WEST, 53.13 FEET; (9) SOUTH 51 DEG 54 MIN 56
3421	SEC WEST, 8.80 FEET; (10) SOUTH 86 DEG 20' MIN 06 SEC WEST,
3422	35.52 FEET; (11) SOUTH 78 DEG 40 MIN 47 SEC WEST, 93.28 FEET;
3423	(12) NORTH 88 DEG 09 MIN 14 SEC WEST, 62.11 FEET; (13) SOUTH
3424	10 DEG . 24 MIN 10 SEC WEST, 34.73 FEET; (14) SOUTH 67 DEG 12
3425	MIN 20 SEC WEST, 74.90 FEET TO THE POINT OF BEGINNING; THENCE
3426	CONTINUE ALONG SAID BRANCH -THE FOLLOWING (13) CHORDS: (1)
3427	SOUTH 61 DEG 50 MIN 29 SEC WEST, 60.88 FEET; (2) SOUTH 40 DEG
3428	31 MIN 05 WEST, 92.80 FEET; (3) SOUTH 71 DEG 10 MIN 56 SEC
3429	WEST, 48.32 FEET; (4) SOUTH 58 DEG 05 MIN 24 SEC WEST, 84.61
3430	FEET; (5) SOUTH 25 DEG 27 MIN 04 SEC WEST, 38.38 FEET; (6)
3431	SOUTH 32 DEG 46 MIN 04 SEC WEST, 29.58 FEET; (7) SOUTH 32 DEG
3432	46 MIN 05 SEC WEST, 30.47 FEET; (8) SOUTH 39 DEG 17 MIN 31 SEC
3433	WEST, 39.71 FEET; (9) NORTH 88 DEG 58 MIN 10 SEC WEST, 20.96
3434	FEET; (10) SOUTH 16 DEG 39 MIN 53 SEC WEST, 41.88 FEET; (11)
3435	SOUTH 50 DEG 20 MIN 38 SEC WEST, 65.43 FEET; (12) SOUTH 28 DEG
3436	03 MIN 37 SEC WEST, 98.27 FEET; (13) SOUTH 28 DEG 19 MIN 24
3437	SEC WEST, 22.43 FEET; THENCE LEAVING SAID BRANCH SOUTH 78 DEG
3438	23 MIN 45 SEC WEST A DISTANCE OF 24.47 FEET TO A 1/2" REBAR
3439	(8.D. MARTIN, 11726); THENCE NORTH 20 DEG 29 MIN 09 SEC WEST A
3440	DISTANCE OF 27.56 FEET TO A 1/2" REBAR (MARTIN); THENCE NORTH
3441	07 DEG 03 MIN 29 SEC WEST A DISTANCE OF 88.87 FEET TO A 1/2"
3442	REBAR (MARTIN); THENCE NORTH 03 DEG 29 MIN 14 SEC WEST A
3443	DISTANCE OF 642.17 FEET TO A 1/2" REBAR (MARTIN) ON THE SOUTH
3444	RIGHT OF WAY OF OLD SALEM ROAD (60' ROW); THENCE ALONG SAID



3445 RIGHT OF WAY OF SAID ROAD NORTH 47 DEG 10 MIN 01 SEC EAST A 3446 DISTANCE OF 243.33 FEET TO A 1/2" REBAR (MARTIN); THENCE 3447 LEAVING SAID RIGHT OF WAY OF SAID ROAD SOUTH 32 DEG 50 MIN 35 3448 SEC EAST A DISTANCE OF 232.20 FEET TO A 1/2" REBAR (MARTIN); 3449 THENCE SOUTH 29 DEG 29 MIN 26 SEC EAST A DISTANCE OF 193.69 3450 FEET TO A 1/2" REBAR (MARTIN); THENCE SOUTH 56 DEG 45 MIN 42 SEC EAST A DISTANCE OF 144.58 FEET TO A 1/2" REBAR (MARTIN); 3451 3452 THENCE SOUTH 44 DEG 00 MIN 58 SEC EAST A DISTANCE OF 12.70 3453 FEET TO THE POINT OF BEGINNING. SAID PARCEL CONTAINING 5.50 3454 ACRES MORE OR LESS AND LYING IN THE SW 1/4 OF THE SE 1/4 OF SECTION 15 AND THE NW 1/4 OF THE NE 1/4 OF SECTION 22, T19N, 3455 R20E, ELMORE COUNTY, ALABAMA. 3456

ACCORDING TO SURVEY DATED JUNE 4, 2009.

11-02-10-4-001-025.001 - (R227/F854)

3457

3458

3459 Begin at an iron pin at the intersection of the east 3460 line of Section 10, Township 19 North, Range 20 East, Elmore 3461 County, Alabama, and the north right of way of County Road No. 3462 352, West Collins Street, 80'R.O.W.; thence North 87 deg. 47 3463 min. 49 sec. West, along said right of way, 100.00 feet to an 3464 iron pin; thence leaving said right of way, North 01 deg. 15 3465 min. 41 sec. East, 277.80 feet to an iron pin; thence North 87 3466 deg. 33 min. 03 sec. West, 375.00 feet to an iron pin; thence 3467 North 01 deg. 15 min. 41 sec. East, 320.00 feet to an iron 3468 pin; thence South 87 deg. 33 min. 03 sec. East, 475.00 feet to 3469 an iron pin on the east line of Section 10; thence South 01 3470 deg. 15 min. 41 sec. West, along said section line, 597.37 3471 feet to the point of beginning. The above described property 3472 lies in the South Half of the Southeast Quarter of the



Southeast Quarter of Section 10, Township 19 North, Range 20
3474 East, Elmore County, Alabama, and contains 4.13 acres, more or
less. According to survey by Ronald Burke, Al Reg. No. 16670,
dated June 2, 1999.

11-05-22-1-001-006.003 - (2022/30316)

3477

3478 Commencing at an angle iron located at the northwest 3479 corner of the SW 1/4 of the NE 1/4 of Section 22, T-19-N, R-20-E, Elmore County, Alabama; thence run South 89 degrees 3480 3481 45'-24" East, 140.00 feet to a 5/8" rebar found; thence 3482 continue South 89 degrees 45'-24" East, 1212.12 feet to the 3483 POINT OF BEGINNING: thence from said point of beginning, 3484 continue South 89 degrees 45'-24" East, 1274.68 feet to the 3485 west right of way of Claud Road (Alabama Highway 63) (80' ROW); 3486 thence run along the west right of way of said Claud Road, 3487 South 15 degrees 17'-33" West, 630.09 feet; thence North 87 degrees 26'-25" West, 691.98 feet; thence N 23 degrees 00'-11" 3488 3489 West, 71.12 feet; thence North 86 degrees 09'-45" West, 198.13 3490 feet; thence South 04 degrees 52'-50" West, 348.33 feet; thence North 88 degrees 34'-22" East, 656.23 feet; thence 3491 South 80 degrees 13'-08" East, 221.48 feet to the west right 3492 3493 of way of said Claud Road; thence run along the west right of 3494 way of said Claud Road, South 15 degrees 27'-42" West, 483.05 3495 feet; thence South 87 degrees 19'-44" West, 861.10 feet; 3496 thence North 01 degree 58'-42" West, 1348.37 feet to the Point 3497 of beginning and containing 27.27 acres, more or less.

3498 SUBJECT TO a 30 feet wide access casement along the 3499 north property line and the south property line of the 3500 above-described property.





3501 **11-02-03-4-001-019.000 - (2010/34985)**

3502 Commence at a railroad spike known as the Southwest 3503 Corner of the SE 1/4 of Section 3, T-19-N, R-20-E, Elmore 3504 County, Alabama (said point also located on the centerline of 3505 Alabama Highway No. 63) (Tie taken from survey by Lorry E. 3506 Speaks, Alabama Reg 7349, dated November 14, 1988), thence N 3507 25° 34'22" E 721.27' to an iron pin; thence N 24° 16'05" E 3508 269.50' to an iron pin and POINT OF BEGINNING for the herein 3509 described parcel of land (said point also located on the East 3510 Right-of-way (80') of Alabama Highway No. 63): thence along 3511 said East Right-of-Way the following three (3) courses: (1) Choro Bearng N 26° 09'28" E, Chord Distance 217 78'. Radius 3512 5.178.16'; (2) Chord Bearing N 27°41'42" E, Chord Distance 3513 3514 60.08° Radius 5,178 16'; (3) Chord Bearing N 28° 51'26" E, 3515 Chord Distance 150.00', Radius 5,178.16 to on iron pin; thence 3516 leaving said East Right-of-Way S 57°33'20" E 134.41' to an 3517 iron pin; thence S 35° 42'31" E 208.41' to an iron pin, thence S 04° 51'34" E 232.53' to an iron pin: thence S 48° 34'37" W 3518 138.66' to an iron pin, thence N 67°17'24" W 163.00' to an 3519 3520 iron pin; thence N 58° 14'33"W 231.50 to the point of 3521 beginning Containing 3.55 acres, more or less, and lying in 3522 and being a part of the SW 1/4 of the SE 1/4 of Section 3, 3523 T-19-N, R-20-E, Elmore County, Alabama.

11-06-14-4-001-017.002 - (2003/50249)

3524

3525

3526

3527

3528

Begin at an iron pin at the Southeast Corner of the Southwest Quarter of the Southeast Quarter of Section 14, Township 19 North, Range 20 East, Elmore County, Alabama; thence North 88 deg. 17 min. 11 sec. West, along the South



3529 line of Section 14, 885.62 feet to an iron pin on the East 3530 Right of Way of Hardin Street, 50' R.O.W.; thence North 0 deg. 3531 06 min. 38 sec. East, along said Right of Way, 523.09 feet to 3532 an iron pin; thence North 89 deg. 16 min. 50 sec. East, 310.61 3533 feet to an iron pin; thence South 0 deg. 30 min. 34 sec. West, 3534 171.92 feet to an iron pin; thence North 89 deg. 03 min. 24 3535 sec. East, 247.72 feet to an iron pin; thence North 0 deg. 07 3536 min. 59 sec. East, 285.93 feet to an iron pin; thence North 89 3537 deg. 16 min. 50 sec. East, 343.98 feet to an iron pin on the 3538 East line of the Southwest Quarter of the Southeast Quarter of 3539 Section 14; thence South 01 deg. 27 min. 11 sec. West, along Quarter section line, 676.11 feet to the Point of Beginning. 3540 3541 The above-described property lies in the Southwest 3542 Quarter of the Southeast Quarter of Section 14, Township 19 3543 North, Range 20 East, Elmore County, Alabama, and includes, without limitation, Lots 1, 2, 3, 4, 13, 14, 15; a portion of 3544 3545 Lots 5, 16 and 17; and a portion of the Right of Way of Ann 3546 Avenue and Elm Street, as shown on Plat of Green Acres First 3547 Addition, as recorded in the Office of the Judge of Probate, 3548 Elmore County, Alabama, in Plat Book 5, at Page 141, 3549 containing 11.03 acres, more or less, and being within the 3550 city limits of Eclectic, Alabama. According to survey by Ronald Burke, Ala. Req. No. 16670, dated September 28, 1992, a 3551 3552 copy of which is attached hereto as Exhibit "A".

11-06-23-2-001-009.000 - (2022/14907)

3553

Begin at an iron pin at the SW corner of the SE 1/4 of the NW 1/4 of Section 23, T19N, R20E, Elmore County, Alabama; thence North 00 degrees 58 minutes 14 seconds West, along 1/4



3557 section line, 891.81 feet to an iron pin; thence North 89 3558 degrees 28 minutes 32 seconds East, 1358.69 feet to an iron 3559 pin on the west right of way of County Road No. 69, Fleahop 3560 Road, 80' R.O.W.; thence South 01 degrees 43 minutes 23 3561 seconds East, along said right of way, 369.63 feet to the "PC" 3562 of a curve to the right, having a radius of 2766.70 feet; 3563 thence southerly, along said right of way and curve, 504.67 3564 feet, chord being South 03 degrees 35 minutes 57 seconds West, 3565 503.97 feet to a concrete monument at the "PT" of said curve; thence South 08 degrees 42 minutes 17 seconds West, along said 3566 3567 right of way, 9.56 feet to an iron pin on the south line of the NW 1/4 of Section 23; thence leaving said right of way, 3568 3569 South 89 degrees 02 minutes 12 seconds West, along 1/2 3570 Section line, 1321.74 feet to the point of beginning. 3571 The above-described property lies in the E 1/2 of the NW 1/4 , and the W 1/2 of the NE 1/4 of Section 23, T19N, 3572 3573 R20E, Elmore County, Alabama, and contains 27.58 acres, more 3574 or less, being Parcel 2 on survey dated February 11, 2022, a 3575 copy of which is attached hereto,

11-05-22-1-001-002.001 - (R29/F369)

3576

3577 Begin at the Northwest Comer of the NE 1/4 of the NE 3578 1/4 of Section 22, T-19-N, R-20-E, Elmore County, Alabama; 3579 thence S 00° 33' 52" E 208.39' to an iron pin and 'the point 3580 of beginning for the herein described parcel of land; thence S 3581 88° 46' 16" E 1397.22' to an iron pin located on in a curve on 3582 the west Rights-of-way (60') of a Paved County Road; thence 3583 Southwesterly along said curve (Chord Bearing S 01° 52' 26" W; 3584 Chord Distance 60.58'; Radius 3328.48') to a Concrete Monument



and end of curve; thence continue along said Rights-of-way S

00° 35' 47" W 139.43' to an iron pin; thence leaving said

Rights-of-way N 88° 46' 16" W 600.86' to an iron pin; thence N

83° 13' 14" W 797.11' to an iron pin; thence N 00° 33' 52" W

122.96' to the point of beginning. Containing 5.70 acres, more or less.

11-05-15-4-001-027.006 - (2017/10593)

3591

3592 BEGIN AT A 1/2" REBAR (BURKE) PURPORTED TO BE THE SE 3593 CORNER OF THE SW 1/4 OF THE SE 1/4 OF SECTION 15, T19N, R20E, 3594 ELMORE COUNTY, ALABAMA; THENCE NORTH 03 DEG 03 MIN 26 SEC WEST 3595 A DISTANCE OF 181.89 FEET TO A 1/2" REBAR (S.D .MARTIN, 3596 11726); THENCE CONTINUE NORTH 03 DEG 03 MIN 26 SEC WEST A 3597 DISTANCE OF 25.00 FEET TO A POINT IN THE CENTER OF A BRANCH 3598 AND THE POINT OF BEGINNING; THENCE ALONG THE CENTER OF SAID 3599 BRANCH THE FOLLOWING (11) CHORDS: (1) SOUTH 70 DEG 59 MIN 11 3600 SEC WEST, 50.68 FEET; (2) SOUTH 42 DEG 08 MIN 28 SEC WEST, 3601 107.85 FEET, (3) SOUTH 46 DEG 36 MIN 02 SEC WEST, 59.63 FEET, 3602 (4) SOUTH 60 DEG 24 MIN 36 SEC WEST, 17.02 FEET, (5) SOUTH 06 3603 DEG 40 MIN 58 SEC WEST, 65.93 FEET; (6) SOUTH 44 DEG 35 MIN 18 3604 SEC WEST, 70.00 FEET; (7) SOUTH 49 DEG 10 MIN 07 SEC WEST, 3605 48.43 FEET, (8) NORTH 78 DEG 38 MIN 56 SEC WEST, 30.38 FEET, 3606 (9) NORTH 70 DEG 47 MIN 28 SEC WEST, 49.36 FEET, (10) SOUTH 11 3607 DEG 38 MIN 21 SEC EAST, 44.29 FEET, (11) SOUTH 39 DEG 51 MIN 3608 11 SEC WEST, 54.82 FEET, THENCE LEAVING SAID CENTER OF SAID 3609 BRANCH NORTH 40 DEG 18 MIN 03 SEC WEST A DISTANCE OF 20.00 3610 FEET TO A 1/2" REBAR (MARTIN); THENCE CONTINUE NORTH 40 DEG 18 3611 MIN 03 SEC WEST A DISTANCE OF 683.10 FEET TO A 1/2" REBAR 3612 (MARTIN) ON THE EAST RIGHT OF WAY OF OLD SALEM ROAD (60' ROW);



3613	THENCE ALONG SAID RIGHT OF WAY OF SAID ROAD ALONG A CURVE TO
3614	THE LEFT WITH A RADIUS OF 792.58 FEET AND A CHORD OF SOUTH 41
3615	DEG 03 MIN 35 SEC WEST A DISTANCE OF 60.69 FEET TO A 1/2"
3616	REBAR (MARTIN); THENCE LEAVING SAID RIGHT OF WAY OF SAID ROAD
3617	SOUTH 40 DEG 18 MIN 03 SEC EAST A DISTANCE OF 668.58 FEET TO A
3618	1/2" REBAR (MARTIN); THENCE CONTINUE SOUTH 40 DEG 18 MIN 03
3619	SEC EAST A DISTANCE OF 24.56 FEET TO THE CENTER OF A BRANCH;
3620	THENCE ALONG THE CENTER OF SAID BRANCH THE FOLLOWING (12)
3621	CHORDS; (1) SOUTH 51 DEG 54 MIN 56 SEC WEST, 8.80 FEET; (2)
3622	SOUTH 86 DEG 20 MIN 06 SEC WEST, 35.52 FEET, (3) SOUTH 78 DEG
3623	40 MIN 47 SEC WEST, 93.28 FEET; (4) NORTH 88 DEG 09 MIN 14 SEC
3624	WEST, 62.11 FEET,; (5) SOUTH 10 DEG 24 MIN 10 SEC WEST, 34.73
3625	FEET; (6) SOUTH 67 DEG 12 MIN 20 SEC WEST, 74.90 FEET; (7)
3626	SOUTH 61 DEG 50 MIN 29 SEC WEST, 60.88 FEET; (8) SOUTH 40 DEG
3627	31 MIN 05 WEST, 92.80 FEET,; (9) SOUTH 71 DEG 10 MIN 56 SEC
3628	WEST, 48.32 FEET, (10) SOUTH 58 DEG 05 MIN 24 SEC WEST, 84.61
3629	FEET; (11) SOUTH 25 DEG 27 MIN 04 SEC WEST, 38.38 FEET, (12)
3630	SOUTH 32 DEG 46 MIN 04 SEC WEST, 29.58 FEET, THENCE LEAVING
3631	SAID CENTER OF SAID BRANCH SOUTH 50 DEG 58 MIN 54 SEC EAST A
3632	DISTANCE OF 18.28 FEET TO A 1/2" REBAR (MARTIN); THENCE
3633	CONTINUE SOUTH 50 DEG 58 MIN 54 SEC EAST A DISTANCE OF 145.89
3634	FEET TO A 1/2" REBAR (MARTIN); THENCE SOUTH 71 DEG 15 MIN 05
3635	SEC EAST A DISTANCE OF 457.53 FEET TO A 1/2" REBAR (MARTIN);
3636	THENCE SOUTH 72 DEG 22 MIN 36 SEC EAST A DISTANCE OF 481.67
3637	FEET TO A 1/2" REBAR; THENCE NORTH 03 DEG 23 MIN 39 SEC WEST A
3638	DISTANCE OF 891.77 FEET TO THE POINT OF BEGINNING. SAID PARCEL
3639	CONTAINING 13.80 ACRES MORE OR LESS AND LYING IN THE SW 1/4 OF
3640	THE SE 1/4 OF SECTION 15 AND THE NW 1/4 OF THE NE 1/4 OF



- 3641 SECTION 22, T19N, R20E, ELMORE COUNTY, ALABAMA.
- 3642 **11-06-23-2-001-004.706 (2024/55138)**
- Lot 5 Bellwood Place Plat #1, as the same is recorded
- 3644 in the office of the Judge of Probate of Elmore County,
- 3645 Alabama in Plat Book 32 at Page 53.
- 3646 11-06-23-25-001-004.703 (2024/54085)
- 3647 Lot 2 Bellwood Place Plat #1, as the same is recorded
- 3648 in the office of the Judge of Probate of Elmore County,
- 3649 Alabama in Plat Book 32 at Page 53.
- 3650 AND
- 3651 Lot 3 Bellwood Place Plat #1, as the same is recorded
- in the office of the Judge of Probate of Elmore County,
- 3653 Alabama in Plat Book 32 at Page 53.
- 3654 11-06-23-1-001-005.001 & <math>11-06-23-1-001-005.000 -
- **3655 (2022/25082)**
- 3656 DESCRIPTION: Begin at an iron pin at the NE corner of
- 3657 the SE 1/4 of the NE 1/4 of Section 23, T19N, R20E, Elmore
- 3658 County, Alabama; thence 'S 03°23'44" W, along the east line of
- 3659 Section 23, 1340.14 feet to a railroad rail iron; thence N
- 3660 89°02'13" W, along 1/2 section line, 1374.09 feet to an iron
- pin; thence N 00°29'29" W, 464.91 feet to an iron pin; thence
- 3662 N 59°03''07" W, 401.44 feet to an iron pin; thence N 00°26'53"
- 3663 W, 600.24 feet to an iron pin; thence S 89°31/14" W, 739.77
- 3664 feet to an iron pin on the east right of way of County Road
- 3665 No. 69, Fleahop Road, '80' R.O.W.; thence N 05°45'52" W, along
- 3666 said right of way, 51.95 feet to an iron pin on the north line
- of the S of the NE 1/4 of Section 23; thence leaving said
- 3668 right of way, S 89°56'49" E, along 1/4 section line, 2551.20



- 3669 feet to the point of beginning. The above-described property
- lies in the S 1/2 of the NE 1/4 of Section 23, TI19N, R20E,
- 3671 Elmore County, Alabama, and contains 49.94 acres, more or
- 3672 less.
- 3673 Commence at an axle iron at the center of Section 23,
- 3674 T19N, R20E, Elmore County, Alabama; thence S 88° 38' 34" E,
- 3675 along 1/2 section line, 1207.41 feet to an iron pin; thence N
- 3676 00° 29' 29" W, 439.08 feet to an iron pin, said point being
- 3677 the point of beginning; thence N 51° 25' 43" W, 166.12 feet to
- 3678 an iron pin; thence S 59° 03' 07" E, 151.18 feet to an iron
- 3679 pin; thence S 00° 29' 29" E 25.83 feet to the point of
- 3680 beginning. The above described property line in the SW 1/4 of
- the NE 1/4 of Section 23, T19N, R20E, Elmore County, Alabama,
- 3682 and contains 0.04 acres, more or less.
- The above legal description taken from a survey dates
- 3684 June 16, 1995.
- 3685 Commence at an iron pin at the Northeast Quarter of
- 3686 Section 23, Township 19 North, Range 20 Bast, Elmore County,
- 3687 Alabama; thence North 89 deg. 56 min. 49 sec. West, along
- 3688 quarter section line, 1806.59 feet; thence South 00 deg. 26
- 3689 min. 53 sec. East, 44.80 feet to an iron pin, said point being
- 3690 the point of beginning; thence continue South 00 deg. 26 min.
- 3691 53 sec. Bast, 300.00 feet to an iron pin; thence South 89 deg.
- 3692 31 min. 14 sec. West, 78.25 feet; thence North 38 deg. 30 min.
- 3693 11 sec. West, 380.83 feet to an iron pin; thence North 89 deg.
- 3694 31 min. 14 sec. Bast, 313.00 feet to the point of beginning.
- 3695 The above described property lies in the Southwest Quarter of
- 3696 the Northeast Quarter of Section 23, Township 19 North, Range



3697 20 East, Elmore County, Alabama, and contains 1.35 acres, more 3698 or less. Commence at an iron pin at the northeast comer of 3699 the Southeast Quarter of the Northeast Quarter of Section 23, 3700 Township 19 North, Range 20 Bast, Elmore County, Alabama; 3701 thence North 89 deg. 56 min. 49 sec. West, along quarter 3702 section line, 1806.59 feet; thence South 00 deg. 26 min. 53 3703 sec. Bast, 344.80 feet to an iron pin, said point being the 3704 point of beginning; thence continue South 00 deg. 26 min. 53 3705 sec. Bast, 100,00 feet to an iron pin; thence North 38 deg. 30 min. 11 sec. West, 126.94 feet; thence North 89 deg. 31 min. 3706 3707 14 sec. East, 78.25 feet to the point of beginning. The above 3708 described property lies in the Southwest Quarter of the 3709 Northeast Quarter of Section 23, Township 19 North, Range 20 3710 Rast, Elmore County, Alabama, and contains 0.09 acres, more or 3711 less.)

3712 TOTAL ACREAGE 51.42

3713

11-02-03-2-001-002.000 - (2020/55955)

3714 All that part of the South Half of the Northwest Quarter lying North of the Eclectic and Central Public Road; 3715 3716 Also all that part of the Northwest Quarter of the Southwest 3717 Quarter lying North of the said Eclectic and Central Public 3718 Road, Less One (1) acre in the Northeast corner of the said 3719 Northwest Quarter of the Southwest Quarter belonging to the 3720 Union Congregational Church of Eclectic, also less and except 3721 two acres located in the South Half of the Northwest, described as follows: Commencing at a point of intersection of 3722 3723 Eclectic and Central Public Road and East side of right of way of the Gilliland Public Road and proceed thence Eastwardly 3724



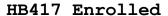
3725 binding on the North side of Eclectic Central Public Road 435 3726 feet to the Point of Beginning of the tract of land to be 3727 described - herein; thence North 300 feet; thence East 200 3728 feet; thence Southeast 144 feet; thence South 200 feet to the 3729 point of intersection with the North side of the right of way 3730 of the Eclectic Central Public Road; thence West, binding on 3731 the North side of the right of way of the Eclectic Central 3732 Public Road, 300 feet to the Point of Beginning. All in 3733 Section 3, Township 19, Range 20, Elmore County, Alabama. Deed Reference: Deed Book 147, Page 435 3734

11-06-13-3-001-003.000 - (C124/65)

3735

3736 All that part of the South Half of the Southwest 3737 Quarter of Section 13, Township 19, Range 20, which lies West 3738 of the Floyd-Eclectic paved highway, less and except the 3739 following: Commencing at the Northeast Corner of Southeast 3740 Quarter of the Southwest Quarter of Section 3, Township 19 3741 North, Range 20 East, thence South 86° West 698 feet, thence 3742 South 2° 45' East 236 feet to a point on the West right-of-way line of a county paved road for the point of beginning., 3743 3744 Thence South 86° 02' West 40 feet, thence South 6° 27' West 3745 131 feet, thence South 53° 19' West 93 feet, thence South 10° 12' West 148 feet, thence South 81° 46" East 59 feet to the 3746 3747 West right-of-way line of said County paved road, thence go in 3748 a North and Northwesterly direction along said right-of-way 3749 line 360.9 feet to the point of beginning.

3750 Said parcel of land lying in the Southeast Quarter of 3751 the Southwest Quarter of Section 13, Township 19 Horth, Range 3752 20 East, containing 1.0 acre, more or less.





3753 **11-06-13-2-001-001.001 - (2024/59410)**

Commence at the 1/2" pipe purported to be the SW corner 3754 of the NE 1/4 of the NW 1/4 of Section 13, T19N, R20E, Elmore 3755 3756 County, Alabama; thence North 00 deg 03 min 56 sec East a 3757 distance of 530.45 feet to a 1/2" rebar capped Martin 3758 CA-563-LS and the Point of Beginning. Thence South 75 deg 42 3759 min 01 sec East a distance of 387.43 feet to a 1/2" rebar 3760 (Martin); thence South 89 deg 35 min 59 sec East a distance of 3761 190.19 feet to a 1/2" rebar (Martin); thence South 80 deg 31 3762 min 07 sec East a distance of 147.22 feet to a 1/2" rebar 3763 (Martin); thence North 12 deg 30 min 38 sec East a distance of 253.02 feet to a 1/2" rebar (Martin); thence North 35 deg 09 3764 3765 min 16 sec West a distance of 146.96 feet to a 1/2" rebar 3766 Martin); thence North 75 deg 49 min 51 sec West a distance of 3767 160.63 feet to a 1/2" rebar (Martin); thence North 73 deg 21 3768 min 40 sec West a distance of 114.12 feet to a 1/2" rebar 3769 (Martin); thence North 24 deg 34 min 38 sec West a distance of 3770 88.63 feet to a 1/2" rebar Martin); thence North 07 deg 14 min 40 sec East a distance of 185.32 feet to a 1/2" rebar 3771 3772 (Martin); thence North 05 deg 55 min 22 sec West a distance of 3773 189.51 feet to a 1/2" rebar (Martin) on the South Right of Way 3774 of Main Street (50' ROW); thence along said Right of Way of 3775 said road, North 89 deg 56 min 04 sec West a distance of 3776 382.01 feet to a 1/2" capped rebar; thence leaving said Right 3777 of Way of said road, South 00 deg 03 min 54 sec West a 3778 distance of 771.26 feet to the Point of Beginning. Said Parcel 3779 containing 10.37 acres more or less and lying in the NE 1/4 of 3780 the NW 1/4 of Section 13, T19N, R20E, Elmore County, Alabama.



3781 According to survey dated 11/07/2024, a copy of which 3782 is attached hereto.

11-06-14-4-001-020.001 - (2024/16080)

3783

3784

3785

3795

3798

3799

Approx. 6.28 Ac - All in Town Limits

11-06-23-2-001-008.006 - (R68/F1225)

3786 Commencing at the Northwest corner of the Southwest 1/43787 of the northwest 1/4 of Section 23, Township 19, Range 20; thence East 431.50 feet; thence South 417.42 feet to an IP and 3788 3789 the point of beginning; thence East 888.50 feet to an IP; 3790 thence South 417.42 feet to an IP; thence West 888.50 feet to 3791 an IP; thence North 417.42 feet to an IP and the point of 3792 beginning; said parcel of land as described above containing 3793 8.50 acres, more or less and being located in Section 23, 3794 Township 19, Range 20, Elmore County, Alabama.

This description is taken from information provided by 3796 the Sellers herein. There has been no research of title or 3797 verification of the adequacy of the survey by the preparer of this instrument.

11-02-03-1-001-004.000 - (2000/17457)

3800 Commence at the northwest corner of the Northeast Quarter of the Southeast Quarter of Section 3, Township 19 3801 3802 North, Range 20 East, Elmore County, Alabama; thence North 89 3803 deg. 40 min. 00 sec. East, 148.00 feet to an iron pin on the 3804 west right of way of Alabama Highway No. 63, Kowaliga Road, 3805 80' R.O.W., said point being the point of beginning; thence 3806 South 31 deg. 42 min. 26 sec. West, along said right of way, 3807 200.00 feet to an iron pin; thence continue South 31 deg. 42 3808 min. 26 sec. West, along said right of way, 9.84 feet to an



- 3809 iron pin; thence leaving said right of way, North 58 deg. 33 3810 min. 00 sec. West, 166.25 feet to an iron pin; thence North 31 3811 deg. 44 min. 40 sec. East, 9.98 feet to an iron pin; thence 3812 North 58 deg. 30 min. 00 sec. West, 320.76 feet to an iron 3813 pin; thence North 36 deg. 45 min. 00 sec. East, 107.60 feet to 3814 a calculated point in pond; thence North 42 deg. 48 min. 00 3815 sec. East, 128.80 feet to a calculated point in pond; thence 3816 North 36 deg. 08 min. 00 sec. East, 137.00 feet to an iron 3817 pin; thence South 38 deg. 47 min. 00 sec. East, 180.49 feet to an iron pin in existing fence; thence South 00 deg. 10 min. 29 3818 3819 sec. West, along existing fence, 129.24 feet to an iron pin; thence South 58 deg. 51 min. 41 sec. East, 204.48 feet to an 3820 3821 iron pin, said point being the point of beginning. The above described property lies in the South Half of
- The above described property lies in the South Half of the Northeast Quarter and the North Half of the Southeast Quarter of Section 3, Township 19 North, Range 20 East, Elmore County, Alabama, and contains 2.88 acres, more or less.
- 3826 According to survey dated May 26, 1999.
- 3827 11-06-14-3-001-022.034 (2018/11133)
- Lot 10 of River Stone Plat No. 2, as the same is recorded in the Office of the Judge of Probate of Elmore County, Alabama, in Plat Book 26, at Page 14.
- Lot 7 Bellwood Place Plat #1, as the same is recorded in the office of the Judge of Probate of Elmore County,

 Alabama in Plat Book 32 at Page 53.
- 3835 11-06-23-3-001-002.010 (2005/44534)
- 3836 Commence at an iron pin at the Southwest Corner of the



3837 Northwest Quarter of the Southwest Quarter of Section 23, Township 19 North, Range 20 East, Elmore County, Alabama; 3838 3839 thence South 84 deg. 00 min. 53 sec. East 133.97 feet to the 3840 Point of Beginning; thence continue South 84 deg. 00 min. 53 3841 sec. East 715.09 feet to an iron pin on the West margin of 3842 Mocking Bird Lane, private gravel road; thence South 15 deg. 3843 35 min. 38 sec. East along the West margin of said road 585.60 3844 feet to an iron pin; thence North 86 deg. 14 min. 26 sec. West 3845 897.04 feet; thence North 02 deg. 37 min. 02 sec. East 580.40 feet to the Point of Beginning. 3846

The above-described property lies in the Southwest Quarter of the Southwest Quarter of Section 23, Township 19

North, Range 20 East, Elmore County, Alabama, and contains 10.44 acres, more or less.

According to the survey dated August 10, 1990.

The above property is conveyed subject to the right of way for a public road granted in that deed at Roll 175, Frame 2146 in the office of the Judge of Probate of Elmore County, Alabama. Also including one 24 X 40 1986 Summit Manufactured Home currently located on the above described property.

11-02-10-4-001-019.000 - (2021/71163)

3858 PARCEL 1:

3847

3848

3849

3850

3851

3852

3853

3854

3855

3856

3857

Commence at the SW corner of the SE 1/4 of the SE 1/4

3860 of Section 10,T19N, R20E, Elmore County, Alabama; thence North

01 deg 43 min 08 sec West a distance of 660.37 feet to a 1/2"

rebar capped Burke 16670 and the Point of Beginning; thence

North 01 deg 46 min 04 sec West a distance of 648.94 feet to a


1 pipe; thence North 00 deg 14 min 04 sec West a distance of



3865 150.02 feet to a 1/2" rebar; thence North 00 deg 01 min 10 sec 3866 West a distance of 91.20 feet to a 1/2" rebar capped Martin 3867 CA-563-LS; thence North 89 deg 29 min 06 sec East a distance 3868 of 54.52 feet to a 1/4" rebar; thence North 15 deg 58 min 32 3869 sec East a distance of 222.74 feet to a 1/2" rebar capped 3870 (Martin); thence South 78 deg 49 min 41 sec East a distance of 172.65 feet to a 1/2" rebar (Martin); thence North 31 deg 56 3871 3872 min 41 sec East a distance of 245.79 feet to a 1/2" rebar 3873 (Martin), on the South Right of Way of Kowaliga Road (80° ROW); thence along said Right of Way of said road, South 64 3874 3875 deg 36 min 18 sec East a distance of 307.32 feet to a 1/2" 3876 rebar (Burke); thence leaving said Right of Way of said road, 3877 South 00 deg 55 min 11 sec West a distance of 1150.24 feet to 3878 a 1/2 capped rebar; thence North 89 deg 47 min 55 sec West a 3879 distance of 653.75 feet to the Point of Beginning. Said Parcel 3880 containing 17.61 acres more or less and lying in the SE 1/4 3881 of Section 10, T19N, R20E, Elmore County, Alabama. 3882 BEING a parcel of land conveyed dated September 13, 3883 41962, and recorded at Deed Book 147, Page 7, in the Office of 3884 the Judge of Probate for Elmore County, Alabama. 3885 Parcel 1 Value (2021, Elmore County Revenue 3886 Commissioner: \$318,370) 3887 Parcel 1 Address: 745 Kowaliga Road, Eclectic, Alabama 3888 36024. 3889 PARCEL 2: Commence at the SW corner of the SE 1/4 of the SE 1/23890 of Section 10, TI19N, R20E, Elmore County, Alabama; thence 3891 3892 North 01 deg 43 min 08 sec West a distance of 660.37 feet to a



- 3893 1/2 rebar capped Burke 16670; thence North 01 deg 46 min 04 3894 sec West a distance of 648.94 feet to a 1" pipe; thence North 3895 00 deg 14 min 04 sec West a distance of 150.02 feet to a 1/2 3896 rebar; thence North 00 deg 01 min 10 sec West a distance of 3897 91.20 feet to a 1/2 rebar capped Martin CA-563-LS; thence 3898 North 89 deg 29 min 06 sec East a distance of 54.52 feet to a 3899 1/4 rebar; thence North 15 deg 58 min 32 sec East a distance 3900 of 222.74 feet to a 1/2" rebar capped (Martin) and the Point of Beginning; thence South 78 deg 49 min 41 sec East a 3901 distance of 172.65 feet to a 1/2" rebar (Martin); thence North 3902 3903 31 deg 56 min 41 sec East a distance of 245.79 feet to a 1/2" rebar (Martin), on the South Right of Way of Kowaliga Road 3904 3905 (80' ROW); thence along said Right of Way of said road North 3906 64 deg 36 min 33 sec West a distance of 242.93 feet to a 3907 magnetic nail; thence leaving said Right of Way of said road, South 15 deg 58 min 32 sec West a distance of 290.48 feet to 3908 3909 the Point of Beginning. Said Parcel containing 1.25 acres more 3910 or less and lying in the SE 1/4 of Section 10, T19N, R20E, 3911 Elmore County, Alabama. 3912 BEING a portion of a parcel of land deed from the heirs 3913 of M.K. Stokes and Jessie Stokes dated May 8, 1992, and 3914 recorded at Roll 125, Frame 1139, in the Office of the Judge 3915 of Probate for Elmore County, Alabama. 3916 Parcel 2 Value (2021, Elmore County Revenue 3917 Commissioner: \$318,370) 3918 Parcel 2 Address: 745 Kowaliga Road, Eclectic, Alabama 3919 36024.
- 3920 **11-02-10-3-001-003.000 (2022/72584)**





3921	TAX PARCEL 11-2-10-3-001-003.000 (Partial Interest)
3922	Commence at the Northwest corner of the Northeast
3923	Quarter of the Southwest Quarter of Section 10, Township 19,
3924	Range 20, run thence East along the forty line, a distance of
3925	128 feet; run thence in a Southwesterly direction, parallel
3926	with the East right of way line of the Georgia Road, a
3927	distance of 100 feet to the Point of Beginning of the parcel
3928	herein to be described. From said Point of Beginning, run
3929	thence in a Southwesterly direction, parallel with the said
3930	East right of way line of the Georgia Road, a distance of 100
3931	feet, run thence West, a distance of approximately 290 feet to
3932	a point on the East right of way line of said Georgia Road,
3933	run thence in a Northeasterly direction along said right of
3934	way line, a distance of 100 feet, run thence East a distance
3935	of approximately 290 feet to the Point of Beginning,.
3936	The aforesaid parcel lying and being situated in the
3937	North Half of the Southwest Quarter of Section 10, Township
3938	19, Range 20, Elmore County, Alabama.
3939	Intending to describe and convey Tax Parcel No.
3940	11-2-10-3-001-003.000 whether correctly described or not.
3941	Deed Reference: RLPY 2007, Page 83793
3942	11-01-02-0-000-005.000 - (2023/14544)
3943	Begin at an iron pin at the SE corner of Section 3,
3944	TI9N, R20E, Elmore County, Alabama; thence South 88 degrees 53
3945	minutes 13 seconds West, along the south line of Section 3,
3946	1325.77 feet to an iron pin; thence North 00 degrees 21
3947	minutes 52 seconds West, along 1/4 section line, 1328.45 feet
3948	to an iron pin; thence North 89 degrees 13 minutes 25 seconds



3949 East, along 1/4 section line, 1332.13 feet to an iron pin; 3950 thence North 89 degrees 15 minutes 19 seconds East, along 1/4 3951 section line, 602.72 feet to an iron pin (railroad spike) on 3952 the west right of way of Central Avenue, 80' R.O.W.; thence 3953 South 23 degrees 50 minutes 09 seconds East, along said right of way, 94.91 feet to an iron pin at the NE corner of Lot 8, 3954 3955 Central Place Subdivision Plat No. 1, as recorded in the 3956 office of the Judge of Probate of Elmore County, Alabama, in 3957 Plat Book 16, Page 46; thence leaving said right of way, South 3958 89 degrees 22 minutes 24 seconds West, along the north line of 3959 said Lot 8, 193.28 feet to an iron pin at the NW corner of said Lot 8; thence South 89 degrees 12 minutes 15 seconds 3960 3961 West, 447.67 feet to an iron pin on the east line of Section 3962 3; thence South 00 degrees 05 minutes 06 seconds East, along 3963 said section line, 1233.40 feet to the point of beginning. The above-described property lies in the SE 1/4 of the SE 1/4 of 3964 3965 Section 3, and the SW 1/4 of the SW 1/4 of Section 2, all in 3966 TI9N, R20E, Elmore County, Alabama, and contains 41.65 acres, 3967 more or less, according to the survey of Ronald Burke, Ala. 3968 License No. 16670, dated August 10, 2022.

11-05-22-1-001-003.000 - (2003/39309)

3969

3970 Starting at the Northwest Corner of the Northeast
3971 Quarter of the Northeast Quarter of Section 22, T-19-N,
3972 R-20-E, Elmore County, Alabama, run along the west line of
3973 said Northeast Quarter of the Northeast Quarter, South 01° 19'
3974 59" East, 650.62 feet to the point of beginning; thence from
3975 said point of beginning, North 89° 42' 27" East 1378.12 feet
3976 to the west right of way of Elmore County Road 63; thence



3977 along the west right of way of said Elmore County Road 63, South 00° 35° 51" East, 38.71 feet; thence along a curve 3978 3979 concave to the west (right of way radius = 2516.09°) a chord 3980 of South 02° 53° 12" West 201.01 feet; thence leaving said 3981 west right of way, South 89° 38" 36" West, 1362.00 feet to the 3982 west line of said Northeast Quarter of the Northeast Quarter 3983 of Section 22; thence along said west line of said Northeast 3984 Quarter of the Northeast Quarter, North 01° 19° 59" West, 3985 240.98 feet to the point of beginning.

Said parcel lying and being in Section 22 and Section 3987 23, T-19-N, R-20-E, Elmore County, Alabama, and containing 7.56 acres, more or less. The above legal description was taken from the certain survey prepared by Martin T. Blethen, a Registered Land Surveyor of Montgomery, Alabama, Ala. Reg. No. 14728, dated June 6, 1995.

11-05-22-4-001-001.007 - (2009/51135)

3992

3993 COMMENCE AT A 1/2" REBAR (BURKE) PURPORTED TO BE THE NW 3994 CORNER OF THE SE 1/4 OF SECTION 22, T19N, R20E, ELMORE COUNTY, ALABAMA; THENCE NORTH 87 DEG 55 MIN 08 SEC EAST A DISTANCE OF 3995 3996 668.68 FEET TO A 1/2" REBAR (S.D. MARTIN, 11726) AND THE POINT 3997 OF BEGINNING; THENCE CONTINUE NORTH 87 DEG 55 MIN 08 SEC EAST 3998 A DISTANCE OF 718.02 FEET TO A 1/2" REBAR (MARTIN); THENCE 3999 SOUTH 03 DEG 22 MIN 42 SEC WEST A DISTANCE OF 185.82 FEET TO A 4000 1/2" REBAR (MARTIN); THENCE SOUTH 14 DEG 13 MIN 34 SEC WEST A 4001 DISTANCE OF 514.88 FEET TO A 1/2" REBAR (MARTIN); THENCE SOUTH 4002 88 DEG 50 MIN 32 SEC WEST A DISTANCE OF 568.45 FEET TO A 1/2" 4003 REBAR (BURKE); THENCE NORTH 01 DEG 00 MIN 11 SEC WEST A 4004 DISTANCE OF 670.10 FEET TO THE POINT OF BEGINNING. SAID PARCEL



4005 CONTAINING 10.18 ACRES MORE OR LESS AND LYING IN THE N 1/2 OF 4006 THE SE 1/4 OF SECTION 22, 19N, R20E, ELMORE COUNTY, ALABAMA. 4007 ALSO A 30' WIDE ACCESS & UTILITY EASEMENT DESCRIBED AS 4008 FOLLOWS: COMMENCE AT A 1/2" REBAR (BURKE) PURPORTED TO BE THE 4009 NW CORNER OF THE SE 1/4 OF SECTION 22, T19N, R20E, ELMORE 4010 COUNTY, ALABAMA; THENCE NORTH 87 DEG 55 MIN 08 SEC EAST A 4011 DISTANCE OF 668.68 FEET TO A 1/2" REBAR (S.D. MARTIN, 11726); 4012 THENCE CONTINUE NORTH 87 DEG 55 MIN 08 SEC EAST A DISTANCE OF 718.02 FEET TO A 1/2" REBAR (MARTIN) AND THE POINT OF 4013 BEGINNING; THENCE CONTINUE NORTH 87 DEG 55 MIN 08 SEC EAST A 4014 4015 DISTANCE OF 860.09 FEET TO A 1/2" REBAR (BURKE) ON THE WEST RIGHT OF WAY OF CLAUD ROAD / ALABAMA HWY 63 (60' ROW) AND THE 4016 4017 POINT OF ENDING. SAID LINE BEING THE NORTH LINE OF A 30' WIDE 4018 EASEMENT FOR ACCESS & UTILITIES. 4019 SUBJECT TO A 30' WIDE ACCESS & UTILITY EASEMENT DESCRIBED AS FOLLOWS: COMMENCE AT A 1/2" REBAR (BURKE) 4020 4021 PURPORTED TO BE THE NW CORNER OF THE SE 1/4 OF SECTION 22, 4022 T19N, R20E, ELMORE COUNTY, ALABAMA; THENCE NORTH 87 DEG 55 MIN 4023 08 SEC EAST A DISTANCE OF 668.68 FEET TO A 1/2" REBAR (S.D. 4024 MARTIN, 11726) AND THE POINT OF BEGINNING; THENCE CONTINUE 4025 NORTH 87 DEG 55 MIN 08 SEC EAST A DISTANCE OF 718.02 FEET TO A 4026 1/2" REBAR (MARTIN) TO THE POINT OF ENDING. SAID LINE BEING 4027 THE NORTH LINE OF A 30' WIDE EASEMENT FOR ACCESS & UTILITIES. 4028 (The above referenced legal description was taken from 4029 that certain map and plat). 4030 11-02-10-1-001-002.003 - (R147/F3446)4031 Commence at the NE corner of the NE 1/4 of the SE 1/4

Commence at the NE corner of the NE 1/4 of the SE 1/4

4032 of Section 10, T. 19 North, Range 20 East; go thence South 48°



4033 59' West for 1120.74 feet to the North right of way line of Alabama Highway No. 63; go thence North 65° 31' West along 4034 said right of way line of Alabama Highway No. 63 for 711 feet; 4035 4036 go thence North 12° 35' East for 154 feet; go thence North 9° 4037 39' East for 213 feet; thence go North 2° 07' West for 44 feet 4038 to the point of beginning of the tract of land herein 4039 conveyed; thence go North 2° 07' West for 2631.58 feet; go 4040 thence North 88° 09' East for 174.81 feet; thence go South 2° 07' East for 2631.58 feet; go thence South 88° 09' East for 4041 4042 174.81 feet, more or less, back to the point of beginning. 4043 Together with a temporary easement for ingress and egress from the above described property to Alabama Highway No. 63 to 4044 4045 expire nine (9) years from date or until A. C. Eason sells the 4046 property across which the easement exist, whichever occurs 4047 first.

11-02-10-1-001-002.002 - (DC10/869)

4048

4049 Commence at the NE comer of the NE 1/4 of the SE 1/44050 of Sec, 10, T. 19 N,, R. 20 E., go thence S. 48° 59' W, for 4051 1120, 74 feet to the North right of way line of Alabama 4052 Highway No. 63; go thence N, 65° 31' W. along said right of 4053 way line of Alabama Highway No. 63 for 355.62 feet to the 4054 point of beginning; from said point of beginning continue 4055 along said right of way line of Alabama Highway No. 63 for 4056 177.81 feet; go thence N. 11° 09' E. for 470 feet; thence N. 4057 2° 07' W, for 2664.305 feet, more or less; thence N, 88° 09'E, for 174.81 feet; thence S. 2° 07' E. for 2653.03 feet, more or 4058 4059 less; thence S. 11° 09' W, for 550 feet, back to the point of 4060 beginning. Containing 12,728 feet, more or less.



4061	11-06-14-4-001-020.003 - (2024/16072)
4062	Approx 7.96 AC - All in Town Limits
4063	11-02-10-4-001-014.008 - (2024/16072)
4064	Commence at a $1/2$ -inch rebar found at the Southeast
4065	Corner of the Southwest $1/4$ of the Southeast $1/4$ of Section
4066	10, TI9N, R20E, Elmore County, Alabama; thence run North 01
4067	deg. 23 min. 17 sec. West, 337.89 feet to a 1/2-inch rebar
4068	found at the Northeast Comer of the property recorded on Roll
4069	94, Frame 1531 in the office of the Judge of Probate of Elmore
4070	County, Alabama, said rebar being the Point of Beginning;
4071	thence run North 89 deg. 38 min. 26 sec. West, 369.92 feet
4072	along the North line of said Recorded Deed to a 1/2-inch rebar
4073	found at the Northwest Comer of said Recorded Deed; thence run
4074	North 01 deg. 41 min. 45 sec. East, 47.00 feet to a $1/2$ -inch
4075	capped rebar set (CA-1037); thence run North 88 deg. 01 min.
4076	23 sec. East, 368.02 feet to a 1/2-inch capped rebar set
4077	(CA-1037); thence run South 00 deg. 39 min. 55 sec. East,
4078	62.00 feet to the Point of Beginning.
4079	The above-described property lies in the Southwest $1/4$
4080	of the Southeast 1/4 of Section 10, TI9N, R20E, Elmore County,
4081	Alabama, and contains 0.46 acres, more or less, dated May 25,
4082	2022.
4083	11-06-23-1-001-005.005 - (2018/59325)
4084	Parcel II
4085	Commence at a axle iron at the center of Section 23,
4086	Township 19 North, Range 20 East, Elmore County, Alabama;
4087	thence South 88 deg. 37 min. 51 sec. East, along Half section
4088	line, 88.15 feet to an iron pin on the East right of way of



4089 County Road No. 69, (Eclectic/Flea Hop Road) 80' R.O.W., said 4090 point being the point of beginning: thence Northeasterly along 4091 said right of way and curve to the left, 48.31 feet, chord 4092 being North 01 deg. 51 min. 45 sec. East, 48.31 feet to an 4093 iron pin; thence North 89 deg. 51 min. 14 sec. East, ' 767.45 feet to an iron pin; thence North 0 deg. 28 min. 46 sec. West, 4094 4095 590.70 feet to an iron pin: thence South 59 deg. 03 min. 02 4096 sec. East, 401.44 feet to an iron pin; thence South 0 deg. 28 4097 min. 46 sec. East, 465.00 feet to an iron pin on the South 4098 line of the Northeast Quarter of Section 23, thence North 88 4099 deg. 37 min. 51 sec. West, along Half section line, 1119.25 feet to the point of beginning. 4100

The above described property lies in the Southwest

Quarter of the Northeast Quarter of Section 23, Township 19

North, Range 20 East, Elmore County, Alabama, and contains

5.50 acres, more or less.

11-02-10-1-001-002.001 - (R174/F213)

4105

4106 Commence at the NE corner of the NE 1/4 of the SE 1/44107 of Sec. 10 T. 19N, R. 20 E, Go thence S. 48 degrees 59 minutes 4108 W. For 1120.74 feet to the north right of way line of Alabama 4109 Highway No. 63; go thence N. 65 degrees 31 minutes W. Along 4110 said right of way line of Alabama Highway No. 63 for 177.81 4111 feet for the point of beginning; from said point of beginning 4112 continue along said right of way line of Alabama Highway No. 4113 63 for 177.81 feet; go thence N. 11 degrees 09 minutes E. For 4114 550 feet; thence N. 2 degrees 07 minutes W. For 2653.03 feet; 4115 thence N. 88 degrees 09 minutes E. for 174.81 feet; thence S. 4116 2 degrees 07 minutes E. for 2641.55 feet; thence S. 11 degrees



- 4117 09 minutes W. For 630 feet back to the point of beginning.
- 4118 Containing 13.055 acres, more or less.
- 4119 **11-06-14-3-001-022.028 (2018/4346)**
- Lot 4, of River Stone Plat No. 2, as the same is
- 4121 recorded in the office of the Judge of Probate of Elmore
- 4122 County, Alabama, In Plat Book 26, at Page 14.
- 4123 **11-06-23-2-001-004.715 (2023/46581)**
- Lot 14 Bellwood Place Plat #1, as the same is recorded
- 4125 in the office of the Judge of Probate of Elmore County,
- 4126 Alabama in Plat Book 32 at Page 53.
- 4127 **11-05-15-4-001-021.000 (2020/25536)**
- Begin at an iron pin at the northwest corner of the
- 4129 Northeast Quarter of the Southwest Quarter of Section 15,
- 4130 Township 19 North, Range 20 East, Elmore County, Alabama;
- 4131 thence North 88 deg. 48 min. 36 sec. East, along half section
- line, 1682.09 feet to an iron pin; thence South 40 deg. 05
- 4133 min. 18 sec. East, along existing fence, 1395.00 feet to an
- 4134 iron pin on the northwest right of way of County Road No. 192,
- 4135 Old Salem Road, 60' R.O.W.; thence South 48 deg. 32 min. 54
- 4136 sec. West, along said right of way, 314.18 feet to a concrete
- 4137 monument at the "PC" of a curve to the left, having a radius
- 4138 of 972.63 feet; thence southwesterly, along said right of way
- 4139 and curve, 172.79 feet, chord being South 43 deg. 37 min. 42
- 4140 sec. West, 172.57 feet to an iron pin; thence leaving said
- 4141 right of way, North 87 deg. 08 min. 04 sec. West, 373.96 feet
- 4142 to an iron pin; thence South 81 deg. 07 min. 30 sec. West,
- 4143 87.06 feet to an iron pin; thence South 35 deg. 07 min. 24
- 4144 sec. West, 166.70 feet to an iron pin;) thence South 69 deg.



4145 29 min. 00 sec. East, 75.82 feet to an iron pin; thence South 15 deg. 58 min. 50 sec. West, 209.64 feet to an iron pin; 4146 4147 thence South 69 deg. 29 min. 15 sec. East, 142.11 feet to an 4148 iron pin; thence South 33 deg. 52 min. 11 sec. West,) 420.00 4149 feet to an iron pin; thence South 69 deg. 27 min. 35 sec. 4150 East, 210.00 feet to an iron pin on the northwest right of way 4151 of the afore-mentioned road; thence South: 47 deg. 30 min. 19 4152 sec. West, along said right of way, 144.64 feet to an iron 4153 pin;') thence leaving said right of way, North 42 deg. 14 min. 30 sec. West, 210.00 feet to an iron pin; thence South 47 deg. 4154 4155 46 min. 00 sec. West, 482.15 feet to an iron pin; thence North 63 deg. 16 min. 40 sec. West, 199.10 feet to an iron pin; 4156 4157 thence South 59 deg. 28 min. 03 sec. West, 217.44 feet to an 4158 iron pin; thence South 13 deg. 39 min. 45 sec. East, 106.51 4159 feet to an iron pin on the south line of Section 15; thence 4160 South 86 deg. 34 min. 51 sec. West, along said section line, 4161 732.25 feet to a stone at the southwest corner of the 4162 Southeast Quarter of the Southwest Quarter of Section 15; thence North 02 deg. 14 min. 57 sec. West, along quarter 4163 4164 section line, 2633.06 feet to the point of beginning. 4165 The above described property lies in the East Half of 4166 the Southwest Quarter and the West Half of the Southeast 4167 Quarter of Section 15, Township 19 North, Range 20 East, 4168 Elmore County, Alabama, and contains 109.88 acres, more or 4169 less. According to survey by Ronald Burke, Al. Reg. No. 16670, 4170 dated April 3, 1998. LESS AND EXCEPT THEREFROM THE FOLLOWING DESCRIBED PROPERTY: Commence at an iron pin at the northwest 4171 4172 corner of the Northeast Quarter of the Southwest Quarter of



4173 Section 15, Township 19 North, Range 20 East, Elmore County, 4174 Alabama; thence South 02 deg. 14 min. 57 sec. East, along 4175 quarter section line, 1915.85 feet; thence North 85 deg. 28 4176 min. 18 sec. East, 1278.99 feet to an iron pin, said point 4177 being the point of beginning; thence North 41 deg. 46 min. 52 4178 sec. East, 214.73 feet to an iron pin; thence South 69 deg. 29 4179 min. 15 sec. East, 345.11 feet to an iron pin; thence South 33 4180 deg. 52 min. 11 sec. West, 256.95 feet to an iron pin; thence

The above described Less and Except parcel lies in the Southeast Quarter of the Southwest Quarter of Section 15,
Township 19 North, Range 20 East, Elmore County, Alabama, and contains 1.87 acres, more or less. (Reference: Roll 222, Frame 1000)

4181

4182

4188

4189

4190

4191

of beginning.

North 61 deg. 40 min. 28 sec. West, 367.05 feet to the point

This conveyance is made subject to all restrictions, reservations, easements, and rights of way of record affecting the title to the above-described property.

11-02-03-3-001-007.000 - (R192/F3068) & (R146/F1764)

4192 The remaining 1/2 (50%) undivided interest in the 4193 following described real estate, situated in the County of 4194 Elmore and the State of Alabama, to-wit: Fifty-five acres of 4195 land, more or less, on the west side of the southwest quarter 4196 of Section 3, Township 19, Range 20, lying south of the 4197 Eclectic to Central public highway, and being a part of what is known as the Edmund Brown Place. Less a plot of land and 4198 4199 the 5 room dwelling house situated thereon and less & except 4200 18.25 acres said plot of land more definitely described as



- follows: As a point of beginning, commence at an iron stake on said paved Highway Right of Way, thence west 174 feet, thence south 124 feet, thence east 174 feet, thence north 24 feet, to
- 4204 the point of beginning.

4216

10 Acres of land in the SW 1/4 of the NW 1/4 and the NW 4206 1/4 of the SW 1/4, all in Sec. 3, T-19-N, R-20-E, Elmore
County, Alabama, described as follows:

4208 Begin at an iron pin which is 557.55 ft. south of Union 4209 Methodist Church cemetery: west extremity on fence line of possession: thence proceed south on fence line a distance of 4210 4211 722 ft., thence east a distance of 536.25 ft., thence North a distance of 771.57 ft., thence West a distance of 536.25 ft. 4212 4213 to the point of beginning. Said tract or plot lying in and 4214 being in the SW 1/4 of the NW 1/4 and the NW 1/4 of the SW 4215 1/4. all in Sec. 3, T-19-N, R-20-E, Elmore County, Alabama.

11-02-10-2-001-014.000 - (2008/51167)

4217 Commence at an iron pin at the center of Section 10, 4218 T19N, R20E, Elmore County, Alabama; thence S 0 deg. 56' 52" E, along 1/2 section line, 18.00 feet to an iron pin, said point 4219 4220 being the point of beginning; thence continue S 0 deg. 56' 52" 4221 E, along 1/2: section line 84.39 feet to an iron pin; thence 4222 S 87 deg. 20' 00" W, 160.55 feet to an iron pin; thence N 23 4223 deg. 05' 56" W, 116.94 feet to an iron pin on 1/2 section 4224 line; thence N 89 deg. 21' 40" E, along 1/2 section line, 4225 55.60 feet to an iron pin; thence N 30 deg. 16' 35" E, 188.55 4226 feet to a concrete monument on the south right of way of 4227 Alabama Highway No. 63 80' R.O.W.; thence southeasterly along 4228 said right of way and curve to the left, chord being S58 deg.



4229 35' 01'" E, 60.65 feet to an iron pin; thence continue along 4230 said right of way and curve, chord being S 61 deg. 31' 06" E, 4231 86.86 feet to an iron pin; thence S 34 deg. 51' 13" W, 129.33 4232 feet to the point of beginning. The above described property lies in the SE 1/4 of the NW 1/4, SW 1/4 of the NE 1/4, NW 1/44233 4234 of the SE 1/4, and the NE 1/4 of the SW 1/4, all in Section 4235 10, T19N, R20E, Elmore County, Alabama. All according to 4236 survey of Ronald Burke, Ala. Reg. No. 16670, dated May 25, 4237 1990, 11-02-10-1-001-010.000 - (R102/F1816) 4238 4239 Parcel No. 1 (1/2 acre) Reference R-172, page 30 4240 Commence at the southwest corner of the Northeast 4241 Quarter of Section 10, Township 19, Range 20, and run Bast 4242 along the south boundary line of said NE 1/2 a distance of 224 4243 feet to the south right of way line of Alabama Highway No. 63, 4244 run thence in a northwesterly direction along said south right 4245 of way line of Alabama Highway No. 63 a distance of 252 feet 4246 to the west boundary line of NE 1/4 of Sec. 10, Tp. 19, R. 20, 4247 run thence south along said west boundary line of said NE 1/4

4250 Parcel No. 2 (123 ft. by 58 ft by 189 ft. by 150 ft.)
4251 Reference R-172, page 303 (first paragraph)

of land containing one-half acre, more or less.

4248

4249

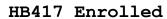
A parcel of land described as follows: Beginning at the southeast corner of the northwest quarter of Section 10,

Township 19, Range 20, thence run north 123 feet to the Eclectic-Alexander City Paved Highway 63, thence northwest along said Highway 58 feet, thence southwest 189 feet to a

a distance of 128 feet to the point of beginning. Said parcel



- 4257 point 150 feet west of the southeast corner of the northwest
- 4258 quarter of Section 10, Township 19, Range 20, thence east 150
- 4259 feet to point of beginning.
- 4260 Parcel No. 3 (18 ft. by 182 ft.) Reference R-172, page
- 4261 303 (first paragraph and R-165, page 381)
- 4262 Also, beginning at the northeast corner of the
- 4263 northeast quarter of the southwest quarter of Section 10,
- 4264 Township 19, Range 20, thence running east 182 feet, thence
- 4265 south 18, feet thence west 182 feet, thence north 18 feet to
- 4266 the point of beginning.
- Parcel No. 4 (9.11 acres less Neighbors parcel)
- 4268 Reference R-172, page 303 (2d paragraph and R-65, page 387)
- Beginning at the Northeast Corner of the Northeast
- 4270 quarter of the Southwest quarter Sec. 10, Township 19, Range
- 4271 20. Running South 210 yards; thence West 210. Yards; thence
- North 210 yards to 1/2 Section line; thence East 210 yards
- 4273 along Section line to point of beginning, less and except
- 4274 parcel sold to Neighbors.
- 4275 Section 2. In accordance with Section 11-42-6 of the
- 4276 Code of Alabama 1975, a map showing the proposed territory to
- 4277 be altered, rearranged, and extended from the City of Eclectic
- 4278 is on file and open to public inspection in the office of the
- 4279 Judge of Probate in Elmore County, Alabama.
- 4280 Section 3. This act shall become effective on October
- 4281 1, 2025.





4282 4283			
4284			
4285			
4286			
4287			
4288			
4289			
4290			
4291	-	Speaker of the House of Representatives	
4292			
4293			
4294			
4295			
4296	_	President and Presiding Officer of the Senate	
4297		, and the second	
4298			
4299		House of Representatives	
4300		<u>-</u>	
4301	I	hereby certify that the within Act originated in	n and
4302	was pass	sed by the House 19-Mar-25.	
4303			
4304		John Treadwell	
4305		Clerk	
4306			
4307			
4308			
4309			
4310			
4311	Senate	01-Apr-25	Passed
4312			
4313			